


commission for environmental impact assessment





_

Advisory review of the
environmental impact statement
Andhra Pradesh groundwater
bore well irrigation schemes (APWell)
and
recommendations for the Inception Report
of the APWell project, India

14 July 1995

011-133

CIP-DATA KONINKLIJKE BIBLIOTHEEK, DEN HAAG

Advisory review

Advisory review of the environmental impact statement Andhra Pradesh groundwater bore well irrigation schemes (APWell) and recommendations for the Inception Report of the APWell project, India / [Commissie voor de milieu-effectrapportage].

- Utrecht: Commissie voor de milieu-effectrapportage
ISBN 90-5237-896-7
Subject headings: environmental impact assessment; India / groundwater;

India / irrigation ; India.



commission for environmental impact assessment

Ministry of Development Cooperation Directorate General of International Cooperation Attn. Mr J.A. Koekkoek P.O. Box 20061 2500 EB 's-GRAVENHAGE

your reference WW/92/850 JRC 381-93; MER/94/009 DST/ML 93/1995

your letter 6 April 1995 our reference U020-95/Kh/eb/011-134

Review EIA APWell, India and recommendations for Inception report

direct phone number +31-30-347 604 Utrecht (the Netherlands), 14 July 1995

By letter dated 6 April 1995, the Minister of Development Cooperation has requested the Commission for Environmental Impact Assessment (EIA) to advise on a review of the Environmental Impact Statement and to formulate recommendations concerning the execution of the Andhra Pradesh Groundwater Bore Well Scheme (APWell).

Herewith, I submit the advice prepared by a working group of the Commission for EIA.

In the advice the Commission focused on the recommendations for two reasons. Firstly, the additional value of the recommendations, which can be included in the Inception report is larger than the review of the EIS for a project which has been already approved. Secondly, it became clear during the field visit in Andhra Pradesh that the EIS is not specific enough for the study area. Therefore, the review concentrates only on main points.

The main findings of the recommendations are:

• The Commission finds that the impacts of the provision of groundwater facilities (drilling of 5400 bore wells by APWell) are such, that water availability on the long term is not guaranteed for a large part of the project area. Therefore, the Commission advises to put more emphasis on recharge improving measures and the installation of water users organisations by means of adopting a watershed management approach.

This may result in a reconsideration of project priorities of APWell. If the watershed management approach is adopted by the project, it is not realistic to maintain the quantitative goal of drilling 5400 bore wells. This has consequences for the implementation

LIDRARY, ILLIERNATIONAL REFERENCE CENTRE FOR COMMUNITY WATER SUPPLY

of the project.

ACTO BANKTATION (10)

P.O. Box 93190, 2509 AD The Hague

Tot. (170) 8149 H and 101/142

BALCODE 13718

Mailing address P.O. Box 2345 NL 3500 GH Utrecht, the Netherlands

Secretariat: Arthur van Schendelstraat 800 Utrecht, the Netherlands tel.: 00-31-30 - 347 660 Telefax 00-31-30 - 304382 Reference : U020-95/Kh/eb/011-134

Page nr. ; 2

In addition, the Commission brings the following issues to your attention:

- The APWell project could act as an example of groundwater development by making use of the watershed management approach in the hard rock area of Andhra Pradesh.
- At the end of the field visit of the Commission to Andhra Pradesh a wrap up session was organised at the Ministry of Irrigation in Hyderabad where nearly all parties involved were present. During the discussion Mr Samarajit Ray, Principal Secretary of Irrigation of the Ministry of Irrigation stated: "AP feels comfortable with the findings, which are in line with the Government and state irrigation policy." This statement was confirmed by the other parties present. The findings as presented at the wrap up session are copied in the Main points of the advice under the heading Recommendations for the Inception report pp. 1-2.
- During the visit of the Commission to Anantapur district, it appeared that the experiences with watershed development are very encouraging. The Commission advises that the Netherlands support the approach by watershed development in the hard rock area of Andhra Pradesh.

Yours sincerely,

D. de Zeeuw chairman of the working group APWell, India

Secretariat: Arthur van Schendelstraat 800 Utrecht, the Netherlands

tel: 00-31-30 - 347 660 Telefax: 00-31-30 - 304382



Advisory review of the environmental impact statement Andhra Pradesh groundwater bore well irrigation schemes (APWell) and

recommendations for the Inception Report of the APWell project, India

Advice submitted to the Minister for Development Cooperation, by a working group of the Commission for Environmental Impact Assessment in the Netherlands.

the technical secretary

A.J. Kolhoff

the chairman

D. de Zeeuw

Utrecht (the Netherlands), 14 July 1995

,	•			

LIST OF ABBREVIATIONS

AFPRO Action for Food Programme

ANTWA Andhra Pradesh Training of Women in Agriculture

APRWSS Andhra Pradesh Rural Water Supply and Sanitation

APSEB Andhra Pradesh State Electricity Board

APSIDC Andhra Pradesh State Irrigation Development Corporation

APRSAC Andhra Pradesh Remote Sensing Application Centre

ASCI Administrative Staff College of India

CGWB Central Groundwater Board

DGIS Directorate General International Cooperation of the Netherlands

Ministry of Foreign Affairs

DPAP Drought Prone Areas Programme

EIA Environmental Impact Assessment

EIS Environmental Impact Statement

GIS Geographic Information System

GO Governmental Organisation

IPM Integrated Pest Management

IRDAS Institute for Resource Development and Social Management

ITC Institutional Training Centre (Enschede, the Netherlands)

MCB Mini Circuit Breaker

MIS Management Information System

NAP Netherlands Assisted Programme

NGO Non Governmental Organisation

O&M Operation and Maintenance

RS Remote Sensing

SPP Single Phase Preventer

TA/IDC Technical Assistance by Irrigation Development Cooperation

UNDP United Nations Development Programme

•		

TABLE OF CONTENTS

	I	age
Main	points of the advice	1
1.	Introduction	3
	1.1 The initiative: Realization of groundwater bore well irrigation schemes	_
	in Andhra Pradesh, India	3
	1.2 Motive for and objectives of this review advice1.3 Justification of the approach	4 5
	1.4 Limitations encountered	5
2.	Main points of the review of the EIS	6
	2.1 General conclusion	6
	2.2 Review of the EIS	6
3.	Recommendations for the Inception report	9
	3.1 Introduction	9
	3.2 Site selection3.3 Implementation at site level	9 10
	3.3.1 Physical environment	10
	3.3.2 Socioeconomic environment	11
	3.3.3 Institutional environment	12
	3.4 Monitoring and evaluation	14
Bibli	ography	
	Appendices	
1.	Letter of DGIS dated 6 April 1995, in which the Commission has been asked submit an advisory review	d to
2.	Project information	
3.	Working programme mission Andhra Pradesh groundwater bore well irrigation schemes, India	n
4.	Review framework of EIS Andhra Pradesh groundwater bore well irrigation schemes, India	
5.1	Observations in support of the recommendations	
5.2	Illustration of the spatial variation of hydrogeology and irrigation potential in APWell project districts	the
6.	Information on legislation of land ownership	
7.	Map of Andhra Pradesh	
8	Geological map of the study area	

,		
•		

MAIN POINTS OF THE ADVICE

The Commission for Environmental Impact Assessment considers the following points in her advice as crucial for the Andhra Pradesh Groundwater Bore Well Irrigation Scheme project. In the advice the Commission focused on the recommendations for the Inception report.

Review of the Environmental Impact Statement (EIS)

The Commission finds, with reference to the prepared framework (see appendix 4 to this advice), the EIS incomplete and the quality of the presented information insufficient. The following subjects are not described or addressed adequately: the autonomous development, the availability of groundwater, the socioeconomic- and institutional aspects. During the field visit it became clear that the two sites for which pilot studies are done are not representative for the study area.

Recommendations for the Inception report

The Commission is convinced that the impacts of the projected provision of groundwater facilities (drilling of 5400 bore wells by APWell) will be such that water availability in the long term is not guaranteed for a large part of the project area. As a consequence it is feared that the anticipated water scarcity will unequally affect the various social strata present in the area. Therefore, the Commission advises:

• to put more emphasis on recharge improving measures and installation of water users organisations by means of adopting a <u>watershed management</u> approach.

This approach is assumed to be well known. Therefore, components of this approach are only elaborated if they are related to the APWell project.

The following recommendations are not related to watershed management exclusively.

1. Site selection

Site selection for bore well clusters should concentrate on:

- micro-catchments in which no or little groundwater development has been done so far;
- micro-catchments with good potential for artificial recharge through watershed management; no adverse impact on land under forest may occur;
- presence of the target groups who have no possibilities to develop groundwater resources; scheduled castes, scheduled tribes and backward classes should be considered with priority in the given order;
- micro-catchments in which farmers and/or Governmental organisations (GOs)/Non Governmental Organisations (NGOs) started with watershed management.

2. Implementation of bore wells at site level

Physical environment

The availability of groundwater is a condition for further agricultural development. Sustained use of groundwater should be achieved by the preparation of a plan for integrated and comprehensive water development. Considerable regional variations in catchment water budgets should be taken into account.

Socioeconomic environment

To ensure a sustained use of and access to groundwater APWell should concentrate on:

- Participation of the people concerned.
- Application of the following measures: improving recharge and efficiency of water use, and sustainable agricultural practices.
- Gender issues during all stages of implementation, ensuring participation of women.
- Prudent consideration of the relation between access to groundwater and land ownership. (Women's ownership should be emphasized in case of government assigned lands.) Female headed households and farm households jointly owning the land should be considered with priority.

Institutional environment

To ensure a sustained use of, and access to groundwater APWell should concentrate on:

- Participatory planning by the beneficiary and non-beneficiary farmers.
- Development of watershed management committees and informal bore well users groups; these groups should be represented in the committees.
- Training of male and female farmers by extension in order to improve the effective use of groundwater and to avoid groundwater contamination.
- · Set up of a monitoring and evaluation system.
- The present "mining" of groundwater underlines the need of implementation legislation on groundwater utilization in Andhra Pradesh.

The watershed management approach should be elaborated for each district. The District Collector has a crucial role to play as he has the opportunity to stimulate and coordinate cooperation between the various departments involved, making an integrated approach successful.

1. Introduction

1.1 The initiative: Realization of groundwater bore well irrigation schemes in Andhra Pradesh, India

The government of India intends to construct 5400 groundwater bore well irrigation schemes covering a total net area of 16,200 hectares, in seven districts in Andhra Pradesh, India. The project is known as the APWell project (APWell). The government of the Netherlands has been requested to provide funding for this initiative. In July 1994 this request was approved by the Netherlands Minister for Development Cooperation.

Objectives of the project:

- The main objective is to increase agricultural production of small and marginal farmers in a number of districts in Andhra Pradesh through the provision of groundwater irrigation facilities.
- The long-term objective is to improve the living conditions of the small and
 marginal farmers in the project area. This will be achieved through sustainable (environmentally sound) interventions, in such a way that both men
 and women can obtain equal conditions and opportunities in agricultural
 and other activities.

Project area:

The project aims at those districts on hard rock in which groundwater can be used for irrigation. Seven districts in Andhra Pradesh have been selected according to a priority index issued by the State Finance and Planning Department. The following issues are considered in this index:

- non-irrigated cropped areas;
- · geographical area of drought prone sub-districts;
- tribal population and number of small and marginal farmers;
- operational convenience of Andhra Pradesh State Irrigation Development Corporation (APSIDC, the developer of the project).

The districts, all situated in the central and southwestern part of the State, are selected on the basis of the index (see appendix 7 for map of Andhra Pradesh):

- 1. Kurnool
- 2. Mahbubnagar
- 3. Anantapur
- 4. Prakasam
- 5. Nalgonda
- 6. Chittoor
- 7. Cuddapah

1.2 Motive for and objectives of this review advice

In a letter dated 6 April 1995 the Minister for Development Cooperation in the Netherlands has invited the independent Commission for Environmental Impact Assessment in the Netherlands to perform an advisory review of the Environmental Impact Assessment (EIA¹) and to formulate recommendations concerning the execution of APWell (appendix 1). Funding of the project was approved by the Minister in July 1994 and started the 1th of April 1995 with an inception phase, for a period of five months. The aim is to include the results of the review and recommendations in the inception report. The inception report will be available in September 1995.

Objectives of this advice are:

- review of the Environmental Impact Statement (EIS);
- recommendations concerning the execution of the project focusing on: criteria for site selection, sustainable use of groundwater and monitoring and evaluation.

This advice has been prepared by a working group of the Commission. The composition of this working group is presented in appendix 2. The group represents the Commission and will therefore be referred to as 'the Commission'. In the Commission the following disciplines are represented: geohydrology, civil engineering (irrigation), agriculture, agronomy, rural sociology (gender), institutional aspects, resource management and health.

The Commission visited India in the period 6-15 June 1995. The objective of the visit was to check the information as presented in the EIS and gathering of additional information to enable specific recommendations. The working programme is presented in appendix 3.

Herewith the Commission wishes to express gratitude for the excellent support and courtesy extended to the Commission by the Irrigation Development Cooperative in Hyderabad, the staff of the APWell project, all Indian parties contacted and by the Royal Netherlands Embassy in Delhi during her visit.

Environmental Impact Assessment. Andhra Pradesh Ground Water Bore Well Irrigation Schemes. APWell Project. prepared by. Administrative Staff College of India Hyderabad, April 1994.

1.3 Justification of the approach

The Terms of Reference (ToR)² which served as a basis for the preparation of the EIS do not cover adequately the subjects which need to be addressed in the EIS according to the request by the Minister for Development Cooperation. The following subjects are not described or addressed adequately: alternatives at site level, the autonomous development, and the socioeconomic and institutional aspects.

Therefore, the Commission prepared her own framework for the review of the EIS, which is presented in appendix 4. In the preparation of the review framework, use is made of the Terms of Reference. Furthermore, during the field visit it became clear that the two sites for which pilot studies are done are not representative for the study area.

In chapter 2 the main findings of the Commission are presented concerning the review of the EIS. Recommendations for the inception report are elaborated in chapter 3.

1.4 Limitations encountered

The Commission has not been involved in the scoping and formulation of the specific project guidelines that resulted in the ToR. As there was no formal agreement between the Commission and the Directorate General for International Cooperation of the Ministry for Foreign Affairs (DGIS) during the time the ToR were made. Despite this fact she appreciates the opportunity given by DGIS to prepare this advice.

Terms of Reference for the Environmental Impact Statement. Appendix 4. In: Project document Andhra Pradesh Ground Water Minor Irrigation Schemes. Andhra Pradesh State Irrigation Development Corporation & Directorate General for International Cooperation March 1992

[·] Checklist of environmental parameters for projects in irrigation. pp 15-16 In Environmental guidelines for selected agricultural and natural resources development projects. Asian Development Bank, 1991.

2. MAIN POINTS OF THE REVIEW OF THE EIS

2.1 General conclusion

As stated before the review of the EIS is limited to main points. The framework prepared by the Commission (see appendix 4), is used for the review.

The Commission appreciates the idea of executing well clusters instead of individual wells as worked out in the EIS. Despite the limited time available to prepare an EIS a lot of information was gathered. Furthermore, she appreciates the fact that an EIA was executed.

However, the Commission finds the EIS incomplete and the quality of the presented information insufficient. The following subjects are not described or addressed adequately: the autonomous development, the availability of groundwater and socioeconomic and institutional aspects. During the field visit it became clear that the two pilot studies are not representative for the study area as well.

2.2 Review of the EIS

Site selection for bore well clusters

- Criteria for the selection of sites for bore well clusters and individual bore
 wells are not clearly specified. Some criteria are mentioned, but not elaborated and scattered throughout the text. In addition, the procedures for site
 selection which are mentioned are general and incomplete.
- There could well be an inverse relationship between the relative 'backwardness' of the areas or subcatchments selected and the general availability of groundwater. (It is less risky to explore areas with known groundwater, as evidenced by existing good wells.) Therefore, the a priori site selection may require more analysis of existing data and validating data to become available during the project, than is mentioned.
- Before selecting a specific cluster site, information should be gathered on the local effects on groundwater as a result of the installation of the bore well cluster. Not only the annual balance of withdrawal and recharge should be reviewed, but also short term effects. The effects on domestic water supply should have been assessed.
- The EIS approach to select two districts and in these districts two pilot clusters more or less representative for the project which were described in detail, is acknowledged. This approach was chosen because not all prospective clusters can be described in such detail. In adopting this approach, however, it is necessary to indicate how the judgement of the environmental impact of the establishment of other clusters should be extrapolated in a practical way. This aspect is missing.

Selection of the two pilot clusters

- The EIS does not indicate well why Appaipally village in Mahbubnagar District and Khambampadu village in Prakasam District have been selected for the development of bore well clusters, and how the number of prospected bore wells was determined (Appaipally 200 and Khambampadu 20).
- There is no agreement between APSIDC and Andhra Pradesh Remote Sensing Application Centre (APRSAC) on the possibility to develop a cluster of 200 bore wells in Appaipally village. The EIS states that calculations indicate that possibly 40 bore wells may be installed without risks of overpumping the area. It remains unclear in the EIS whether, and if so, how many bore wells can be established in this pilot cluster.
- The above uncertainty concerns a basic question for the site selection of a cluster site. It would have enhanced the strength of the EIS if this issue had been elaborated in detail, including suggestions how to improve on groundwater assessment procedures and methods on behalf of future clusters for which no detailed EIS will be made.
- Based on two pilot EISs it is not possible to judge whether the proposed activities at these two sites will be sustainable (ecologically as well as socioeconomically).

Physical environment

- The basis for the availability of groundwater is the Mandal-wise assessment of groundwater potential by the AP State Groundwater Department. Criterion is the classification per Mandal into either 'white', 'grey' or 'black' areas. However, the classifications have to take into account the environmental factors influencing the recharge conditions, which differ widely according to the varied hydrotopes of the districts concerned. Continuous updating and refinement of the classification are required, whereby the results of ongoing monitoring and evaluation efforts should be used
- Assessment of ongoing groundwater extraction in the study area (private or public) is lacking.

Socioeconomic environment

- Although socioeconomic aspects are described in the EIS, this is not done
 consistently. A major omission is the lack of differentiation between socioeconomic groups and between men and women, although both are mentioned explicitly as target group in the data collection and analysis.
- A gender perspective is lacking. For example, gender/women's issues are addressed under food habits and impacts of pesticides, while it will be clear that the health of women will be affected (agricultural labourers are often women, traditional food habits). The time allocation for productive and reproductive tasks carried out by women will change due to changes in crops and food habits. The EIS does not indicate to which extent and how women will be included in documentation of indigenous traditional knowledge.
- Concerning procedures in groundwater development, the EIS does not clarify: criteria and conditions for application (page 64, 65); who will have access to and control over bore wells; which socioeconomic categories differentiated into men and women will benefit and will not benefit; which specific constraints will be met by the target group (different categories of small and

marginal male and female farmers) in order to ensure their access to and control over water/bore wells.

- Related to health, the following comments have to be made:
 - The text suggests that the malaria vector thrives in dense forest. According to the Malaria Research Centre in Delhi, the principal malaria vectors in the region appear to be <u>Anopheles stephensi</u> and <u>Anopheles culicifacies</u>. The first breeds in places such as wells, artificial containers, ponds et cetera. The second in e.g. borrowpits, irrigation channels and rice fields. In other words, contrary to what is suggested in the EIS, the principal malaria vectors in the region probably do not depend on dense forest, but rather on the type of habitats that are likely to be expanded as a result of the project activities.
 - The diseases filariasis and Japanese encephabilites are specifically mentioned in the ToR on basis of which the EIS is prepared but they are not considered in the EIS.
 - In Mahbubnagar district, only positive (favourable) health impacts are expected. § 12.4.1. (page 131) states: "Irrigated agriculture would also result in higher production and incomes, thereby nutritional levels will increase improving the health status". However, experience in Asia and Africa indicates that malnutrition may increase after introduction/expansion of irrigation when the irrigated cash crop reduces the resources available for food crops and vegetables cultivated for domestic consumption.
 - § 12.4.2 describes adverse impacts in the Prakasam district, due to (i) (ground)water quality, and (ii) high levels of inorganic fertilizers and pesticides used in cotton cultivation. The section advocates a strict vigil on water quality during the first three years of the project and gives an extensive list of precautions intended for operators handling pesticides. However, it does not indicate who will be responsible for monitoring and for conveying these precautions to the operators. Information on how the health risks will be taken into consideration is lacking.

Institutional environment

- The institutional aspects of the project are insufficiently described and elaborated in the EIS. A number of institutions and organizations are mentioned, but in the last chapter no indication is given which institution(s) should carry out the recommendations. Also matters of cooperation and coordination between the different implementing GOs and NGOs are not addressed.
- The information and guidance of water users groups is essential, and will be one of the major subjects of the project intervention. The subject of the organisation of water users and their participation in area selection, design and management is rather new in India and experiences are still limited. Moreover, the sheer number of prospected bore wells and thus the number of water users groups in the project will increase the complexity of this project element. The EIS acknowledges the important role which NGOs will play in the project in this respect, but discusses the subject only in general terms.

3. RECOMMENDATIONS FOR THE INCEPTION REPORT

Recommendations presented in this chapter refer to aspects which are not, or insufficiently elaborated in the APWell project documentation. These recommendations are made for two different steps in the execution of the project:

- selection of sites for the installation of bore well clusters for the study area
 (§ 3.2):
- implementation of bore wells if a site is selected at local (watershed) level (§ 3.3).

In appendix 5 (technical) remarks are made to underline and substantiate the recommendations as presented in chapter 3. These are primarily based on observations made during the visit of the Commission to Andhra Pradesh.

3.1 Introduction

In order to ensure the groundwater availability in the long term the Commission advises to adopt a watershed management approach. It is assumed that this approach is well known. Therefore, components of this approach will only be elaborated in this chapter if they are related to the proposed project. The following components are worked out:

- measures to improve recharge;
- installation of water users organisations.

The well yield can become sustainable at a higher level by adequate application of these components. Other recommendations elaborated are not related to watershed management exclusively.

3.2 Site selection

Main criteria

Obviously, the availability of sufficient groundwater is a precondition for any groundwater development. Master plans for integrated and comprehensive water development should be prepared for each district. Further, the site selection of the well clusters should concentrate on:

- micro-catchments in which no or little groundwater development has been done so far;
- micro-catchments with good potential for artificial recharge through watershed management in micro-catchments, to be executed by the community (no adverse impact on land under forest may occur);
- target groups who have no possibilities to develop groundwater resources; scheduled castes, scheduled tribes and backward classes should be considered with priority;
- micro-catchments in which farmers and/or GOs/NGOs started with watershed management.

There is no competition between areas with natural value (biological diversity) and potential areas for installation of bore wells because these areas hardly interfere. If they do interfere land under forest should be excluded from site selection.

Considering the target group, women's land ownership is a selection criterion. Furthermore, female headed households that have man and women's joint ownership should have priority. Other elements for consideration are: topography; soil conditions; electricity supply; accessibility of the area; opportunities for trickle irrigation and possible other available sources of irrigation supply, notably public canal systems and tanks.

Clustering of bore wells

The advantages of the projects approach of clustering bore wells dominates and should be followed. However, flexibility should be practised and in contravention of the rule:

 promising opportunities for single bore wells should be honoured where possible.

One or two clusters of bore wells should be established in Nalgonda district, after the groundwater management plan will have been prepared. This will serve as a pilot activity which indicates how bore well selection can be based on a larger scale groundwater management plan.

Field visit/groundwater development reports

To include the environmental aspects of the installation of a cluster of bore wells thoroughly the Commission advises to prepare a field visit/groundwater development report. Such a report should be prepared for each site selected and should be based on a comprehensive field visit and a short desk study, particularly on the availability of groundwater. The guidelines as presented in appendix 4 could be used as a checklist. This report should be used as an input at the start of the process of participatory planning with the farmers.

3.3 Implementation at site level

3 3.1 Physical environment

Groundwater availability

In view of the main findings of the Commission, a strong and concerted effort should be made to plan for and implement sustained use of the groundwater resources by the APWell project. This may be achieved by:

- Preparation of master plans for integrated and comprehensive water development in the districts. A functional hydrogeological differentiation of the districts concerned should be prepared, which also plays a central role in the monitoring, see § 3.4 for data collection.
- Close coordination with the current programmes of watershed management in order to bring about sustained use of groundwater, i.e. withdrawal should not exceed recharge; stimulation of recharge facilities.
- Raising the awareness of the farming community and the authorities aiming at the prevention of adverse events taking place (depletion of groundwater).
- Stimulate and support the efforts made for introduction of new legislation, because existing legislation is lacking.

The target size of 3 hectares irrigated land per well is only a crude average; negative or positive deviations from this average should be anticipated and accepted. The Commission is of the opinion that the target size of 3 hectares should be assumed as a maximum which may be achieved if recharge and water efficiency improving measures are executed.

The fluoride content of all production wells should be tested, because fluoride hazard may be present in nearly all hydrogeologic regions, with the exception of the areas where quartzites dominate.

3.3.2 Socioeconomic environment

Participation and farmers' (women) needs

A systematic effort must be made to design a gender-specific strategy which actually addresses gender issues at various stages of the scheme implementation and ensures effective participation of small and marginal farmers (including women). To ensure womens' participation and needs in the planning process, a list of remarks is made, see appendix 5, § 2.2.1 and 2.2.2).

Land ownership

Since women's ownership is a selection criterion, as defined in the project document, assistance has to be given by the local NGO in transferring the ownership of government assigned land to women. Access to irrigation is related to ownership of land. The policy of the government of Andhra Pradesh is to give government assigned land to women (see § 2.2.3 and appendix 6). However, in practice mainly men receive ownership.

Irrigation efficiency

The following practices will increase the efficiency of water use:

- Lining of distribution channels or the application of subsurface pvc pipelines with an outlet for each farmer would reduce water losses, which are relatively high due to the very small flows concerned. Both channel lining and subsurface pvc pipes have their distinct advantages and disadvantages. It is proposed to explain pros and cons to the concerned farmers and leave the choice to them.
- A higher priority should be attributed to land levelling and bunding of fields. Land levelling and bunding within the bore well commands would increase the effectiveness of irrigation and the contribution of rainfall to crop water requirements considerably, and is recommended where not yet carried out.
- Improvement of land levelling should be an integral element of scheme development. Since land levelling involves relatively high costs, considering the income position of small and marginal farmers, a contribution of the project to land levelling is expected to increase interest among farmers.
- The project could identify bore well locations on the additional criterion that trickle irrigation will also be applied.

Sustainable agriculture

Sustainable (irrigated) agricultural practices should be applied to guarantee the productivity of the land, the health situation of the farmers, and to avoid soil erosion and pollution of soil and groundwater in the long term. On request of the APWell project staff examples of these practices are presented in appendix 5, § 2.2.6.

3.3.3 Institutional environment

Recharge improving measures.

To improve the recharge of the groundwater directly, all kinds of physical works can be prepared. These works have to be situated where the effect of infiltration is maximal. These sites are often located on hillsides or in riverbeds and are not owned by the farmers who are benefitting from these recharge measures through higher water yields. To enable the preparation of recharge measures commitment of the owners of these sites (often non-beneficiaries) is necessary. Therefore, the different owners of land and users of water should prepare a plan at the watershed level to ensure the involvement of all farmers and owners concerned. A Watershed Committee should be installed to deal with such a plan.

Furthermore, measures could be implemented contributing to recharge improvement indirectly, like reforestation and management of common lands.

Water users groups

To ensure sustained groundwater availability and the effective participation of farmers, water users groups should be installed. These organisations become responsible for control of groundwater use and distribution. The following organisations with different aims can be distinguished:

- At the individual bore well level, Informal Bore well Users Groups should be installed. The membership of these groups should consist of men and women farmers using water from one bore well. These groups should not be registered officially and be represented in the watershed association and committee.
- At the Watershed level, a Watershed Association and a Village Watershed
 Development Committee should be installed. In this organisation beneficiary (groundwater users) and non-beneficiary households should be represented and special attention should be given to the representation of women from small and marginal farm households and the landless labourers.

To enable female farmers to voice their concerns and allow them an active role in decision making processes and to participate in non-stereotype roles, their participation should be ensured in the overall analysis, planning and decision making regarding the development of the watershed and the bore wells. Their training should be organized by the NGOs.

Electricity

- Before taking up the development of a cluster of bore wells, commitment of Andhra Pradesh State Electricity Board (APSEB) should be assured on the time span within which electricity connection to the grid is guaranteed, the available capacity of the grid and on the minimum, maximum and average daily hours of electricity supply.
- It is imperative for the successful operation and maintenance (O&M) of the bore well by farmers, that the quality of the electrical equipment and its installation is optimal. Special care should be given by the project to this point.

Training and extension

- As the bore wells will be privatised and will be completely managed by the
 farmers after one year, training must be given to the bore well water users
 groups to be self-supporting in handling conflicts arising from sharing water, collecting water tariffs, keeping accounts and in O&M. The local NGOs
 could play a role in organizing bore well water users groups as they work
 closely with the farmers and know their target group well. The technical
 training for O&M shall be organized by APSIDC for male and female farmers
- Training in sustainable agricultural practices for the farmers and field staff
 of governmental organisations (GOs) and NGOs is necessary. Train assistance could be asked from the Dutch assisted project Agriculture, Man and
 Ecology at Bangalore.
- NGOs should provide information on loan and credit facilities that could be
 practically accessible to farmers. Farm women should be organized and
 trained to make productive use of their increased income. They should be
 organized to form self-help groups by developing, saving and thrift habits.
- Women's participation in irrigation projects does not come by itself, it has
 to be facilitated. NGOs involved in farmers organizations need to develop a
 special strategy to reach women

Institutional linkages

The District Collectors coordinate various governmental programmes and they could play an important role to link the project with specific watershed management programmes, like: the Drought Prone Areas Programme (DPAP) of the government of Andhra Pradesh, the United Nations Development Programme (UNDP) and other government schemes like Integrated Rural Development Programme (IRDP), Development of Women and Children in Rural Areas, Andhra Pradesh Training of Women in Agriculture (APTWA) and Mahila Samatha.

Institutional capacities and roles expected of implementing organizations

- A sound institutional framework with clear responsibilities needs to be worked out for smooth collaboration between APSIDC, the NGOs and the Netherlands Assisted Programme (NAP).
- NAP should make a careful assessment of NGOs existing training capacities and of needs for strengthening such capacities.
- NGOs should recruit female field staff for training in the context of this programme.

It is therefore recommended that the project should start with participation
in general and women's participation in particular in a smaller number of
bore wells on a pilot basis. The tangible results can be expected for these
bore wells and these results should serve as positive examples for other
sites.

3.4 Monitoring and evaluation

Monitoring and evaluation should be executed to control if the project objectives as mentioned in § 1.1 will be realized. Two steps should be distinguished:

- the site selection;
- the implementation of a cluster of bore wells at a selected site.

Information of sufficient quality and depth to assess the hydrogeological situation is not available. This will hamper the planning of the sustained use of the groundwater resource by the project. The interrelated components which should receive attention are:

- Hydrogeological differentiation by a mapping and description of 'hydrotopes'.
- Establishment of a monitoring system, in close coordination with an independent organization, such as the regional Office of the Central Groundwater Board (CGWB).
- Analysis of the data for proper recharge estimation (effects of watershed management), coupled to socioeconomic data/indicators pertaining to the target group participating in the well cluster programme.

These efforts are indispensable for the development of the Master Plan for the utilization of the water resources in the districts.

The expertise for the planning and monitoring function is largely available in India, but requires linkages of the Institutions involved and a training programme geared towards the above mentioned fields of attention. The technical assistance unit of IDC could have a coordinating role, but the status of the cooperation should be institutionalized by authorities such as the (Principal) Secretary Irrigation of the AP Ministry of Irrigation.

Overview

More attention should be paid to the hydrogeologic differentiation of the districts because of the large variations of associations of lithology, geomorphology, soils and land cover (i.e. hydrotopes). The necessary technical expertise is available in India, but could be supplemented by the technical assistance and the training programme. This overview should consist of a 'hydrotope map' at 1:250.000 scale, which serves as the basis for the planning and monitoring.

Monitoring function

An independent organization, such as the CGWB, through its Regional Office in Hydrabad, should provide the leadership in the groundwater monitoring. (A new monitoring programme with World Bank assistance will start soon; about 200 wells in Andhra Pradesh will be equipped with automatic gauges). The APWell project may initiate and stimulate the incorporation of socioeconomic

data and performance indicators in the monitoring programme, not only technically (data base) but also in the domain of institutional linkages.

Monitoring setup

There are three interrelated components (A, B and C);

A. Technical

- The comprehensive data base (hydrogeologic and socioeconomic data using e.g. relational data base management system).
- · Geographic Information System (GIS) and Remote Sensing (RS).
- · Spreadsheet operations and graphics.
- B. Establishment of procedures to transform data into information required for the monitoring.
- C. Feedback mechanisms; adjustments to the planning and field actions.

Geophysics

The additional value of application of geophysics is limited, with respect to the experience of the hydrogeologists in the ADSIDC/APWell project on the one hand and the costs on the other hand. Therefore, geophysics should be applied only on:

- Areas, where because of the criteria for site selection for the wellclusters, the success percentage of good wells will fall below mentioned targets, while the well cluster concept should be maintained (many wells in a cluster may have low yields).
- Location of high yielding wells, because these have generally larger recharge areas, hence the effects of watershed management will be increased.
- Locations where the concept of several farming families working together may be difficult in view of expected low yields per well.

Socioeconomic data

A base line study to identify priority targets groups and relevant village level institutions should be undertaken by the NGO field staff, using the Rapid Rural Appraisal techniques. Baseline information should include village socioeconomic profiles, cropping patterns, gender division of labour, household economy, access to institutions and priority needs of men and women.

A positive impact of irrigated agricultural practice is increased income. However, increased income does not automatically lead to increases in well being of all family members. It is recommended to develop a number of qualitative indicators to measure the improvements in living conditions, including the health situation (see appendix 5, § 3.5).

-			
	•		

BIBLIOGRAPHY

Project information on APWell

Administrative Staff College of India – 1992: Environmental impact assessment 'APMIS' & 'APLift' irrigation schemes. Hyderabad.

Administrative Staff College of India – 1994: Environmental impact assessment Andhra Pradesh ground water borewell irrigation schemes (APWell) annexures.

Administrative Staff College of India – 1994: Environmental impact assessment Andhra Pradesh ground water borewell irrigation schemes (APWell) main report.

Asian Development Bank – 1991: Environmental guidelines for selected agricultural and natural resources development project. Checklist of environmental para meters for projects in irrigation, pp. 15-16.

Delft hydraulics - 1994: Assistance to environmental impact assessments in APWell and APLift.

Directorate-General for International Cooperation & Andhra Pradesh State Irrigation Development Corporation Ltd. – 1993: Andhra Pradesh ground water bore well irrigation schemes AP-Well project. Project document (draft).

Directorate-General for International Cooperation & Andhra Pradesh State Irrigation Development Corporation Ltd. – 1992: Andhra Pradesh ground water minor well irrigation schemes (APMIS). Project document.

Euroconsult - 1994, a: APWell project, India. Technical proposal.

Euroconsult - 1994, b: APWell project, India. Technical proposal, Addendum (2p.).

Other information

Asian Development Bank, Office of the environment – 1992: Guidelines for the health impact assessment of development projects.

Becht R. – 1995: Resistivity method applied to recharge studies (write to the author: ITC, P.O. Box 6, 7500 AA Enschede, The Netherlands).

Central Ground Water Board, New Delhi, year of publication is unknown: memorandum Assisting the states for ground water recharge.

ETC Foundation – 1993: Gender impact study in the Andhra Pradesh surface water lift irrigation schemes & borewell irrigation schemes. A pilot study in India.

ETC Foundation – 1993: Gender impact study in the Andhra Pradesh surface water lift irrigation schemes & borewell irrigation schemes. Report on the methodology.

ICCO/DGIS – 1993: Matching poverty alleviation with sustainable land use – programme evaluation India.

Integrated Drought Relief and Resource Development Agency Anantapur: Integrated micro watershed development, Anantapur District. Draft annual action plan 1995 – 1996. Time sequence impact analysis Vanju Vanka watershed.

Joseph A.D. – 1992: Evaluation and integration of data for groundwater exploration in hard rocks (Msc thesis ITC).

Meijerink A.M.J., D.P. Rao and J. Rupke – 1984: Stratigraphic and structural development of the Precambrium Cuddapah Basin, S.E. India. Precambrium Research 26, 57 – 104, Elsevier sci. publ.

Ministry of Rural Development, Government of India – 1994: Guidelines for watershed development.

Oome J.M.V. e.a. – 1994: Health and irrigation. Incorporation of disease-control measures in irrigation, a multi-faceted task in design, construction, operation.

Royal Tropical Institute, V. Gianotten, V. Groverman, E. v. Walsum and L. Zuidberg, – 1994: Assessing the gender impact of development projects. Case studies from Bolivia, Burkina Fasso and India.

SAWA – 1993: Gender and Irrigation. A manual for the planning and assessment of small scale irrigation projects.

APPENDICES

Advisory review of the
environmental impact statement
Andhra Pradesh groundwater
bore well irrigation schemes (APWell)
and
recommendations for the Inception Report
of the APWell project, India

(appendices 1 to 8)

•		

APPENDIX 1

Letter of DGIS dated 6 April 1995, in which the Commission has been asked to submit an advisory review

	Ministry	of	Fo	reign	Affair	s
--	----------	----	----	-------	--------	---

The Hagne

Vi, _ i c ·	le en e r
-INGEKOMEN - 7 APR 19	95
: = - 031-95	
1951 - Bl1- I A	
Lopie our Kh SC	

Commissie voor de mulieu-effectrapportage tav de heer drs JJ Scholten Postbus 2345 3500 GH Utrecht Nederland

Directorate-General International Cooperation Date · 6 April 1995

Re Review EIA APWELL/India WW/92/850 JRC 381-93, MER/94/009

Ref DST/ML 93/1995

During 1993/94 an Environmental Impact Statement (EIS) has been prepared for the Andhra Pradesh Ground Water Bore Well Irrigation Schemes project (APWELL) in India In July 1994 the project was approved by the Minister for Development Cooperation At that time it was decided to ask the Commission for Environmental Impact Assessment to review the Environmental Impact Statement (EIS) in detail during the inception phase with the aim to include the results of the review and recommendations in the reception report. The project will start the 1st of April 1995 with an inception phase, for a period of five months. In this phase a management information system (MIS) a o will be set up and a workplan for the next two years will be elaborated. The inception report will be available in September 1995.

Therefore I would like to ask the Commission to set up a working group to draw up an advisory report on the review of the EIS, based on

- the EIS and the background documents sent to you (see annex 1),
- the preliminary discussion on 30 March 1995 between E van Lent (DAL/ZZ), L Verbeek (DST/ML), D. de Zeeuw en A. Kolhoff (Commission for EIA)

For the review framework use can be made of

- * the Terms of Reference of the EIS in Annex 4 of the APMIS projectdocument,
- the checklist of the Asian development Bank regarding irrigation projects;
- the checklist for irrigation project prepared by the Government of India,

* the sustainability concept as defined in the Netherlands policy document "World of Difference"

Furthermore, I invite recommendations of the Commission concerning

- the execution of the project focusing on criteria for site selection,
 - irrigation design alternatives with a view to the conservation of ground water resources and the potential problem of salinity, institutional aspects of water management, including water users participation,
 - health aspects; social (gender) aspects as far as relevant to the environmental aspects of sustainable development, monitoring and evaluation
- 2 the strenghtening of the Indian EIA potential in the field of capacity building in futurem with reference to your experiences in reviewing the APWELL-EIS

With regard to the gender aspects I refer to the gender impact study executed for APWELL in 1993

In view of the wide scope of the impacts it is recommended to include the following main disciplines in the working group (geo)hydrology, irrigation (agriculture), rural sociology (gender), institutional aspects/(water)management and health. In coordination with the Royal Netherlands Embassy in New delhi the Commission will have to visit the location. In accordance with the normal procedure, you are requested to ensure consultation and participation of the various Indian interest groups as much as possible

With reference to the EIA agreement between DGIS and the Commission, I would appreciate receiving information concerning membership of the working group and the budget for the aforementioned advisory report

THE MINISTER FOR DEVELOPMENT COOPERATION For the Minister

Head Environment Programme

K A Koekkoek

Annex 1

Documentation APWELL

- DGIS & APSIDC; Andhra Pradesh Ground water minor well irrigation schemes (APMIS) Project document, March 1992
- ASCI, Environmental Impact Assessment APMIS & APLIFT, project proposal, October 1992.
- DGIS & APSIDC, APWELL, projectdocument, January 1993 ASCI, EIS, APWELL, main report and annexures, April 1994.
- Delft Hydraulics, Assistance to Environmental Impact Assessment in APWELL and APLIFT, June 1994

 Euroconsult, APWELL project, India, Technical proposal, November 1994

 Euroconsult Annex 7, Environmental Issues APWELL project, of revised
- financial proposal, January 1995

APPENDIX 2

Project information

Proposed Activity: The government of India intends to construct 5400 groundwater bore well irrigation schemes covering a total net area of 16,200 ha in seven districts in Andhra Pradesh, India. The government of the Netherlands has been requested to provide funding for this initiative. Main objective of the project is to increase agricultural production of small and marginal farmers in the project area through the provision of groundwater facilities. The long term objective is to improve the living conditions of the small and marginal farmers in the project area. This will be achieved through sustainable interventions, in such a way that both men and women can obtain equal conditions and opportunities in agricultural and other activities.

Project numbers: WW/92/850; JRC 381-93; MER/94/009; Cie m.e.r. 011

Progress: An EIA was executed in 1994. The project was approved by the Minister in July 1994 and started the 1th of April 1995 with an inception phase, for a period of five months. In a letter dated 6 April 1995 the Minister for Development Cooperation in the Netherlands has invited the Commission for EIA in the Netherlands to review the EIS and formulate recommendations with the aim to include these in the inception report. A review advice has been submitted to the Netherlands Minister for Development Cooperation on 14 July 1995. The inception report will be available in September 1994.

Composition of the working group of the Commission for EIA:

Mrs Prabha Mahale Mr K.K. Bhattarchayya Mr R. Kuiper Mr A. Meijerink Mr D. de Zeeuw (chairman)

Mrs V. Groverman and Mr W.B. Snellen have participated as resource persons.

Technical secretary: Mr A.J. Kolhoff.

APPENDIX 3

Working programme mission Andhra Pradesh groundwater bore well irrigation schemes, India

Tuesday 6 June	22.20 hrs.	Arrival Dutch members of the Mission (Mr D. de Zeeuw, Mr A. Meijerink and Mr A. Kolhoff) with KLM in Delhi.
Wednesday 7 June	09.00 hrs.	Briefing at the Royal Netherlands Embassy with Mr P.J. Kuperus, Head of the Development Cooperation Section and Ms Mona Sharan, Programme Assistant, Land and Water.
	11.00 hrs.	Meeting with Mrs N. Bhat of the Ministry of Environment and Forests.
	13.30 hrs.	Meeting with Mr Rajendra Mishra, Deputy Secretary, Ministry of Water Resources.
	16.40 hrs.	Departure to Hyderabad.
	18.40 hrs.	Arrival in Hyderabad.
Thursday 8 June	09.00 hrs.	Meeting with Mr Satish formerly working with Administrative Staff College of India (ASCI).
	11.00 hrs.	Meeting with Mr Murali Khrisna, Managing Director and Vice-chairman of IDC.
	11.10 hrs.	Arrival of fourth Dutch member of Mission, Mr R. Kuiper with British Airways in Delhi.
	12.00 hrs.	Meeting with Mr Babu Rao, Director of Groundwater Department in AP.
	12.40 hrs.	Meeting with Mr Bhattacharya, Secretary of Irrigation, Department of Irrigation & Command Area Develop- ment.
	13.00 hrs.	Meeting with members APWell project team: Mr C. Isles; Mr Capt. M.S. Dillon IN; Mrs V.R. Pineda; Mrs J.Jairath and Mr C.S. Rao.
	14.15 hrs.	Meeting with Mr T.L. Shenkar, Director of ASCI.
	15.30 hrs.	Meeting with Mr R.S. Rao, Director of APRSAC.
	16.40 hrs.	Departure Mr R. Kuiper from Delhi to Hyderabad.
	18.40 hrs.	Arrival Mr R. Kuiper in Hyderabad.

Friday 9 - Monday 12 June

FIELD VISIT

Persons who joined the working group during the field visit:

- Mr Chalamaiah (working with APSIDC)
- Mr C.S. Rao (working with IRDAS)
- Mr Capt. M.S. Dhillon IN (APWell project)
- Mr B. van Lavieren (APWell project/Euronconsult)

Friday 9 June

07.30 hrs.

Pick up at Gateway Hotel. Visit bore wells in Mahbubnagar district:

- Farooqnagar bore well in Mr P. Pentaiah's field
- · Raikar 64 bore well in Mr Y. Ramaiah's field
- Bore well in Mr Jangaih's farm
- · Bore well in Mr V. Chenniah's farm
- · Bore well in Mr V. Thimaiah's farm

Night halt at Nandyal.

Saturday 10 June

Visit bore wells in Kurnool district together with Mr K.

- Raju, District Collector of Kurnool:
 Bore well in Peddatekua village
- Bore well in Tammarajupalli village
- · Bore well in Sugalimetta village
- Bore well in Yagantipalli village

18.00 hrs.

Meeting with Mr Malla Reddy, Director of Accion

Fraterna. Night halt at Anantapur.

Sunday 11 June

Visit bore wells and watersheds in Anantapur district with Mr Malla Reddy and Mr R. Sundar Vadan, Project Director Integrated Drought Relief and Resource Development Agency:

- iopilient Agency.
- Atmakur Kudera watershed
- Vanju Banka Watershed
- Bore well at Muktapuram village
- · Gudduru/Vishaka watershed

07.30 hrs.

Meeting with Mr Manmohan Singh, District Collector of

Anantapur.

17.00 hrs.

Meeting with Mr R. Sundar Vadan. Night halt in Anan-

tapur.

Monday 12 June

Return journey to Hyderabad.

Tuesday 13 June		Writing of the advice.
	09.30 hrs.	Mr Uday Shankar, Director of AFPRO.
	11. 00 hrs.	Meeting with Chair of APSIDC, Mr Murali Khrisna,
		Managing Director and Vice-chairman of IDC; Mr Cha-
		lamaiah, Chief engineer and Mr N.S. Jagannadha Rao,
		Executive engineer.
	12.00 hrs.	Meeting with Mr P.J. Shastri Retd. Director General
		Water and Land Management and Training Institute
		(Walamtari).
	18.00 hrs.	Meeting with Mr Shashi Kumar, Director of Thinksoft.
Wednesday 14 June		Writing of the advice.
	11.00 hrs.	Wrap-up session in the office of APSIDC.
		In consultation with Mr Samarajit Ray, Principle Secre-
		tary of irrigation; Mr Bhattacharya, Secretary of irriga-
		tion, Mr Sathyanarayana, Joint Secretary of irrigation;
		Mr Babu Rao, Director of Groundwater Department
		and the APWell project team.
	15.00 hrs	Meeting with Mr J. Hari Prasad, Mahila Samatha
		Society (Indo-Dutch programme for Women's empower-
		ment through education).
	19.30 hrs.	Departure Mission from Hyderabad to Delhi.
	21.30 hrs.	Arrival at Delhi.
Thursday 15 June	09.00 hrs.	Debriefing at the Dutch embassy with Mr P.J. Kuperus
-		and Ms Mona Sharan.
	10.00 hrs.	Meeting with Mr Jeurissen, Ambassador.
	10.30 hrs.	Meeting with Mrs N. Bhat at the Ministry of Environ-
		ment and Forests.
Friday 16 June	00.30 hrs.	Departure Mr R. Kuiper from Delhi to Amsterdam with
111-4, 1004110	13.00 Ins.	British Airways via London.
	00.50 hrs.	Departure rest of Dutch Mission from Delhi to Amster-
	00.00 IMS.	dam with KLM.
		dam Midi Immili

APPENDIX 4

Review framework for the EIS Andhra Pradesh groundwater bore well irrigation schemes, India

Guidelines prepared by the Commission for EIA which are used to review the EIS as described in chapter 2.

Str	ıcture	of this appendix	page
1.	Intro	duction	i
2.	Proj	ect setting	1
3.	App	roach of the study and site selection	i
	3.1	Approach of the study	j
	3.2	Site selection for bore well clusters	iii
4.	Deve	elopment of alternatives and mitigating measures	v
	4.1	Development of alternatives (physical planning of a cluster of bore wells)	v
	4.2	Mitigating measures	vi
5.	Desc	cription of the environment, autonomous development and impacts	vii
	5.1	Physical environment	vi
	5.2	Socioeconomic environment	viii
	5.3	Institutional environment	vlii
6.	Com	parison of the impacts of the intended activity and its alternatives	ix
7.	Rem	aining gaps in knowledge and, monitoring and evaluation	ix
8.	Rep	resentativeness of the pilot EIA studies	x

1. Introduction

Problem analysis and project objectives

The EIS should contain:

- an analysis of the constraints for increasing agricultural production and improving the living conditions of the small and marginal farmers;
- the rationale of the project relative to the analysis of constraints;
- a definition of the objectives of the proposed activities to enable the identification and formulation of alternatives and to furnish criteria for monitoring and evaluation.

2. Project setting

Policies and legislation

The EIS should describe National and State policies, laws, rules and regulations concerning the proposed project, i.e. in the field of water resources and (irrigated) agriculture.

Institutional setting

The EIS should:

- describe the institutional framework (organizations and institutions which are dealing with water resources and agriculture, in the governmental, non governmental and private sector) at the state and districts level and at mandal level as far as relevant, including competent authorities directly involved in the execution of the project and the control of the executed works; the interrelations between the different institutes should be indicated;
- indicate whether institutes and organizations involved in the project have capacities (in staff quantity and quality) and policies to deal adequately with environmental issues.

3. Approach of the study and site selection

3.1 Approach of the study

Considering that the current framework of EIS review is drafted after the Project Document and the EIS itself was prepared, the execution of the EIS should at least fulfill the following three steps:

- 1. Decision on delineation of the project area
 - A selection of the districts in which the project is to be carried out. This is a policy decision based on the projects objective to concentrate on small and marginal farmers. Criteria are the socioeconomic conditions of the districts, the availability of groundwater and the existing irrigation facilities. A practical criterium may be the desire to choose adjoining districts. Per district a rough estimation of the number of wells to be established should be made.
- 2. Potential locations for bore well clusters
 - The project area is mapped based on small scale topographic maps of the Survey of India and divided into homogeneous regions in respect to geohydrology and groundwater, topography, ecology, socioeconomic conditions, agricultural conditions, available irrigation facilities and soil conservation. Based on these maps potential areas for the establishment of clusters are identified.

- In two potential areas a cluster should be selected. Criteria for selection are described in § 3.2. A detailed pilot EIS should be carried out for two clusters which are considered to be typical for the project area.
- A summary of all other promising potential areas should be presented in the EIS.
- In three other potential areas a cluster should be identified for which a rapid EIA will be prepared. A detailed methodology for a rapid EIA is to be developed in the framework of this study.

3. Site specific EIS

Two detailed pilot EIAs should be elaborated. For each of the two selected cluster sites, control sites should be found in the same potential area. Each of the two pilot cluster-EIS sites are subject of detailed study, first the potential site where the bore wells will be installed and secondly the control site in which bore wells have been installed already several years ago. The control site will act as a reference to measure whether the (expected) project impacts are a result of bore well installation or from other developments (as well). The physical and socioeconomical conditions of prospected cluster site and control sites should be comparable.

The guidelines presented in chapters 4, 5, 6, 7 and 8 should be used for the preparation of the pilot EIAs.

The Commission recommends this approach since it holds the opinion that it is not possible and not useful to make a complete inventory of potential cluster sites for the entire project area within the scope of this study.

Considering the fact that the APWells project was already approved and the project is proceeding, the above three-step approach seems practical. Step 1 has already been taken. Step 2 has not been made, but is needed to arrive at a systematic way of identification of the most promising areas for bore well installation. Step 3 has partly been taken, since two detailed pilot EIAs have been prepared, but the question how to deal with the environmental impacts on other cluster areas still remains open.

A next step is the identification of individual bore well sites. However, actual bore well site selection is not within the framework of this study, also not on pilot basis. Concerning bore well site selection only the procedures and criteria for site selection are to be covered

The procedure to be followed by farmers who are interested in the installation of a bore well(s) should be elaborated.

Sustainability1

To realize the long term objective of the project, which is mentioned in § 1.1, it is necessary to make clear in the EIS what is meant with sustainable and environmentally sound interventions and which will be the consequences for the project implementation. Therefore conditions for the selection of potential sites and conditions for the implementation of irrigation schemes (e.g. number of bore wells, location and design of schemes et cetera) should be defined for each cluster of bore wells, because the physical-, socioeconomic- and institutional conditions may differ per site.

3.2 Site selection for bore well clusters

The EIS should:

- Motivate the selection of the seven districts in AP where the project will operate and the distribution of the 5400 bore wells over these seven districts. Motivation may be in part socioeconomic and technical, but will be strongly guided by policy considerations, i.e. poverty alleviation. If so, this policy has to be explained.
- Motivate the concept of clustering bore wells.
- Provide the criteria to be applied for cluster selection. The items mentioned below are to be addressed and other items may be added where needed. The criteria and their numerical values are to be drawn up for each district separately.

Cluster selection criteria

The following items should be addressed when drafting selection criteria for clusters. Criteria should be given and their importance ranked. Criteria mentioned are provisional: during the course of the project criteria and values of criteria may have to be adapted when experience is gained.

Size command area

- minimum command area which should be available;
- contiguousness of bore well commands.

Physical conditions

1

groundwater availability (to check if the minimum number of bore wells can be installed); current exploitation according to the classification of the Department of Groundwater per Mandal ("white, grey or black"), minimum discharge per tube well allowed, availability of the minimum allowable discharge within an acceptable drilling depth (30-80 meters), long-term equilibrium between withdrawal and recharge, local effects on the groundwater level;

To define sustainability the Commission recommends to make use of the following definitions:

^{• &}lt;u>Sustainable land use development</u> can be defined as the development of land use systems that meet the needs of the present populations without causing environmental degradation and consequent loss of ecosystem production potential in such a way that these land use systems can be maintained with the means of these populations determined by the limitations of their socio-economic environment. This definition can be split up into

^{• &}lt;u>Ecological sustainability</u> implies that land is used in such a way that production levels (output) can be maintained for actual and future populations, without causing environmental degradation and consequent loss of ecosystem production potential.

^{• &}lt;u>Socio-cultural sustainability</u> of an activity (e.g. use of land) means that such an activity can continue to be carried out and supported by a specific target group by their own means and within the limitations set by their socio-economic environment, also when outside support from development organisations has ceased or been limited to an important extent (so without an everlasting subsidized external input).

^{• &}lt;u>Economic sustainability</u> is defined as the maximum flow of income that could be generated while at least maintaining the stock of assets (capital) which yield these benefits.

- groundwater quality: occurrence of saline groundwater, fluoride content;
- wells: number of wells per subcatchment, success rate of well drilling in the area;
- topography: maximum allowable slopes, allowable land levelling requirements;
- hydrological condition: drainage condition (percolation of the subsoil, natural drainage channels), incidence of waterlogging and flooding, minimum depth of post-monsoon groundwater level:
- soil: rockiness, soil texture, occurrence of usar (sodic soils), soil salinity.

Infrastructure and facilities available

- allowable distance of the cluster to the 11 KV electricity grid;
- power availability in the area (i) yearly mean, in hours per day (ii) during critical cropping periods, particularly in Rabi;
- available spare capacity of the sub-station covering the prospected cluster;
- distance to the nearest urban area:
- distance of the area from metalled roads and availability and quality of unmetalled roads to and in the cluster area;
- presence of other sources of irrigation supply, notably public canal systems and tank systems;
- availability of maps, particularly air photos, topo sheets 1:50.000 and chadar sheets 16" to the mile.

Socioeconomic conditions

- percentage small and marginal farmers of the total number of interested farmers;
- percentage of the land to be irrigated owned by small and marginal farmers;
- percentage female headed households of the total number of interested farmers;
- percentage scheduled castes and scheduled tribes of the total number of interested farmers²;
- ownership of the lands to be irrigated;
- economic dependence on agriculture;
- cultivation of the land to be irrigated by the landowners.

Particular conditions

- experience of the local people with watershed management;
- possibilities of artificial recharge in the area;
- willingness of the local population to join in such a programme;
- on-going land consolidation programmes;
- possible joint operations with other projects/programmes, e.g. erosion control, salinity control.

Female headed households, small and marginal farmers et cetera, have to defined clearly

4. DEVELOPMENT OF ALTERNATIVES AND MITIGATING MEASURES

4.1 Development of alternatives (physical planning of a cluster of bore wells)

If a potential site/village for the installation of a cluster of bore wells is selected the following procedure should be applied:

- 1. The number of bore wells to be constructed should be motivated in the context of sustainable use of groundwater. Sustainable use of groundwater is a precondition which limit the scope of the intended activity and means extraction may not exceed (natural) recharge and no irreversible change in quality may occur.
- 2. The needs of the beneficiary farmers (categorized into socioeconomic groups) should be inventoried. Special attention should be given to womens needs.
- 3. Based on the needs, alternatives (e.g. location, design, construction, maintenance and management) for one cluster of bore wells/irrigation schemes should be worked out, together with the beneficiary farmers who are fully participating in this process.

For a sustainable use of the irrigated land/land use, conditions should be defined. These conditions limit the scope of the alternatives to be elaborated. The selection and delineation of the individual bore within a cluster should allow for considerations on physical and social aspects (selection criteria for bore wells per cluster):

Physical aspects

- water availability (to define the maximum number of bore wells);
- · average size of holdings;
- · the fields in the command area should be adjoining;
- · crossings with metalled roads;
- local topography and soil conditions, local risks of erosion, salinization;
- other sources of irrigation supply (canals, tanks, other bore wells) and the reliability of irrigation supply;
- · minimum distance of the well to another well;
- minimum distance to other wells to avoid possible local impact;
 - nearby domestic water supply hand pumps. India Mark II (withdrawing at 30 ~ 35 meters) and traditional pumps (reaching to 6 ~ 8 meters);
 - · open wells;
 - shallow (8 10 meters) boreholes with diesel sets for irrigation purposes;
 - · private electric tube wells (depth approximately).

Socioeconomic aspects

- · minimum number of landowners;
- presence of landowners, i.e. not living abroad or in other parts of the country;
- · the maximum percentage of the total command area owned by one landowner;
- willingness of the landowners to cooperate with each other and the project;
- willingness to declare the bore well site to be communal land;
- willingness to contribute a percentage of the construction costs; this percentage is to be predetermined by the project;
- willingness to participate in formal and informal water users association/farmers cooperative/any other suitable legal entity which ensures the users group a legal basis;
- willingness to ensure adequate O&M after handing over of the well by APSIDC to the farmers group.

Alternatives

In this section ideas will be presented for the development of alternatives. The opportunities for development of alternatives are set by the (pre)conditions.

- Location;
 - an inventory should be made of possible locations of bore wells and irrigated fields.
- · Design and construction;
- Management (operation & maintenance);
 - · crops grown and size of irrigation area
 - · methods of surface irrigation
 - · sectoral water (quantity) management
 - · integrated water management at cluster village and watershed level
 - · methods improving the efficiency of water use
 - · control of pests and diseases
- Other
 - in the project document is stated that the bore wells will be supplied by public electricity. What are the possibilities for other forms of (sustainable) energy supply, e.g. diesel sets or solar energy?
 - · infiltration (artificial recharge) improving measures like e.g. terracing, check dams, contour bunding at field level, cluster and watershed level.
- 4. The alternatives have to be discussed in a workshop within and between the distinguished beneficiary socioeconomic groups (separately for men and women). To overcome potential conflicts about the use of resources, it is important that non-beneficiary villagers are represented at the workshops.

4.2 Mitigating measures

The EIS should describe mitigating measures to prevent or reduce negative environmental impacts in which both socioeconomic and institutional aspects are considered to ensure that the project activities benefit the target group, men as well as women. Moreover, mitigating measures should be described to prevent or reduce negative effects on non-beneficiaries. Existing knowledge systems and techniques used by men and women should be considered, for example in the field of water and soil conservation.

Mitigating measures to prevent or reduce negative environmental effects of the project should be described.

5. DESCRIPTION OF THE ENVIRONMENT, AUTONOMOUS DEVELOPMENT AND IMPACTS

Prevailing condition of the environment

The prevailing condition of the environment (with environment is meant, the natural and socioeconomic environment) in the study area (current situation) should be described as far as relevant for the forecasting of the impacts of the intended activity or alternatives. This means that the existing environmental condition in the study area should be described for aspects as mentioned in this chapter. The study area is not fixed and differs for the various impacts.

Autonomous development

The development of the environment of the study area should be described in case the intended activity will not be executed. The information about the autonomous development of the environment is important to get clear what the contribution of the irrigation schemes will be in relation to the expected future development. The agricultural development and broader changes in use and management of natural resources should be described to understand better possible developments in irrigated agriculture due to project activities. Different effects of changes and trends for women and men should be indicated.

Impacts of the intended activity and its alternatives

The way impacts are described and measured should be motivated. Expected impacts can be predicted by making use of the occurred developments at the control sites. It should be noticed how far impacts are irreversible, temporarily or permanent and in how far cumulation occurs. Negative as well as positive impacts and direct and indirect (induced) impacts should be described.

The Commission asks attention for the following aspects. All the aspects are mentioned once and if relevant they should be described for the current situation, the autonomous development and for the impacts.

- c = the current situation / prevailing condition of the environment
- a = the autonomous development
- i = impacts of the intended activities and its alternatives
- . = means no description asked for

5.1 Physical environment

Describe:

- c/./. The geology and morphology of the study area.
- c/a/i The water balance of the village(s), watershed (if possible) where the cluster of bore wells is situated.
- c/a/i The availability via shallow wells, bore wells et cetera and suitability of groundwater for domestic and agricultural purposes.
- c/a/. The soil conditions.
- c/a/i The quality of the soil, surface- and groundwater.
- c/a/i Ecosystems and their characteristic flora and fauna, identification of vulnerable ecosystems, environmentally valuable areas and protected areas (dehydration).

5.2 Socioeconomic environment

Describe:

- c/a/i Demographic situation; total population, density, growth, pressure on land, migration, differentiated according to caste, ethnic group and gender, percentage of female-headed households (de facto, de jure) per district, mandal and of the villages where the selected potential sites are located.
- c/a/i Major types of activities, of men and women, in the village.
- c/a/i Socioeconomic groups in the villages in terms of landownership and main source of income (own land, agricultural labour, migration, formal/informal employment et cetera); indicate whether the majority are men or women.
- c/a/i Land use patterns (presented in maps), indicating the area and which socioeconomic groups men/women make use of the natural resources.
- c/a/i The use of the natural resources (renewable and non-renewable) regarding the relation between exploitation level and carrying capacity. This can be defined as one of under-exploitation, equilibrium or over-exploitation.
- c/a/i Agricultural situation; crops, indicating whether certain crops are gender-related, cropping patterns, production, subsistence-cash orientation. HYV-low external input orientation, application of water and soil conservation techniques, livestock.

Health, describe:

- c/a/i Health situation and facilities: availability of safe drinking water, treatment and discharge of sewage, occurrence of water born diseases in particular: malaria, filariasis and Japanese encephalitis.
- c/./. Health hazards associated with the project based on health records at district, mandal and village level.
- ./a/i Health risks including the following considerations:
 - community vulnerability; identify socioeconomic groups within the community to be affected by the project and assess the nature, magnitude and likelihood of exposure; estimate the prevalence rate of each hazard from health records and/or a special survey;
 - environmental factors; consider the environmental factors and their magnitude that may contribute to a change of health risk;
 - · capability of protection agencies; establish the capabilities of existing protection agencies, such as the environmental and health agencies,
 - · change in food intake and food habits.

5.3 Institutional environment

Describe:

- c/a/1 Informal and formal organizations of men and women in the village having control over natural resources such as water, land, forest et cetera.
- c/a/i Availability of facilities/infrastructure: roads, transport, power, market, agricultural inputs (shops), extension, education, services and supporting NGOs/GOs.

6. COMPARISON OF THE IMPACTS OF THE INTENDED ACTIVITY AND ITS ALTERNATIVES

A comparison should be made for every pilot EIA between the expected impact of developed alternatives of the potential site with the existing situation (eventually including autonomous development). To control the expected impacts use should be made of control sites where bore wells and schemes are installed several years ago.

7. REMAINING GAPS IN KNOWLEDGE AND, MONITORING AND EVALUATION

A monitoring plan should be developed in order to be able to compare the predicted impact with the actually occurring impact. It should be investigated whether the actual; environmental impacts are more positive/more serious or less positive/less serious than the predicted environmental impact and whether future measures should be taken. It should be clear which organisations are capable to execute the monitoring. The following parameters are important to monitor:

Groundwater quantity and quality

- groundwater levels;
- well capacities;
- salinity;
- fluoride content;
- nitrate content.

Soil

- input-output analyses (seeds, fertilizer, pesticides, labour et cetera versus yields and revenue);
- · assessment of the types and areas of crops grown;
- the irrigated area;
- the waterlogged area;
- · area affected by salinization;
- irrigation efficiency.

Socioeconomic aspects (to be differentiated according to socioeconomic groups and gender):

- access to and control over water from bore well;
- access to and control over O&M of the bore well:
- · access to and use of safe drinking water;
- changes in income;
- · changes in crops cultivated;
- · changes in cropping patterns;
- · changes in land use activities;
- changes in access to irrigated land;
- access to and use of extension and other services from the project (NGO/GO);
- extent of women and men migrating from and to the villages;
- · changes in women's workload;
- · changes in gender division of labour;
- formation and existence of women groups/organisations;
- nutritional state of women and children.

Public health

- · use of pesticides and impacts on health;
- occurrence of (water borne) diseases (malaria, diarrhoea et cetera);
- (infant) child mortality rate.

Biotic environment (as far as relevant)

- occurrence pests and diseases;
- availability of forest products (fuel et cetera).

8. Representativeness of the pilot EIA studies

A comparison should be made between the impacts of all pilot studies. It should become clear at which aspects/impacts they are comparable and differentiate, and how this can be explained.

· ·		

APPENDIX 5.1

Observations in support of the recommendations

This appendix consists of:

- information to underline the recommendations as presented in chapter 3;
- recommendations of lower order than the ones presented in chapter 3;
- technical remarks and examples of sustainable agricultural practices, on request of the APWell project team in Hyderabad.

Structure of this appendix			Page	
1.	Site selection			i
	1.1	Criteri	a and procedures of cluster site selection	i
	1.2		ering of bore wells	i
2.	Implementation at site level			ü
	2.1	Physic	eal environment	ii
		2.1.1	Present availability of groundwater	ii
		2.1.2	Future availability of groundwater	iii
	2.2	Socioe	conomic environment	iv
		2.2.1	Farmers participation	iv
		2.2.2		v
		2.2.3	Land ownership	vi
		2.2.4	Irrigation efficiency	vi
		2.2.5	Technical irrigation aspects	vii
		2.2.6	Sustainable agriculture	vii
		2.2.7	Health aspects	ix
	2.3	Institu	itional environment	ix
		2.3.1	Government policy	ix
		2.3.2	Recharge improving measures	x
		2.3.3	Water users groups	x
		2.3.4	The quality of electricity supply	x i
		2.3.5	Bore well maintenance	xii
		2.3.6	Training and extension	xli
		2.3.7	Institutional linkages	xii
		2.3.8	Institutional capacities and roles expected of implementing organizations	xiii
3.	Mon	itoring a	and evaluation	xiv
	3.1	Data b	xiv	
	3.2	Analys	xiv	
	3.3	Rechar	xv	
	3.4	Trainii	xv	
	3.5	Socioe	x vi	
	3.6	Bore w	vell irrigation	xvi
	3.7	Watershed management		
	3.8	Institu	x vii	

1. SITE SELECTION

1.1 Criteria and procedures of cluster site selection

The selection of suitable sites for groundwater development is based on the 1:50.000 geomorphological maps, which is a joint product of 1:50.000 topographic maps and the interpretation of remote sensing images. The preliminary conclusions are checked during field visits on the inventory of open wells and bore wells, and by the observation of geological features.

The Commission advises to focus on areas where no or little groundwater development has been done so far. Because there are no opportunities for installation of a cluster of bore wells in areas/ watersheds were there is a situation of equilibrium (withdrawal = recharge) or overexploitation (withdrawal > recharge) of groundwater.

As already stated before, groundwater availability, possibilities for artificial recharge and socioeconomic conditions should be the main criteria for cluster selection. However, other elements should be considered as well, like:

- electricity position, i.e. distance of the cluster to power lines, its location along that line, estimated
 power availability in the area (annual mean in hours per day and during critical cropping periods), available spare capacity of the sub-station covering the prospected cluster;
- topography, i.e. maximum slopes, land levelling requirements;
- soil, i.e. rockiness, soil texture, occurrence of usar (sodic soils), soil salinity;
- roads, i.e. distance of the area from metalled roads and availability and quality of unmetalled roads to and in the cluster area;
- other sources of irrigation supply, notably public canal systems and tank systems.

1.2 Clustering of bore wells

The bore wells are proposed to be clustered, the amount of bore wells in one cluster depending upon local conditions, such as: availability of groundwater suitable locations, interest of farmers, availability of electricity and other relevant factors. APSIDC has experience with clustering and the Commission supports this approach for a number of reasons:

- electricity supply is easier and less costly arranged; better arrangements can be made with APSEB in case of bore well clustering than in case bore wells are scattered;
- agricultural and water management extension will be more effective in view of the limited staff resources of the involved departments and the project;
- · clustering coincides well with measures for recharge and watershed management;
- practical project implementation considerations.

2. IMPLEMENTATION AT SITE LEVEL

2.1 Physical environment

2.1.1 Present availability of groundwater

From an environmental point of view, the developments point clearly to a non-sustained use of the groundwater resources in large parts of the cultivated area of the districts in the study area. The declining water levels and yields of most of the bore wells, associated with reduced yields indicate the magnitude of the problem. It is evident that the withdrawal exceeds the natural recharge and that mining of the water resource takes place.

The assumed recharge rates (without proper watershed management) in the project documents are on the optimistic side and are not based on actual field studies in the various hydrogeologic regions of the project area. These field studies should consider the wells as located in 'hydrotopes', i.e. natural associations of geomorphology, lithology, soils and land cover/parcel characteristics of microcatchments in order to asses the recharge. It may be expected that the recharge rates without watershed management are in the order of 5-15 per cent of the annual rainfall, depending on local conditions and temporal rainfall distribution. Examples of the variability of some 'hydrotopes' in the project area are given in appendix 5.2.

The situation of some 30 years ago, when irrigation was practised from open, shallow, hand dug wells, may well reflect a sustained use, in which withdrawal equalled the natural recharge. Studies using old aerial photographs have demonstrated that the irrigated areas generally varied from 1.2 to 3.85 hectares per well in the various hydrotopes ("landscapes" in the table of figure 5 of appendix 5.2). Except in 'productive' hydrotopes, such as those found on the Vempalli Dolomites and marls, the irrigated areas were not contiguous over large areas and generally were surrounded by recharge areas of appreciable size (see appendix 5.2). In the Vempalli rock zone the open wells had a depth of 4 to 6 meters; the first boreholes have been drilled till some 45 meters, irrigating about 2.5 hectares, while now drilling till 80 or 90 meters occurs (with a – as yet – exceptional depth of 200 meters). The limited depths of the traditional open wells prevented overdrafts during low rainfall years, when – of course – decreased crop yields occurred.

The above figures may be considered as the lower limit of the sizes irrigated areas, because with bore wells a larger part of the saturated zone can be used, hence the buffering capacity (or carry-over effect) improves. Furthermore, properly sited bore-wells will have relatively high yields and thus larger recharge areas, reducing the costs of operation per unit of irrigated area. However, only a marginal increase of the irrigated acreage under sustained use should be expected unless proper studies will prove otherwise, particularly in view of the effects of water conservation in the recharge areas, which are poorly known as yet. It is difficult to estimate what the size of the irrigated area per well will be on a sustained basis. This will depend on the effectiveness of watershed management, apart from the large spatial variations, due to geomorphology, lithology and rainfall. Some examples of the latter are given in appendix 5.2.

There are still many areas in the project districts with an under-utilization of groundwater, and where development could occur in a sustained manner. The knowledge of identifying such areas and the evaluation of the hydrotopes is present (APRSAC/APSIDC/AP Groundwater Department/ Regional Centre CGWB). It can be expected that most of such areas will have well yields below the averaged yield of all wells quoted in the documents pertaining to the APWell project. It should be remembered that the quoted averaged yields pertain to a non-sustainable situation.

The project documents do not mention the presence of certain zones in the Cuddapah Basin, where important well yields can be expected, such as along the Gani-Kalawa fundamental fault zone, the Rudravaram zone or the downdip part of the Paniam quartzites below Nandyal shales et cetera (see geological map, appendix 8). Geophysics and detailed field investigations are required for well location, and care should be taken not to affect the discharges of the existing springs and the water level of the coconut groves.

The present pattern of groundwater development may well reflect roughly the availability of water at the time of drilling. The areas to be selected by the project may be less promising from a groundwater point of view, and they may be remote from services and electricity but such areas generally have poorer farmers. In order to ascertain a sustainable groundwater use, a flexible approach towards the target of 3 hectares may be adopted. Some of the potential areas are near the forests and due care should be taken that the forest lands are not affected.

All these considerations should be included in the Master Plans (see chapter 3). However, it is believed that for the Master Plan there is yet insufficient knowledge concerning the actual areas under irrigation and the drafts, the amount and the availability in time of the surface water, as well as the recharge with its spatial variations. Studies of these aspects should precede the formulation of the plan.

The estimates for recharge made in the project documents are based on crude guidelines and are not supported by proper studies in the project districts itself. Moreover, the figures pertain to rock type only, while it is known that in hard rock terrain, the geomorphology, rainfall distribution and land cover may overshadow the effects of rock properties.

2.1.2 Future availability of groundwater

The Commission finds that the present development of groundwater exploration in the project area by the private sector will lead to an increased lowering of the groundwater levels. The agricultural production will receive an impetus because of the mining of groundwater, but this will be short-lived. Hence, after the 'mining-period', the area irrigated by groundwater will reduce and lifting costs will increase. Without interference the future scenario (over 10 to 15 years) will be characterized by a stronger competition for deeper bore wells at the expense of the small and marginal farmers and a reduced irrigated acreage at a higher operational cost on a district basis.

There is no reason to assume that the decline of the water levels will reduce without interference. The decline is in the range of a few meters to 25 meters (or even more in a few cases) over the last decade or less. The – estimated – annual increase of some 15.000 to 20.000 wells by the private sector in Anantapur district, for example, is a cause of great concern. The recharge effects of an exceptional wet year are likely to be depleted soon, because the aquifers in the project area do not have much storage.

It can be expected that the rate of decline will accelerate in the near future in large parts, because of:

- at lower depths the water storage is less in hard rock country, due to decreasing specific yields with depth;
- a competition for deeper wells will start or continue, with more powerful pumps, specially by the
 economically strong farmers and it needs little explanation what this means for the poorer segment of the farming community.

The initiatives for watershed management implementation are encouraging. It will lead to increased agricultural production by itself and it has a side effect on the groundwater levels. However, the latter effects should not be overestimated on an a-priori basis. For example in the Vanju Banka watershed management scheme, (Anantapur District) the irrigated area increased 4 times, while the number of wells increased by 3.3 times, but the period of observation is short. Other studies in similar terrain suggest the level of improvement to be at least of the same order of magnitude, but in favourable – localized – cases, up to doubling the discharge rates has been noted (in case of groundwater discharge areas, fed by sloping alluvial areas with sandy layers in valley bottoms and substantial – semi confined – lateral flow from permeable weathered/fractured rocks).

The assessment of the true recharge in the various hydrotopes is crucial to the sustainable use of the groundwater. For these reasons, the monitoring and analysis functions are emphasized. The results also form an important component for the District Water Master Plan.

Estimation of pumped amounts of water

Data will be needed on pumped amounts of water within micro catchment areas in order to assess withdrawal versus recharge. However, within and outside APSIDC no records are available on pumped amounts of water per bore well. The number of pumping hours is unknown. Also no reliable data on well discharges is known: the initial discharge was measured during the pumping tests, either or not with a compressor. Current discharges are not measured and can only be estimated.

Dependable estimates of pumped amounts per season of water may be obtained using bore well data on irrigable command, crops grown, areas per crop and soil type. A methodology for such estimations should be developed and calibrated using data on lift irrigation schemes, since in such schemes data on pumping hours and discharges are usually available. This means that the estimations based on cropping data can be matched with the existing records.

2.2 Socioeconomic environment

2.2.1 Farmers participation

A systematic effort must be made to design a gender-specific strategy which actually addresses gender issues at various stages of the scheme implementation and ensures effective participation of small and marginal farmers (including women). Some of the elements of such a strategy are: Initial stage:

- collection of gender-specific base-line information using the approach and methodology of Gender Assessment Study;
- rapport with village panchayat, existing farmers/women's organizations;
- identification of female headed households;
- · dissemination of information of irrigation scheme and loan facilities;
- formation of informal bore well water users groups, mixed/women exclusive groups/Watershed Association/Watershed Committees;
- selection of NGOs with expertise in gender, watershed development and sustainable (irrigated) agricultural practices;
- training/gender awareness of male/female staff of APSIDC and NGOs.

Construction stage:

- · access to credit facilities;
- use of farmers/women's organizations for recruitment of labour;
- development of agricultural extension packages taking into account men's and women's preferences for crops;

training in sustainable agricultural practices/training in decision making and leadership qualities/facilitating access to other government programmes like crop loan, horticulture, sericulture, Integrated Pest Management (IPM) et cetera.

Initial operation stage:

training of male and female farmers in management of water scheme and O&M.

2.2.2 Farmer's (women's) needs

During the field visit, the following concerns of small and marginal farm households were observed which need special attention for the implementation of bore wells and irrigation schemes:

- Women and men priorities and preferences should be promoted in the project area. The recommended cropping patterns, apart from providing food security to the small and marginal farm family, should also provide women's needs for fodder and fuel.
- Access to drinking water in summer is a problem reported by women in most of the villages.
 Therefore, needs for drinking water should be taken into account when designing irrigation
 schemes. Further, while selecting physical locations of the bore wells, special care should be taken to see that the already scarce drinking water source in the catchment area is not adversely
 affected.
- Women have reported increased workload while working on their family farm. There are more crops to be looked after, and higher yields bring more post-harvest activities. The cultivation of vegetables in particular means much more work for women. This workload is shared by the adolescent girl child and has negative impact on her discontinuing education. Further, there is a widening gap between male and female roles in the agricultural production system resulting into a loss of control for women. (Men go to towns to arrange for loans, inputs, marketing and receive agricultural extension training and service.) It is recommended to carefully monitor these negative impacts and evolve a remedial strategy to overcome them.
- A positive impact of irrigated agricultural practice is increased income. However, it should not be assumed that increased income automatically leads to increased well being of all family members. For a number of qualitative indicators to measure the improvements in living conditions, see § 3.5.
- The project focuses on privatisation of bore well schemes and requires farmers to contribute 10 20 per cent of the construction costs of the scheme. Small and marginal farm households with outstanding debts and household primarily run by women face restraints in having access to bank loans. NGOs and institutions involved in farmers organizations should reach them by providing information on loan facilities that could be practically accessible to them.
- It is observed that the cash position of small and marginal farm households temporarily deteriorates because there is a shift from wage labour to unpaid labour on the own farm. Women are the first to make this shift. Therefore it should be considered to develop a simple and accessible system of consumer credit, especially targeted to women.
- Families benefitting from irrigation have reported increased family income in the first three years but later, due to reduced water yields, there is a drop in the family income and women are forced to take to paid labour to supplement the family income.
- Lower wages are paid to women in spite of the government legislation directing payment of equal remuneration for equal work. APSIDC should set a trend by paying equal wages to men and women contributing labour in construction stage and in watershed development programme, women's groups could be given a group contract.

2.2.3 Land ownership

Access to irrigation is related to ownership of land. Most land property is in the name of men and inherited by them. But there are differences in inheritance patterns between caste communities e.g. among Kammas and Reddys, women at the time of marriage receive a small landholding in their name. Female headed households like those of widows, with young children or in the absence of a male, have land holdings in their name. It is recommended that special attention is paid to these inheritance patterns in the base-line surveys, for that would be helpful in identifying women beneficiaries.

The APWell project document has stipulated that in case of government assigned land, the title of the land shall be given in the name of the women. This is in line with the AP government's order issued in 1984 that pattas for government assigned agricultural lands shall be given in the name of women (see appendix 6). During field visits it was observed that men have continued to receive pattas of government assigned land in their name even after 1984. According to the Principal Secretary Irrigation (AP), these land titles in the name of men are illegal and the District Collectors should transfer them to women's name without payment of registration fees. Since women's ownership is a selection criterion, APWell should assist the local NGO in transferring the ownership of government assigned land to women.

30 per cent of the targeted households are managed by women. These women do not own the land but are practically the managers and cultivators of their farms mainly due to high male migration. Within the context of male migration, female headed households should get priority in the selection criteria.

The project aims at creating equal partnership for men and women. Therefore, it is recommended that farm households which have men and women's joint ownership of land are to be given priority next to the female headed households.

2.2.4 Irrigation efficiency

The degree of land levelling or land grading varies considerably per bore well scheme, as does the effectiveness of bunding. Obviously, poor land levelling/grading and wide spacing of bunds (or none at all) affects the application efficiency of irrigation greatly. In addition, land levelling and bunding also enhances the effectivity of rainfall, both for direct crop use and for recharge of groundwater. APSIDC assists these activities, but does not provide subsidies. Since land levelling involves relatively high costs, considering the income position of small and marginal farmers, a contribution of the project to land levelling is expected to increase interest among farmers.

A second way of improving irrigation efficiency, is to line the distribution channels. The water saving effect of such a measure will be relatively high, particularly in coarse textured soils, but is normally less than improving land levelling or field bunding. It should be implemented supplementary to the former mentioned measures

Increase of conveyance efficiency may be achieved by the application of lining, e.g. a small plastered masonry channel, but also by the application of a subsurface pvc pipe. Such a pipe would be provided with an outlet for each farmer. Advantages of a pvc pipe are the high efficiency of conveyance, almost 100 per cent if properly installed, no loss of land and no maintenance required if installed well. Further, the application of a subsurface pipe enables crossing minor depressions in the terrain and installing the bore well on another location than the highest point of the command area without having to construct an elevated embankment. However, the application of subsurface pvc pipes also has distinct disadvantages, as has become clear in the DGIS assisted Indo Dutch Tube well Project

in Uttar Pradesh. In case the construction of the subsurface pvc pipe line is poor, which may frequently occur, the pipe leaks and worse, is choked with soil. Repair of leakages and choked sections and the repair of broken off-takes are more difficult than repair of masonry channels, which can be done by any local mason or the farmers themselves. Also pre-cast concrete flumes are sometimes applied, but they are vulnerable and cannot be repaired by the beneficiaries or local craftsmen. Precast flumes are not considered for APWell project. APSIDC is in favour of the application of pvc subsurface pipe lines. Further, APSIDC reports that pvc pipe lines are already applied and that the system performs well. Still, the Commission has reservations because of earlier experiences.

Possibly the best solution is to explain advantages and disadvantages to the concerned farmers and leave the choice to them. In any case, the project should make provisions to have the construction of underground lines supervised thoroughly. Further, the performance should be monitored closely.

2.2.5 Technical irrigation aspects

Irrigation methods

Irrigation methods observed were basin/level border irrigation, graded border and furrow irrigation and wild flooding. Interestingly, also here and there trickle irrigation was observed, practised by progressive farmers, apparently having some funds available. Trickle irrigation is rapidly spreading since the 50 per cent subsidy on investment by the government of Andhra Pradesh is not only applicable to small and marginal farmers, but to every farmer. Since trickle irrigation is basically the most suitable irrigation method to deal with – expensive and scarce – bore well water, the project could identify bore well locations on the additional criterium that trickle irrigation will be applied.

Bore well command area

Each bore well will have its own water distribution system. Only in exceptional cases command areas should be formed which join the yields of two or more APWell bore wells.

Type of bore wells

Apart from the standard (6" or more) boreholes with an electrical submergible pump, as anticipated in the project documentation, other solutions may be feasible if groundwater conditions allow:

- in-well, small diameter boreholes provided with a diesel pumpset;
- diesel pumpset in case of shallow groundwater.

Choice of power, electricity versus diesel.

Although the reliability of electric power supply by the grid is not high, the option of powering the submergible pumps by a diesel generator is obviously not attractive for the farmers. Reportedly, the cost of electricity from the grid is about Rs. 500/acre.crop and the cost of a diesel genset would amount to about Rs. 1200/acre.crop. Another problem associated with diesel generator sets is that proper maintenance is not assured. Still, it would be advisable to look further into the possibilities of power generation by diesel, since it would give the beneficiaries more control over their irrigation timings, thus reducing risks.

The application of diesel pumpsets in bore wells is usually not possible due to the depth of ground-water.

2.2.6 Sustainable agriculture

Crops and cropped area

It was observed that part of the command area of many bore wells is used for paddy cultivation and part for irrigated dry cash crops, such as vegetables and groundnuts. The average yield per well and command area per bore well as foreseen in the project document is too high to ensure sustainable

use of water resources. Moreover, a substantial part of the irrigated area will be used for paddy cultivation, which reduces the potential command area even further. Depending on whether or not adequate recharge measures are taken, an average irrigated area per well in Rabi should not be more than about 2 and 1.2 hectares respectively. In Kharif, when irrigation is supplementary to rainfall, a larger irrigated area may be possible. It will be necessary to look into the irrigable areas per bore well scheme again once the strategy on water withdrawal is formulated.

In order to reduce water consumption, it could be considered to design for crops in Kharif only. However, this will hardly be a realistic option in practice, and this option should not be pursued.

Sustainable agricultural practices

Sustainable (irrigated) agricultural practices should be applied to guarantee the productivity of the land, the health situation of the farmers and to avoid soil erosion and pollution of soil and groundwater in the long term. A number of practical examples of these practices are given:

• Enhancing maximum possible close and cyclic nutrient flow pattern.

A nutrient balance should be made and the possible input and output of nutrients from the system should become clear and balanced. In these efforts of balancing special care should be given to harness the locally available knowledge and materials like:

- · Reducing runoff/erodability of soil (by land levelling, contour bunding, lining, contour ploughing et cetera as mentioned in § 2.2.4.
- Desilting and using the deposits back into the field (which is being practised in a few watersheds visited).
- Proper use of crops and animal residues and excreta through composting (preparation and handling of which was observed to be poor).
- · Controlled grazing.
- · Use of green (leaf) manuring and bio-fertilizers and vermicomposting (composting by worms, which is very uncommon).
- Use of (leguminous) trees for pumping nutrients and trapping nitrogen from the air against volatilization loss (very rare). In fact the agro-forestry cropping system may be very useful in these areas. The population density and planting geometry of the tree species should be carefully designed such that the tree covers do not become aggressively suppressive to the annual crops. This requires location specific participatory technology development involving farmers and scientists of regional research stations where NGOs and GOs can play a facilitating role.
- Integrated Pest Management (IPM). The drier parts of Andhra Pradesh stand first in the world as far as the acreage of groundnut is concerned. Most of the high yielding varieties because of their common parentage have a very narrow genetic base and stands a high risk of devastating damage and sometimes total crop failure in the event of any outbreak of pest or disease. Currently expertise on IPM techniques for cotton, groundnut, paddy, brinjals et cetera have been standardized and are readily available. For these techniques, Central Plant Protection Institute and International Crop Research Institute for Semi Arid Tropics at Hyderabad, Tamil Nadu Agricultural University at Coimbatore, Biological Pest Control unit of University of Agriculture Sciences at Bangalore and Peoples Patriotic Society foundation at Madras may be contacted. One example; bollworm in cotton can be fought by: spraying with an extraction of cotton kernel; virus infected larvae can be crushed in to organic solvent; which can be diluted for spraying and neem based pesticide.
- · Use of synthetic chemicals should really be the last resort as a supplement to the above mentioned methods.

- Moisture conservation by biomass cover. Vegetative cover is an important means to conserve soil moisture by lowering soil temperature. In semi arid tropical areas during summer season soil mulch (live or dead) is capable of reducing soil temperature by 8 to 10 degrees Celsius at a depth of 5 to 10 cm compared to ambient situations. It was noticed that under some fruit trees groundnut shells were being used as mulch. Large scale application may be limited due to the usage as fuel supplement (as indicated by one farmer in Anantapur). The use of groundnut shells as alternative sources of fuel should be studied. An alternative measure for moisture conservation is may be growing of Redgram and Groundnut as Ally cropping. Redgram which stands erect and sends roots to a deeper layer may be planted on ridges (if necessary to avoid water stagnation) within the irrigated groundnut. Redgram will reduce the wind velocity thereby conserving the moisture by reducing the desiccating power of the wind. Within the soil, roots which feed from different layers than groundnut, will pump escaped nutrients and bring them back on the soil surface through leaf fall. Moreover, redgram stem is a good source of fuel. Similarly, location specific relays and multi-tier cropping can be designed in a participatory manner with the farmers. In this process the existing knowledge pool of International Crop Research Institute for Semi Arid Tropics, Central Research Institute on Dryland Agriculture and Andhra Pradesh Agricultural University may be utilized.
- <u>Use and management of common lands</u>. The farm size of small and marginal farmers (main beneficiary of the APWell project) may not be large enough to sustain in their livelihood (simple calculation shows that marginal farmers exert few folds more pressure on farm land). Therefore, reliance on other sources of income (off-farm employment, raising of animals et cetera) becomes unavoidable and hence pressure on the village common lands (grazing land and forests) are mounting. Big farmers and landless peoples are also involved in this process. This may result in overexploitation and degradation of common lands. Which leads to decrease of recharge due to increase of run off. Therefore, management of the use of common lands is extremely important and should be one of the components of watershed management. Integration of this component has been observed by the Commission in one of the watersheds visited. The following measures were executed or planned: reforestation, preparation of stone walls to protect reforested land from grazing and create opportunities for natural regeneration of vegetation, controlled rotational grazing, replacing goats (browsers) by sheep (grazers).

2.2.7 Health aspects

A shift from traditional varieties of crops to high yielding varieties, with an increased use of fertilisers and pesticides, have affected women's health. Common health problems reported are diarrhoea, back pain, anaemia, TB and malaria. The Gender Impact Study executed for APWell mentions that farm women consider the increasing reproductive health problems and cancer as related to the increased use of pesticides. Therefore, the use of pesticides and fertilizers and the experienced effects on health should be monitored.

2.3 Institutional environment

2.3.1 Government policy

Recently watershed management is adopted as an approach for rural development and various GOs and NGOs are currently active in this field. The DPAP adopted the watershed approach in 1987. The guidelines for Watershed management of the Ministry of Rural Development (1994) is a good example of this shift and provides an adequate framework for application. In practice, the great number of departments concerned in the implementation of programmes following this approach is felt as the most important constraint.

In Anantapur district GOs and NGOs work according to this approach in the execution of the Drought Prone Area Programme for a number of years and with success. Because the District collector of Anantapur stimulated and coordinated the cooperation between the various departments involved to make an integrated approach successful. In general the District collector has the opportunity to do so and therefore it is recommended to elaborate the integrated watershed management approach for each district.

2.3.2 Recharge improving measures

Improved groundwater recharge through watershed management protection should form an integral element in the APWell project. Since groundwater recharge is such a crucial element in the sustainability of the project, a stronger emphasis of the project on watershed management is recommended. There appear to be good prospects of securing links between the APWell project and DPAP watershed management and improvement programme. This programme is funded by the government of Andhra Pradesh (GoAP), and joint operations between APSIDC and DPAP has already been carried out. Also links with the UNDP watershed management programme in Mahbubnagar, Kurnool and Anantapur districts seem well possible.

The Commission's visited, the DPAP funded watershed programmes in Tammarajupalli village in Kurnool District, and the Atmakur Kudera watershed, the Vanju Banka watershed and the Gudduru/Vishaka watershed in Anantapur District. The programmes' physical protection works included checkdams for improved recharge, gully and plugging by rockfill dam, contour bunding including outlets and stone fencing. Further activities comprise reforestation and natural regeneration of vegetation.

Notwithstanding the general sound design and good quality of works, a few remarks may be made:

- infiltration checkdams were not always chosen in the correct locations;
- · rockfill dams controlling gulleys and nalas were sometimes too widely spaced,
- spillways capacities are often too low with the risk of lateral erosion;
- the line between two subsequent spillways of contour bunds was unprotected and erosion of crop land may result due to concentrated flow during high intensity rainfall;
- influence of check dams in rivers on groundwater recharge is overrated in certain locations.

2.3.3 Water users groups

The number of beneficiaries per scheme will be 4 or 5 at most. Therefore, it does not seem very useful to establish formally registered farmer cooperatives in the bore well schemes. On the other hand, intensive support of the water users groups by (NGO) extension teams, is needed to assist the farmers with a variety of issues, e.g. bore well maintenance, land levelling, field channel construction and drainage provisions if relevant, water distribution, choice of crops and crop husbandry. Further, the beneficiary groups have to be supported in their relations with "outside" GOs, such as APSIDC, APSEB, District authorities and DPAP. The problem of informality can be solved to include representatives of the water users groups of the APWell bore wells in the Watershed Committee.

The Watershed Committee is responsible for the set up and execution of a watershed development plan. In the ongoing watershed protection programmes of DPAP and UNDP, Watershed Committees are formed per micro catchment. A further possibility may be the formation of a formal Water Users Association or farmers cooperative on cluster level, although the individual members of such an organisation would not draw from the same water source. Such an organisation would enhance the institutional position of the beneficiaries considerably, particularly if no watershed protection programme is ongoing and no watershed committee exists. Non-beneficiaries should be represented in

the watershed Committee because usually they make use of the common lands. These lands are needed for preparation of technical works to improve the recharge and for e.g. reforestation. For successful watershed management these lands should be part of the tasks of the committee.

APWell should investigate legal and social aspects of formal and informal water users groups. The practical aspects should be an important point of deliberation, taking into account the tedious formal procedures of cooperative formation and the input of the project required.

In case of government assigned land, wherever possible, exclusive women water users groups should be formed. Experience from government project like Development of Women and Children in Rural Areas (DWACRA), Andhra Pradesh Training of Women in Agriculture (ANTWA), Trift and saving Groups of Women and Mahila Samatha have proved that women's participation is more effective in women's exclusive groups than when they participate in mixed groups of men and women.

In the Watersheds visited, (Atmakur Kuderu watershed, Vanju Banka watershed and Guddura/Vishaka watershed), the representation of small and marginal farmers in the Watershed Association (at micro watershed level) and Watershed Committees (at village watershed level) was very low as compared to big farmers, while that of the landless agriculture labourers and women was totally absent. Women's participation in the watershed was limited to paid labour in contour bunding, construction of checkdams, percolation tanks and in raising government nurseries. Women from marginal farm households at Guddura/Vishaka watershed expressed that they had to tread long distances for collecting fuel wood and fodder as the nearby hillocks were cordoned off for pasture development and afforestation purposes under the watershed development.

To enable female farmers to voice their concerns and to allow them an active role in decision making processes and to participate in non-stereotype roles, their participation should be ensured in the over-all analysis, planning and decision making regarding the development of the watershed and the bore wells. Their training should be organized by the NGOs.

2.3.4 The quality of electricity supply

- The quality of electricity supply concerns the duration (daily average per season, fluctuations in daily supply, incidence and duration of grid breakdowns), single phase and fluctuation of voltage.
- Supply is particularly unreliable during the period March to May/June. Supply is 8 hours/day
 on a (rough) annual average, but with wide seasonal and daily variations. Also the supply varies
 widely per location. Strong fluctuations of voltage and single phase occur, often resulting in burning of the motor of the pump.
- The occurrence of single phase is in theory prevented by the Single Phase Preventer (SPP) in the bore wells' switch board. However, this device is of poor quality and frequently fails. As a result after breakdown the SPP is often not replaced but bypassed.
- Reportedly, the SPP version currently installed is more reliable than the older versions. Another possibility is the installation of a Mini Circuit Breaker (MCB), which automatically switches the pump off after a heavy voltage deviation. This device is more reliable and hence provides better protection to the motor. Prices do not differ substantially. Disadvantage is that the switch has to be returned to the original setting by hand. If this happens to be necessary quite often, the switch may be secured in its operating position (by a match) by the farmers, thus reducing its usefulness to zero. Nevertheless, the installation of MCBs over SPPs is preferred in APWell, since an MCB is more reliable than the SPP and can be controlled by the farmers.
- The quality of the constituting parts of the electric equipment in APSIDC bore wells is sometimes poor. Although quality materials are intended to be used for installation, sub-standard equipment is sometimes delivered and installed. It is imperative for the successful O&M of the bore well by

- farmers that the quality of the electrical equipment and its installation is optimal. Special care should be given by the project to this point.
- Before finally deciding on the location of a cluster of bore wells, discussions should be held with APSEB, in order to assess the future electricity condition in that area. It should become clear whether or not sufficient spare load is still available at the substation, on the rural feeder and the 440-KV lines. If not, which measures are possible to alleviate the power situation. If no firm commitment of APSEB can be obtained on timely connection (say within 3 months after application by APSIDC), a regular and reliable power supply (say, at least 8 hours a day on an average) to the cluster of bore wells, the cluster should not be developed. Particular care should be practised in case the cluster is at the end of an 11-KV rural feeder or a 440-V line. Promises to extend the line should be checked on their viability.

2.3.5 Bore well maintenance

The responsibility for maintenance of the bore well, including both pumpset and electrical appliances, was so far with APSIDC, but is increasingly handed over to the bore wells' beneficiaries. The start of this process of transfer is of recent date, and both farmers and the department will have to find their ways within this new situation. This may result in a decline, at least temporary, in the technical maintenance situation of the bore wells. In this transition phase – in which the government agencies hand over maintenance responsibilities to the users and the users still tend to rely on government for maintenance – a particular attention to the proper organisation of maintenance of the bore wells is needed.

It should be realized that for the users the acceptance of responsibility for maintenance may increase costs: in case APSIDC maintains the bore well the farmers pay a water rate of Rs. 200/season.crop and a government subsidy of Rs. 300/acre.crop is provided through APSIDC. If no maintenance is provided by APSIDC, no water fee is paid. Although the total maintenance costs may be lower than Rs. 500, it is certain to be more than the current contribution by the farmers. This will be a threshold for farmers to assume responsibility for maintenance.

2.3.6 Training and extension

- The water users of the bore wells visited have received no training in water sharing, maintenance and operation of the bore well. In all the bore wells visited the water availability has reduced over a period of three to four years and farmers wanted APSIDCs' intervention in redefining the catchment area to be irrigated under the depleted source of available water. In some other cases, a new power structure had emerged where one farmer with better access to information and government service had started exploiting water users of his group.
- Out of the eleven bore wells visited, farmers of ten bore wells were not covered by agriculture extension. They lacked knowledge of suitable cropping pattern, water and soil conservation techniques and measures to be adopted.
- Extension services should be provided through a well-coordinated multi disciplinary team as in the case of watershed teams in Anantapur district.
- The field staff of the NGOs should be trained in sustainable agriculture and irrigated agricultural practices. Assistance could be provided by the Dutch assisted project Agriculture, Man and Ecology at Bangalore.

2.3.7 Institutional linkages

• NAP should coordinate activities with other organizations operating in the same area to enhance the project's positive impact and reduce any negative side effects.

- Institutional linkages that are particularly relevant from a gender perspective are: Mahila Samatha (women's empowerment through education), ANTWA, APRWSS (Andhra Pradesh Rural Water Supply and Sanitation), UNDPs Watershed development project in Mahbubnagar.
- In Kurnool, Prakasam, Nalgonda and Anantapur districts under the Netherlands' assisted project Training of Women in Agriculture, village based training in agricultural techniques and institutional training in specialised, agriculture related activities are given to farm women. The Directors of the Farmers Training Centres of these districts should be approached to train and prepare an agricultural extension package for the farm women of APWell.
- In the Makthal and Utkur mandals of Mahbubnagar district, UNDP is supporting watershed development through women's group formed under the Mahila Samatha project. In this connection Mahila Samatha had organized a trainers' training workshop on issues related to watershed development. The APWell project team should take help of the resource persons of Mahila Samatha in training and enhancing farm women's participation in watershed development in its target districts.
- In Mahbubnagar district Mahila Samatha, a programme for education for women's equality has successfully organized women's groups around the felt needs. Institutional collaboration should be worked out in this district between the APSIDC, Mahila Samatha and NGOs.

2.3.8 Institutional capacities and roles expected of implementing organizations

- The institutional capacities and roles expected of implementing organizations assume importance in giving gender focus to the project.
- The NGOs are responsible for agriculture extension. Most of the local NGOs are specialized in village community work and are good at mobilizing and organizing the rural poor. But they lack adequate agricultural expertise such as agricultural extension and sustainable land use and the skill to integrate gender concerns. The commission has the impression that the project draws too heavily on the existing capacities of the NGOs.
- Within the given time frame and with the limited capacities of the NGOs in gender and land use practices, it seems unrealistic to aim for effective participation and proper representation of small and marginal farmers in general and for women in particular.
- APSIDC has a limited mandate to deal with gender concerns. The NAP with a full time gender expert, is expected to play an important role in strengthening the gender focus of the project. NGOs play a crucial role in this project in mobilizing and organizing the farmers, in agricultural extension and in training various partners. However, no specific task is allocated to them for taking care of women's component. Therefore, a sound institutional framework with clear responsibilities needs to be worked out for smooth collaboration between APSIDC, the NGOs and NAP. APWell should make a careful assessment of NGOs existing training capacities and of needs for strengthening of such capacities.
- The role of NGOs is very important in identifying and ensuring farm women's participation in the
 project. Therefore, NGOs should recruit female field staff and train them in the context of this programme.
- Rather than inviting two large NGOs to play an initiating role, it should be considered to involve a broader group of NGOs from an early stage. As they work closely with the farmers at the grass root level they will be more effective in mobilizing the target group.

3. MONITORING AND EVALUATION

The monitoring and evaluation component is crucial in the project and it is recommended that this component should be strengthened, more than is foreseen in the project document. A Management Information System (MIS) is required, of which the data bases with the data base management system, and Geographical Information System (GIS) coupled to the use of RS are main components.

3.1 Data base

- 1. Observation wells should be selected from the existing records, checked for consistency and made digitally accessible. The effort to compile a consistent data base should not be underestimated, and requires hydrogeological expertise, not mere keyboard entry of analogue data.
- 2. The institutions dealing with groundwater should establish compatibility of the data structures and the file structures of their data basis.
- 3. In the design of the geohydrologic data base attention must be paid to the close linkage with socioeconomic data. This linkage and an easy manageable data base are more important than a sophisticated geohydrological data base. A common relational data base management system for the entire data base may be a good choice.
- 4. As soon as possible a map on 1:250.000 scale of the hydrotopes must be prepared by involving APRSAC. To this map, to be entered in a GIS, the checked observation well data has to be entered, and a design of the observation network can be made. It is likely that some data is redundant, but that no data exists for certain hydrotopes, which should be remedied.
- 5. At least one observation well in a valley position and one in an upland position per hydrotope is required for the representation of the toposequence. Considering the large spatial variation in the granitic terrain and the large size of certain hydrotopes, it is advisable to adjust the number of observation wells. However, it is better to have a limited number of wells with good data than a large number of wells with questionable data.

3.2 Analysis and evaluations

Apart from the normal hydrogeologic standard operations, quantitative assessment techniques using GIS should be developed for the specific hard rock regions. Some standard procedures may not be valid. For example, it is not valid to interpolate water levels on either side of the large rock outcrops as there is in such case no contiguity of the water bearing rocks. Water budgets made this way will be erroneous. A proper segmentation of the terrain (hydrotopes et cetera) should be made for the water budgets. In certain hydrotopes, both on the granites and in some of the formations of the Cuddapah Basin, the groundwater is contiguous and forms a coherent body, in others it does not.

3.3 Recharge studies

The hydrotope map forms the first segmentation level, to be followed by selected smaller catchments within a hydrotope for elaborating the water budgets.

The recharge conditions vary widely and use should be made of aerospace imagery, in conjunction with field data. An example of a recharge study using imagery and GIS procedures for the granitic terrain in NW Orlssa, is given by Joseph (1992).

It is advisable to determine the irrigated areas by using aerial photography, possibly high resolution satellite imagery. Electricity consumption could also be used for the approximation of the draft. The obtained data should be linked to the information mentioned in § 3.1. If the method of fluctuation/specific yield can be used for a recharge estimate, the specific yield should be determined preferably for the various zones in the regolith and upper fractured zone.

There are a few springs (e.g. near Banganapalle draining the quartzites on the plateau) with known sizes of recharge areas. The spring discharge over the recharge area will provide a recharge rate. No such calculations seem to have been undertaken.

It may be useful to check old discharge records of smaller catchments for assessing the water budget during former semi-sustained conditions, by separation of base flow, delayed flow through tanks and direct runoff. This could provide the minimum recharge rates.

Estimation of the actual evapotranspiration may employ cover data from satellites. It is imperative that the cover densities/classes are based on groundthruth and not on spectral information only. Monitoring of changes in the cover type and density using sequential remote sensing can only be done by local calibration against non-changed surfaces (they should appear identical on the multi-temporal imagery). No Normalised Difference Vegetation Index values can be used in a direct manner, as has been done. The changes in the sizes of the irrigated areas, together with the rainfall data and the groundwater levels, are of course key elements in estimating the recharge.

It is possible to use the geophysical resistivity method also for the recharge studies, if applied on a micro-scale and calibrated against soil moisture levels in the profile (Becht 1995).

3.4 Training and implementation

The training should emphasize the water budget studies and the monitoring, which includes the digital data base development, coupled to remotely sensed data. The training component should be strengthened in order to achieve the planning and monitoring function, required for a sustained use of the groundwater.

There is adequate know-how on the use of RS for hydrogeology available with APRSAC in Hyderabad and with the NRSA as well as with the IIRS training institute in Dehra Dun. The training in water budgets/GIS is as yet not sufficiently strong at the latter Institutes, although a staff member with groundwater specialization is at present being trained in GIS at Institutional Training Centre, Enschede (ITC) in the Netherlands. Apart from the technical assistance (TA) executing the project, it is recommended that the training in these subjects should have a direct applicability by including an on-the-job training component and/or working with data from the project. Assistance may be obtained from staff of the CGWB trained under the WAMATRA project in Data Bases, Groundwater Modelling and GIS/RS, as well as by making use of the new possibilities of the Netherlands Fellowship Programme (part financing by Netherlands Fellowship Programme (NFP), part by project).

3.5 Socioeconomic aspects

It is recommended to develop a number of qualitative indicators to measure the improvements in living conditions. Some indicators are:

Workload and division of labour:

- Gender division of labour in productive, reproductive and community work (daily and seasonal) in terms of working hours, physical demands and importance for family welfare.
- The extent to which men and women take over from each other, in times of hardship and work pressure or because certain activities have become more profitable.
- The extent to which men or women are culturally excluded from any tasks and possible changes.

Family allocation patterns:

The extent to which changes in farming have affected:

- · food habits and consumption patterns;
- · nutritional status of women and children;
- the situation of girl children (school drop-outs, household and agriculture tasks);
- selection of cropping pattern;
- women's access to and control over agricultural produce and income, productive resources, food and health:
- · access to institutions and services.

Women's self-image

Health:

- · use of pesticides and impacts on health;
- · occurrence of (water borne) diseases;
- (infant) child mortality rate.

3.6 Bore well irrigation

The comprehensive monitoring of all bore well schemes is preferable. If this is difficult to achieve in practice, the programme should include continuous monitoring of a few, say two, bore wells per cluster. The following items should be recorded:

- · daily pumping hours;
- · daily electricity availability in hours;
- grid electricity system breakdowns, duration and cause;
- · breakdowns of pump and electric equipment under management of the water users group;
- · bore well discharges, once per season;
- · net irrigated area per season, crops and area per crop;
- performance of the underground pvc pipe line, if installed.

Further, per bore well scheme monitoring of

- use of herbicides, pesticides and fertilizers should be practised;
- qualitative judgements on changes in soil condition should be made up seasonally. This would include sodicity, salinity, erosion.

3.7 Watershed management

Depending still on the degree of involvement of APWell in recharge and watershed management, monitoring should in any case include the functioning of the watershed management projects of DPAP and UNDP as far as they are relevant for the recharge of APWell's clusters. Items to be recorded are rainfall, including rainfall intensity, continuous discharge measurements of the main drain of the micro watershed concerned, seasonal inspection of the condition of control structures in the watershed.

The implementation of such a monitoring programme should be done under the responsibility of AP-SIDC, which also should process the data. The actual data recording should be done by local people, trained and paid for by the project. It will be necessary to instruct them well and provide regular guidance in their work. This guidance could best be provided by a locally active NGO.

3.8 Institutional linkages

For the hydrogeologic analysis and monitoring, it is necessary to pool the resources and available know-how/experience of various institutions:

- · Andhra Pradesh Remote Sensing Application Centre;
- · Regional Office Central Groundwater Board;
- Small Scale Irrigation/APSIDC;
- · Andhra Pradesh Groundwater Department;
- · NGOs working in watershed management.

APPENDIX 5.2

Illustration of the spatial variation of hydrogeology and irrigation potential in the APWell project districts

Influence of recharge zone

The influence of the recharge conditions on the pattern of the former (1960's) irrigated areas by open, hand dug wells, corresponding to a sustained groundwater use, is shown in figure 1. (Meijerink, 1974). The white areas are the pediments (gently sloping surfaces on little weathered rocks, no alluvium), which are suitable for retention of runoff (watershed management). Note the relationship between the width of the pediment, i.e. recharge zone, and the width of the irrigated area (dots are wells).

Example of site selection

Two well clusters (open wells) are shown in the north east corner of the Eshwarakupan Dome area (Prakasam district), showing the local geomorphology and the recharge conditions for two well fields. At the lower part of the alluvial fans with shallow thickness of deposits, boreholes could be located, if water retention is practised on the fans to increase the recharge (Meijerink, 1974).

Hydrogeologic complexity

The block diagram of figure 3 shows a small part of the western Cuddapah Basin; the sequence Vempalli limestones, Tadpatri shales (hog-backs) overlain by near horizontal quartzite- marl formations (Meijerink et al. 1984).

Deep groundwater is gradually developed in the Vempalli limestones (competition for deeper drilling has started). Because of local karst (solution) recharge by tanks may need special approaches, which differ from those in the Tadpatri shales, because there water retention will have only local effect. Well yields in this formation are moderate. The overlaying formations act as main recharge areas (often forest lands) for a few natural springs and some boreholes have large yields, if located properly on the fractures.

Variation of surface water for recharge

Figures 4a and 4b show the areas irrigated as a function of the size of the drainage areas for two different parts on the granites and one metamorphic area. These could be taken as a measure of the amount of runoff available for recharge. The large differences between the areas may be noted, substantiating the need for differentiation of the project region into 'hydrotopes'. Variation of irrigated area per well.

Variation of areas irrigated from traditional open wells during the 1960's with animal lifting power, reflecting sustained use of water are shown in the table of figure 5 (Meijerink 1974). The table reflects the large variation in the various 'landscapes' or hydrotopes. Part of the variation is due to differences in soil type (e.g. low conveyance and field losses in nos 16 - 18), part is due to well yields (e.g. sample nos 19 - 23 compared to nos 1 - 4).

Segmentation of the terrain (hydrotopes)

As has been remarked earlier, lithology forms only one component of the hydrotopes. A copy of a geological map of the Cuddapah Basin is included. Within each geological formation, a few hydrotopes exist, depending of geomorphology, cover and rainfall/evaporation. These can be delineated by using aerospace imagery. The same is true for the various terrain types of the Peninsular Granites and Gneisses and for the high grade metamorphic rocks along the eastern flanks of the Cuddapah Basin, where pediments dominate but locally thick fossil eolian sand covers exist (e.g. north of Yellaconda range).

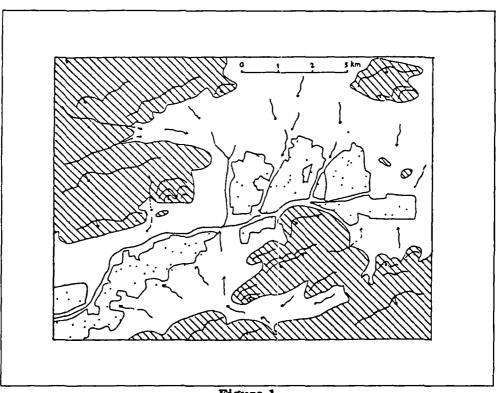
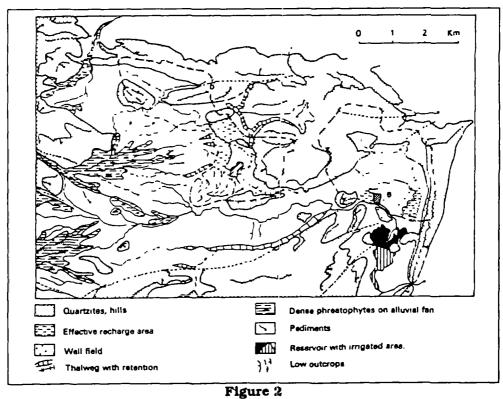


Figure 1

Irrigated area in relation to the width of the recharge area (dots = open wells; white = pediments; hatches = hills)



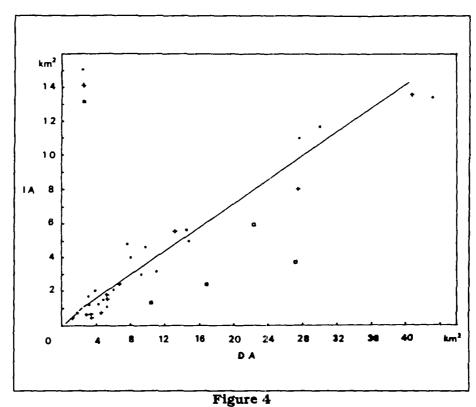
Location of well field, effective recharge areas in area around Sunkusola.

SAVIPLE AREAS see notes below		No of wells	No of wells	Meun irrigated area per well	Estimate	3a 3b judgment photogr field	
Principal geomorphological unit	Individual sample areas Geomorphological sub-unit or land element	well fields	individual sampled wells in clusters	of 1a of 2b	standard variation	fleid and crop res- ponse (see text)	Judgment (see baxt)
Landscape on eastern nemmorphic complex	l lower pediment slope along river brotte schists (2)	50	22	1 33 51	0 52	-	0
pedimented area without sand-cover	2 ibid , sericites	25	9	1.73 1.71	0 93		0/-
	3 lbid , gnesses	23	19	[31 132	0 -2	-	0
	4 lbid , slates	32	17	1 50 1 46	U 32	υ	•
Landscape on eastern metamorphic complex	3 lower pediment slope than to moderately thick sand cover	34	11	2 93 2 30	0 33	-	-
pedimented area with sand-cover	6 pediment, thick sands	29	14	2 32 2 03	0.77	-	-
	7 lower pediment slope, reworked sands, moderately thick (2)	21	9	2 55 2 98	0 39	1 <u>-</u>	-
	3 ibid	46	i.;	2 22 2 47	0 98	0/-	-
Middle Bairenkonda landscape	9 lower pediment slope (well field B of fig. C +, see text)	43		2 38	ļ		-
sample areas on phyllites small pediments	10 thatwey and adjoining area (well field to filly C t see text)	79	ŀ	5 38		-	-
	11 weathered upper pediment slope	100	1	2 33	1 :	-	v
Cumbum landscape see text	12 gently sloping interfluve near dissected thaiwer	6.3	š	1 98 1 62	0 29	v	•
Compalli landscape	L3 lower pediment slopes see figure	102	1	2 26	!	0	0/ -
Granite landscape	14 lower parts of weathered interfluxes see fig. C.7	56	30	1 of 1 16	0 43	-	-
	13 ibid	60	23	[.0] 15	0 47	-	
Nindval landscripe landscripe without relieve on flut lying line grained rocks, shallowly dissected	16 flat interflute weathered shales approx. I I to I'm thick	133	:	J dā		-	-
	17 ibid, with sheetwash traces	225	į i	2 03	1	-	-
	13 lower extension of pediment slope of other unit some sheetwash deposits, enigareous suitstones	613		1 22		υ	0/-
Landscape on eastern metamorphic complex pedimented area with sand cover	19 lower pediment slope	72		2 96		•	
	20 broad, flat drainage divide	34		2 76		•	•
	21 large pediment, recharge by seepage from reservoir	70		J 06	j	-	-
	22 ıbid	41	1 1	3 06		-	-
	23 ibid	74	1	2 37	1	-	-

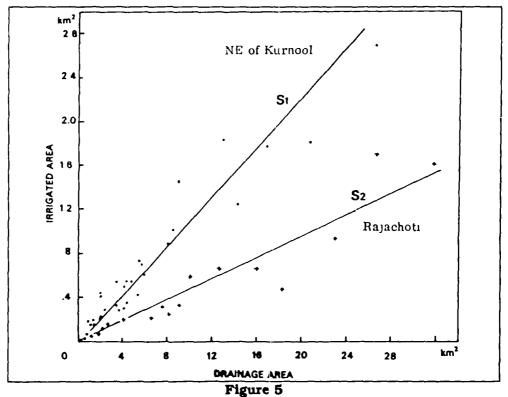
Figure 3

Notes: 1. All samples are in clusters, except in the granite area. In the well fields (see colom 2a) no individual wells could be distinguished.

2. * ibid - refers to the same morphological conditions of another, often nearby area, where well clusters have been sampled.



Area irrigated by reservoirs (IA) as a function of catchment area (DA) for the landscape in the metamorphic complex.



Areas irrigated by reservoirs as a function of the catchment area.

Two sample areas are on the granites.

Appendix 5.2, page iv

APPENDIX 6

Information on legislation of land ownership

Government of Andhra Pradesh ABSTRACT

Land – Assignment of land for cultivation and for house sites to the eligible poor SCs, STs, BCs and other Weaker Section families – Issue of pattes in favour of eligible lady members of the family – Orders – Issued.

Revenue (s) Department

G.O.Ns.No.1666 Dated: 13.11.1994

- The schemes for assignment of land for cultivation and house sites to the eligible poor constitute a major welfare measure undertaken by the government. The land available with the government and those accruing to it has surplus lends under the Andhra Pradesh Agricultural Land Reforms (Ceiling on Agricultural Holdings) Act, 1973 are normally being assigned or leased out for agricultural purposes. The assignment of land for agricultural purposes is only for landless poor directly, engaged in cultivation and owning not more than Ac. 2.5 wet, or 5.00 acres dry land and getting an annual income not exceeding Rs. 1800/- and as specifically indicated in the government orders of Andhra Pradesh Land Reforms (Ceiling on Agriculture Holdings) Act, 1973 and the Rules made thereunder. For the purposes of house sites, not only government land and surplus lands but even private lands are being acquired from funds made available by the Social Welfare Department. The house sites are being given under the scheme to those weaker sections' families including SCs., STs., B.Cs., and other E. B. Cs., who have no house sites or houses of their own and whose income are not more then Rs. 500/- per month or who do not possess movable/unmovable properties worth Rs. 5 000/-. The house sites are being allotted to the eligible poor families following the guidelines prescribed by the Social Welfare Department from time to time. For all practical purposes a married couple or an unmarried adult male without a site or a house is being treated as a family for the purpose of allotment of a house site.
- 2. According to existing practice, government are assigning lands either for purposes of cultivation or for house sites in the names of eligible male members of the family. Assignment of lands in the names of female members is made only in exceptional cases when a lady is a widow with dependent children. Government have already assigned, substantial extends of land (both Banjar as well as surplus land) at their disposal to the weaker sections of society both for purpose of agricultural and house sites. According to assignment policy, the lands assigned are heritable but not alienable. Though the lands sanctioned are legally inalienable the assignees often resort to illegal transactions, the out come of which is that for al purposes they lose their land. Though alienation of assigned lands is prohibited under the AP Assigned Lands. (Prohibition of Transfers) Act, 1997, its objective has been frustrated by such illegal transactions. Government have therefore decided that in future the assignment of all available lands i.e., Banjar lands or surplus lands accruing under land ceiling laws or lands acquired by social welfare department for purposes of agricultures of house sites be made only in favour of eligible female member of an eligible family as against the present practice of assigning than in favour of eligible male members of the families.

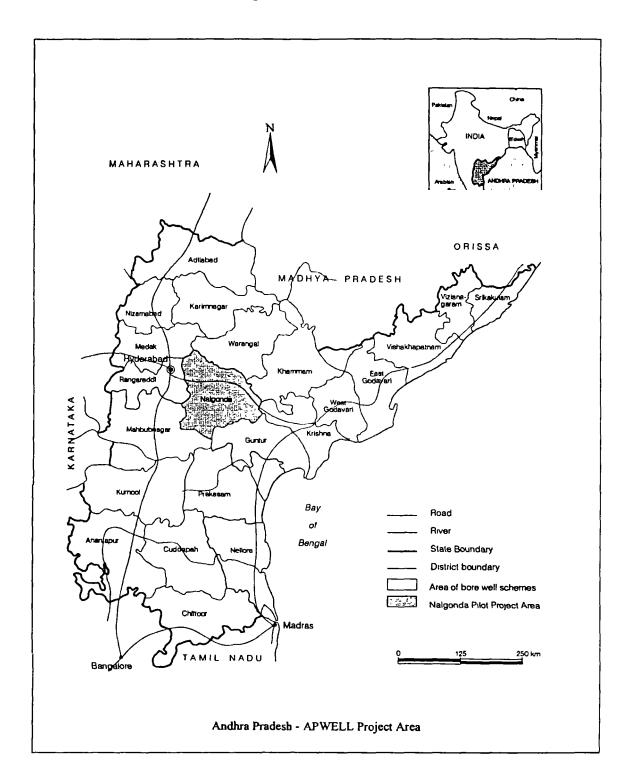
- 3. Government accordingly direct that in future, assignment of all available government land including surplus land under ceiling and land acquired by the Social Welfare Department for purposes of cultivation or house sites be assigned in favour of the female member of the eligible families (excluding minors or those who are otherwise not qualified to hold property), exclusively, subject to satisfying the prescribed rules or provisions of the concerned Act for such assignment.
- 4. Where there is only eligible family without a female member who is capable of taking and holding property legally, the land be assigned in the name of the eligible male member in that family.
- 5. Care however should be taken to see that the assignment of land cultivation or a house site is not made in the name of a female member if the family has already been provided with land for that purpose in the name of any of its members.

(By order and in the name of the governor of Andhra Pradesh)

G.R. Nair Principal secretary to government.

APPENDIX 7

Map of Andhra Pradesh



,			
	•		

APPENDIX 8

Geological map of the study area

The number of geological maps is limited. Therefore, it is possible that this advice does not contain a geological map. If you are interested in this map, please contact the Commission for EIA. You will receive a map for free.

Commission for EIA

P.O. Box 2345 NL 3500 GH UTRECHT The Netherlands

Telephone + 31.30 347 666 Fax number + 31.30 304 382

