272.2 83 EN

ENVIRONMENTAL HEALTH IMPACT ASSESSMENT OF IRRIGATED AGRICULTURAL DEVELOPMENT PROJECTS

LIBRARY INTERNATIONAL REFERENCE CENTRE FOR COMMUNITY WATER SUPPLY AND SANITATION (IRC)

GUIDELINES AND RECOMMENDATIONS: FINAL REPORT

Prepared for the

- WORLD HEALTH ORGANISATION REGIONAL OFFICE FOR EUROPE

December 1983

2722-03EN-4044

1

ENVIRONMENTAL HEALTH IMPACT ASSESSMENT OF IRRIGATED AGRICULTURAL DEVELOPMENT PROJECTS

/

(#)

(*)

يلون.

Prepared by


Environmental Resources Limited, London

for the

World Health Organisation, Regional Office for Europe

09 45-1 -290111

December 1983



CONTENTS

4

(14)

•

(**e**)

-∵¥i

1.	INTRODUCTION	1
1.1	Background to the Report	1
1.2	Environmental Health Problems Associated with	'
1 • 2	Irrigated Agricultural Development Projects	1
1.3	EIA, HIA and Environmental Health Impact Assessment	4
1.4	Layout and Content of the Report	6
		Ţ
2.	IDENTIFICATION OF POTENTIAL IMPACTS	11
2.1	Introduction	11
2.2	Steps in Identification of Effects	11
2.3	Key Points in Identification of Impacts	14
3.	PREDICTION OF IMPACTS ON ENVIRONMENTAL HEALTH	15
3.1	Introduction	15
3.2	Step 1: Obtaining Baseline Information	17
3.3	Step 2: Predicting Future Changes in Environmental	
	Health Factors	21
3.4	Step 3: Predicting changes in Human Exposure to	
	Disease	26
3.5	Step 4: Predicting Future Incidence of Disease (HIA)	27
4.	MITIGATING MEASURES	20
4.1	Introduction	29
4.2	Choice of Mitigating Measures	29
4.3	Types of Mitigating Measures Available	30
4.4	Environmental Modification Measures	33
4.5	Environmental Manipulation	34
4.6	Modification or Manipulation of Human Behaviour	
	or Habitats	36
4.7	Factors to be Considered in Selection of	
	Mitigation Measures	37
5.	ORGANISATION AND PRESENTATION OF INFORMATION	
	FOR THE DECISION MAKER	41
5.1	Introduction	41
5.2	Presentation of Information on Impacts of	
	Alternatives	42
5.3	Identifying Crucial Issues	45
5.4	Illustrating the Implications of Different	
	Trade-Offs	46

Page

		Page
6.	RECOMMENDATIONS FOR FURTHER WORK	49
6.1	Requirement for further development of EHIA	49
	Recommendations for further work on EHIA	49
가지 중 바라에서 이 가 귀구한다. 지수는 것 같은 것 같		
· 승규 소설가 가려가 가지 가지 않는다. 사람이 성업 · · · · · · · · · · · · · · · · · ·	BIBLIOGRAPHY	51
	wie erand with the second second	
Setuses <u>ricannex</u> 1 t	CASE HISTORIES OF WATER RESOURCE AND AGRICULTURAL IRRIGATION DEVELOPMENT PROJECTS AND WATER RELATED INFECTION	
norrealerso willow	terwiners into interview	
	Nagarajunasagan Dam	Al
	zst. Lucia water Supply	A3
1 - 1 - 1 - 1 - 1 - 1 - 1 - 1 - 1 - 1 -		A5
Second	Lesotho Water Supply	A7
14 2 4 C 4 C 10 C	Kariba ⁻ Hydro-Electric Supply	A9
1	Guayama, Guajataca and Lajas Valley Water	
- 19 March 1	Development Projects	A11
	El Bir and Foum Gleita Reservoir Schemes	A13
·	Tana River Basin	A15
otra (1)	Malumfashi Agricultural Development Project	A17
	Gambia Estuáry Barrage	A19
•	Srinagarind Dam	A23
	Tanganyika Planting Co. Sugar Estate	A25
•	Tennessee Valley River Project	A27
	Ubolratana Dam Complex	A31.
i de la conseitate de	Kisumu Rice Irrigation Schemes	A33
:	EBlue Nile Irrigation Projects	A35
	Soe Dam	A37
ពេល ្ល ទទួលភ្នូលរំ ^{គ្ន} ា	Soe Dam Gord River Dam Talin and Antonio States	A39
	Aswan High Dam	A41
	Volta Dam	A43
s is noteourthade de	Acheloos Water Development Scheme St. Paul River Development	А46 А47
· · · · ·	te zol (n. 1997) de l'archite	
ANDER 3		B1
- Staubart B	CALLER OF ELA GUIDELINES AND METRODUCLUGES,	
	Introduction	B1
	Analysis of Guidelines and Methodologies	B6
	Attachment	B9
	Attachment 2 and 3	B11
	Attachment 2 and 3 Attachment 4 is dear representing and a second	B20
	Actachment 5	B23
	Attachment 6 Attachment 7 - Colomber State - State - Attachment 8	B30
en e	Attachment 7 and in the office of the interview of a state of the interview of the intervie	B31
en e	a recacimente d	B32
	Attachment 9	B33 B35
51.6 Sar Ind.	Actachment 10 Contraction Derapitri	B36
in a loval	Attachment M Lies have devided aloog	B30 B37
STICAREBAI	References.ent sects at the transformer sizes a constant of the sector o	1.00
	and as had as bas	
5 1 <u>0</u> 0410 T	NANY UT COMPANY AND CONTRACT FREE	
	type to trantful an destable de destable	
- · · · · · · · · · · · · · · · · · · ·	e 12 isa 2. eta din en esta esta esta distribute de la companya de la companya de la companya de la companya de	
,	Abrille Like in Upier server in 1946 structure in 1966.	
	a the second sec	

Ä

e.

5

1. INTRODUCTION

íŧ,

(N)

(e.

(4)

1.1 Background to the Report

In recent years, there have been a number of notable cases of adverse changes in patterns of water-borne disease resulting from development of water-related projects. In Annex 1 we describe briefly a number of case-histories of such developments. In few instances were the possible health impacts examined before the development took place, or taken into account in decisions on the development. The possibility of building mitigating measures into the proposals was thus lost.

In recognition of these problems, the World Health Organisation Regional Office for Europe has been requested to give guidance on how the environmental health impacts of irrigated agricultural development projects may be assessed, in order that health problems may be minimised. Environmental Resources Ltd. has been requested to assist WHO Regional Office for Europe by preparing the guidelines on Environmental Health Impact Assessment contained in this report.

1.2 Environmental Health Problems Associated with Irrigated Agricultural Development Projects

1.2.1 Disease Related Environmental Health Impacts

In any water-related development project there are a number of stages or activities, each of which may have effects upon the aquatic environment, and thus on water-related disease:

· · 12

- o water must be introduced to the development from somewhere;
- o usually the water must be stored, with construction of a dam and/or reservoir;
- o there must be a spillway for excess water;
- o there must be a network of canals of gradually decreasing size, which may be continually or periodically inundated to transfer water to agricultural areas;
- o usually there must also be a series of drains to remove excess water from fields.

A variety of environmental health hazards is associated with the hydrological changes involved in each of these stages.

In addition to these hydrological changes in the environment, irrigated agricultural developments may also involve movements of people; both away from areas where dams and reservoirs are to be built, and into the area, as part of the construction workforce and as incoming fishermen and farmers in newly-created reservoirs and irrigated areas. This movement of people has related health hazards, both through introduction of new diseases into an area, and through increased transmission of existing disease amongst immigrants who have no immunity.

Table 1.2(a) (see end of chapter) lists diseases which are related to water in some way, and briefly describes their methods of transmission. Water related diseases are generally classified into four main types:

- water borne diseases diseases spread through water supplies by ingestion (usually by a faecal-oral route);
 - water based diseases diseases spread through an aquatic invertebrate animal;
 - water related diseases diseases spread by insects that depend on water;

and water-washed diseases - disease that result from inadequate provision and use of water for personal hygiene.

Water borne diseases are caused by highly infective organisms, only a small number of which are needed to cause The diseases are transmitted by contamination of disease. water supplies by faeces from a human carrier of the infective organism. The two classic examples of waterborne disease are typhoid and cholera. In addition, diarrhoea and dysentery may be caused by waterborne organisms, including protozoa (for example giardiasis), amoebae (such as Entamoeba histolytica) and enterobacteria, (especially the Shigella genus).

Water based diseases are infections by worms, including flukes and trematodes. Most depend on aquatic crustacean hosts (called intermediate or secondary hosts) for their transmission. Faeces from infected humans contain worm eggs, which enter the secondary crustacean hosts through seep to et: contamination of water. Parasite larvae emerging from the snails are able to bore through human skin, and thus are transmitted to humans by direct skin contact with water. The most important water based disease, schistosomiasis, is dependent on Bulinid snails as the main secondary host. Another water based disease, guinea-worm-infection, is transmitted by ingestion of water containing the microscopic crustacean secondary host of the disease (Cyclops spp.). The disease organism leaves the secondary host once it is inside the primary host, the human body.

> Water related diseases are transmitted by insect vectors that breed in or around water. Mosquitoes, tsetse flies (Glossina species) and Simulium species are the most important vectors of water-related diseases; they carry a wide range of infections including malaria, sleeping The diseases sickness, onchocerciasis and viral diseases. are transmitted when the insect bites on infected human host followed by an uninfected human.

> > Continued.

2.

a

0

0

0

1 13.

:

÷ ...

27.

· . . .

(. S. 1

ξ

· · · ·

2 1 2

• :

: .•

e ital A

الا الجار العالم الي العالي الما المحمد المالية العالي ال

200 123

131 -

•

• • • • •

2....

π. 1. č.

and the second s

1913 St. 19

ಲ ಕಾರ್ಮನ್ ಸಿರಿಗೆ ಸಿ

a state and the

್ದು ಭಾಷ ಶರ್

· · _

50 G.C •

. .

.

1 i i

s indiga ve lav.

- NE LUG i a sector

In contrast to the other types of water related disease, the transmission of water washed disease is reduced, not aided, by water. This group includes diseases where the level of infection may be reduced by provision of more abundant or more accessible water supplies. The diseases are transmitted from one person to another when personal hygiene is poor due to lack of adequate water supplies. The most important water washed diseases are diarrhoeas transmitted by a faecal-oral route; others include skin ulcers, scabies, skin fungus infections and trachoma.

All of the disease types described above may be associated with irrigated agricultural development; it is generally held that improved water supplies associated with reservoirs lead to reductions in water borne and water washed infections, but may lead to increases in the other types of water related disease.

1.2.2 Other Environmental Health Impacts

والمرابع المعادية المحمولية والمعارية والمحمد والمحمول والمرابع المرابعة

Ge.

In addition to effects related to infective disease, water resource developments can also have other environmental health impacts. For example surface water may be contaminated by chemical substances either intentionally added to water (e.g. to control pests) or resulting from run-off or upstream pollution. This may result in toxic effects in humans using the water for drinking, cooking or washing.

Another well-known effect of irrigation developments which can have an impact upon health is the increase in salt levels of ground and surface water downstream of a development. This may affect the quality of water subsequently abstracted for drinking and other uses. Control of excess salt levels within an irrigated agricultural area is generally achieved by applying water in excess of that required by crops. This process encourages leaching of soluble salts (chlorides, sulphates and carbonates) from the root zone into the ground water flow, and hence into the downstream surface water flow (the irrigation return flow). Irrigation return flow always contains more salts than the original water supplied for irrigation and thus degrades the quality of the downstream water system to which it is returned. If the water is reused several times for irrigation, salt-levels will increase with each use.

High levels of salts in drinking water may make the water unpalatable and unsuitable for drinking use, leading to a range of direct and indirect health impacts through shortage of suitable drinking water. Toxic chemical effects may also occur more indirectly, for example Genu Valgum is a disease of bone deformation related to copper deficiency. The deficiency arises through a sequence of effects:

- a water resource development raises the water table, this causes increased alkalinity in soil;
- o in more alkaline soils certain plants increase their uptake of molybdenum and when eaten by man this causes increased excretion of copper.
- the resulting deficiency of copper then leads to bone deformation.

*

8

31

.

Health effects may also occur through psychological disturbances resulting from changing lifestyles, through accidents at work, from dangerous plants and animals and from criminal injuries caused by community stress in construction areas. In general, these risks to health are small compared with the risks of infective disease. We therefore concentrate in this report on the problems of infective disease.

1.2.3 The Need for Environmental Health Impact Assessment

As the area of irrigated land and the number of major water related developments have increased, their potential for adverse environmental health effects has been magnified. The current area of irrigated agricultural land is over 90 million hectares in the developing countries alone, and is increasing rapidly.

The potential for environmental adverse health effects from water related developments has been illustrated by the experience of numerous major projects. In Annex 1 a number of case histories of such projects are briefly described. Table 1.2(b) summarises the effects described in these case histories.

It is thus apparent that irrigated agricultural developments, which are often specifically designed to improve human health and welfare, may have effects which achieve the opposite of their desired aim. As the case histories illustrate, such effects have only rarely been investigated and mitigating measures proposed, before a project is undertaken. In order to prevent such unfortunate side-effects in future development projects, it is essential that potential impacts of projects are examined at an early stage in project design.

1.3 EIA, HIA and Environmental Health Impact Assessment

In this report we concentrate on prediction of the impact of water-related projects, particularly irrigated agricultural developments, upon health.

The process of predicting effects of developments has been most widely used and developed in recent years in relation to the impacts of developments on the environment in general **Environmental Impact Assessment -** (EIA). A wide range of methodologies for carrying out EIA have been developed, and many guidelines produced. Examples of these guidelines and methodologies are given in Annex 2). Many different issues may be considered in EIA; these include both impacts on the physical

ο

(h			

(#s

(**#**)

Date of	EALTH EFFECT OF MAJOR WATER RELATED D		1	Prevalence	
Completion	Project	Health Effects	Pre-project	Post-project	Timescale
1933	Tennessee Valley River Project USA	Increase in Malaria			
1958	Kariba Hydro-electric Power Scheme Zimbabwe	Increase in Schistosomiasis. Sporadic increases in Trypanosomiasis	Low	70% (in children)	in 10 yea
1960	Gezira-Managil Irrigation Scheme Sudan	Increase in Schistosomiasis. Short term increases in Malaria	58	80 %	in 29 yea
1963	Ord River Dam, Northern Australia	Potential increase in Arboviruses			
1965	Soe Cam Ghana	Increase in Onchocerciasis			
1966	Volta Dam Ghana	Increase in Schistosomiasis	3%	70 •	in 2 year
1968	Sugar Estate Irrigation Tanzania	Increase in Schistosomiasis	Low	85% (in fieldworkers)	in Tyear
1969	Kainji Dam Nigeria	Increase in Schistosomiasis	Low	30 N 70 N	in † year in 3 year
1969	Aswan High Dam Egypt/Sudan	Increase in Schistosomiasis	10 %	c 100%	
1970	Ubolratana Dam Complex Thailand	Increase in Intenstinal Parasitic Infections: - Helminths - Protopaa Increase in Opisthorchiasis		52-80% 9-20% 27-70%	
1970	Kisuma Rice Irrigation Scheme Kenya	Increase in Malaria. Increase in Arbovirus infections (e.g. Onyongyong Fever)			
1970	Negerjuneseger Dam India	Introduction and increase in Genu Valgum (bone disease)			
1974	Guayama, Quajatace and Lajaa Valley Water Development Schemes Puerto Rico	Increase in Schistosomiasis	1		
1974	Lesotho Water Supply Improvements Southern Africa	No effects on the prevalence of faecal-oral or skin diseases			
1974	El Bir and Poum Gleita Reservoir Schemes Meuritania	Potential increase in Schistosomiasis			
1975	Tana River Basin, Kano Plains, Yala Swamp and Taveta Irrigation Schemes Kenya	Potential increase in Schistosomiasis			
1978	Malumfashi Agricultural Development Project, Nigeria	Increase in Schistosomiasis	Low	65% (males 15-20 years)	in 1 year
1978	Srinagarind (Chao Nen) Dam Thailand	Increase in Maleria	161	258	in 5 year:
1979	Gambia Estuary Barrage Gambia	Potential increase in Schistosomiasis, Malaria, Filariasis and Enteric diseases Possible introduction in Trypenosomiasis			
1980	St. Lucia Mater Supply Improvements St. Lucia, Caribbean	Reduction in Schistosomiasis	Infections red 78% by chemot 55% by mollus 50% from impr	herapy cicides	

5.

environment (air and water quality, landscape, ecology, soils) and uses of that environment (for agriculture, forestry etc.), and impacts on the human and social environment (health, economic welfare, social systems etc.). Assessment of potential health impacts may thus form part of the wider project impact assessment of an EIA.

In general, however, EIA's have tended to give little emphasis to health impacts; they have concentrated instead on prediction of nuisance impacts and impacts on ecology and natural resources. This volume therefore emphasises the particular problems encountered in predicting effects on health.

In contrast to EIA, Health Impact Assessment (HIA) aims to predict the direct effects of a development upon human health, in terms of increase morbidity or mortality. There are two main reasons why such an approach is difficult to apply in practice. Firstly, it is almost impossible, given the uncertainty of prediction, to derive precise figures for changes in morbidity or mortality arising from a development. Many different factors, both related and unrelated to the development, will play a part in determining future morbidity and mortality levels - so that any precise figures produced will be subject to a high level of uncertainty. Secondly, given this level of uncertainty, such figures are likely to be highly controversial, and political sensitivity may prevent their publication outside of confidential internal documents.

In response to the lack of emphasis of conventional EIA on health issues and the problems inherent in HIA, the concept of **Environmental Health Impact Assessment (EHIA)** has been developed. This approach aims to predict and assess the impacts of a development on environmental parameters which have a strong significance for health that is, environmental health factors. These include, for example, increases in levels of malariacarrying mosquito populations, increased contact between man and parasitic schistosomes etc. By predicting future changes in environmental health factors, it is possible to indicate the potential changes in health which may be caused by a development. These indications may then be used by local health experts, in conjunction with other considerations, to assess future changes in morbidity and mortality.

1.4 The Layout and Content of the Report

This report provides outline guidance, based on past experience, on how environmental health impact assessment may be carried out. The report is organised in 4 main chapters, with additional background information provided in the form of annexes to the report.

(7)

1

6.

EHIA involves four basic stages:

<u>نام (</u>

(p),

(5)

· C .:

- o identifying potential impacts;
- o predicting the magnitude of impacts;
- o proposing mitigating measures;
- o **organisation and presentation** of information for the decision maker.

The aim of the report is to provide guidelines on how to carry out each of these stages.

In Chapter 2 we give guidance on identification of impacts on the environment, Chapter 3 focusses on prediction, and in particular on prediction of environmental health impacts, Chapter 4 focusses on mitigation of health impacts, whilst Chapter 5 discusses the organisation and presentation of information for the decision maker, that is, the individual or agency who must take this information into account in deciding whether the development should proceed.

The guidance developed in these chapters is based on an examination of numerous guidelines on EIA and on experience of application of the procedures and approaches recommended therein. A review of these guidelines is presented in Annex 2.

It may also be noted that an additional and important stage of EHIA is the monitoring of effects which actually occur after implementation, and a comparison of these with the effects predicted. This will form a basis for subsequent refinement of mitigation measures and of improvement in our ability to predict for future developments.

Di stast 1	Pathogan 2	Vector and Transmission J	Water Association 4	Severity 5	Chronicity 6	Notes 7
			(a) Bacteria	·····		
Becillary dysestery	Shigella spp	Transmitted by faecal-oral route	Water-washed or waterborne	***		
Sacterial esteritia	Salmonella spp Other becteria	Transmitted by faecal-oral route Nam man or animal man	Hater-washed or waterborne	↔		•
Cholera	Vibrio cholerae	Transmitted by faecal-oral routs	Water-washed or waterborne	***		Not established in Australis, New Zesland, Pacific Islands, of the Americas
Leproey	Mycobacterium leprae	Stin to skin contact	His Ler-va stied	**	••	Epidemiology still uncertain - 10,000 new cases reported annually in Americas
Tularamia	Brucella tularensis	Focus of infection is among rodents. Transmitted to man by ingesting water contaminated by rodent facess or corpses, or by eating infected rodents or by bites from ticks. flies or mos- quitoes. Also common in rabbits	sometimes spread by vacar-breading	**		Mainly in Morth America, Dirope. USSR and Japan
Typhoid, paratyphoid	Salmonella spp	Transmitted by faecal-oral route	Mater-washed or waterborne	***		
			(b) Viral			
Danigue	Dengus virus	Transmitted by the mosquito Aedes aegypti	Andes anypti brends in water	• ••		
Tellow fever	Yellow fever virus	Transmitted by moaquitoes, Aedes spp. Kaamagous spp Kan soaquito soaquito man	Mosquitoes breed in veter	•••		Not reported from Asia or Australia
Okher arboviral diseases	Arbowirunes causing various haemorrhagid and enceph- alitic diseases	Transmitted by moquitoes of many species from many birds and emissis to man or, is some cases (eg. o'nyong) from man to man	Mosquitoes breed in water	• ••		
Infectious hepatitis	Hepatitis Virus	Virus transmitted by faecal-oral route	Nater-washed or waterborne	**	•	Epidemiology in doubt
			(C) Protozoal			
Amoubincis of Amoubic dynamicry	în tanosba hi szol yelca	Cysts transmitted by faccal-oral route. Found in rats. monkeys, dogs and pigs but infection is mainly ann man	Mater-washed and possibly water- borne. Cysts can live in salt water for 12 days. Killed by heating to 50°C for 5 min.	•	-	Coes not occur epidemically
Balantid <u>ia</u> gia	Balantidium coli	Cysts transmitted by faccal-oral route. Found in rate, monkeys and pigs. Often pig man	Veter-weehed and veterborne	+ Often no symptoms apparent		Epidemics reported in Brazil and Georgia, USSR
Glardiants	Glardi intestinalis	Cysts transmitted by faecal-oral route	Nater-washed and waterborne	•	•	Zpidomic from water supply reported in Colorado
Mularia	Plasmodium spp	Anopheles mosquito. Nan mosquito man. Occasion- ally in Africa, chimpenzee mosquito man	Anopheles breed In weter	***	***	363,000,000 people living in malarious areas that do not yet have a control program. 464,000,000 are protected by some measures

-

Continued.

(**h**)

(#)

124

(_e)

Discase 1	Pathogen 2	Vector and Transmission 3	Water Association 4	Severity 5	Chronicity 6	Notes 7
frypsboso- liasis	Gambian sleeping sick- ness due to T. gambiense	Glossina spp., the riverine tsetse fly. Man fly man or also in Congo, domestic pig fly man	Flies live and bite near water	•••	•	In West and Central Africa
	Rhodesian sleeping sick- ness due to T rhodesiense	Glossina spp., the game tsetse fly. Game fly man. In Kenya has become adapted to riverine tsetme fly	If spread by game tsetse fly, has no water association. If spread by riverine tsetse fly, see preceding association	•••	•	in East Africa
	·····		(d) Belminths			
Ascarianis	Nematode Ascaris lumbricoides	Ova transmitted by faecal-oral routs. Ascaris suum may be transmitted from pigs to man	Water-washed and possibly water- borne	*	•	
Clonorchiasis	Trematode Clonorchis sinensis	Parasite of bite duct of man, dog, cat and other animals. Man aquatic snail fish man. Man infected by eeting infected fish. Man infected by eating infected crab or crayfish	Parasite depends on two aquatic hosts to complete its life cycle	**	**	19,000,000 people infected in China, Japan, Indochina, Taiwan and Korea. Promoted by raw fish eating and fish culture in ponds
Diphyllo- Dothriasis	Cestode Diphyllo- bothrium latum	Man aquatic crustacean figh man. Man infected by eating infected fish	Parasite depends on two aquatic hosts to complete its life cycle	Often no Symptoms apparent		Common in many parts of Europe. Also found in North America, USSR, Japan, Australia and parts of Africa and South America
Pasciolopsis- sis	Trenatode Fasciolopsis buski	Pig aquatic smail water plant pig. Man infected by eating contamin- ated water plant	Parasite depends on an aquatic smail and an aquatic plant to complete life cycle	•	٠	10,000,000 people infacted in Southeast Agia and China
Filariosos	Infection by certain nematodes (filariae)	Transmission from man to san by sany different mos- quitoes and fliss	Spread by water- breeding mos- quitoes and flies	***	**	Filariasis occurs in some form throughout the tropics. 200,000,000 infected by the filaria Wuchereria bancrofti and Brugia malayi. Urban varieties transmitted by Culex fatigans are increasing due to poor sanitation in growing tropical cities providing more breeding sites
Guines with	Nematode Dracunculus medinensis	Cyclops spp are intermediate hosts. Man cyclops man. Reinfection of humans is oral	Cyclops lives in water. Cyclops killed by heat or adding potash. perchloron, or barbel fish to infected waters	⊷	••	Particularly common in parts of West Africa
Onchocerciasis (River blind- ness)		Simulium spp the black fly. Man fly man	Simulium breed . in water	. ••	••	Mainly found in West and Central Africa and Central America - 10% of the 10,000,000 inhabitants of the Volta River basin are infected and 7% are "economically blind"
Paragoni- miasis	Trematode paragonimus spp	Pig (or other animal) Aquatic snail crab or crayfiah pig	Parasite depends on two aquatic hosts to complete life cycle	•	٠	East Asia and West Africa

Continued.

1000.00	Pathogen	Vector and Transmission	Water Association	Severity	Chronicity	Notes
1	2	3	4	5	6	7
Schisto co- giasis	Tresstode Schistosome spp	Aquatic snails are intermediate hosts. Schistosome eqgs are passed in urine or facces. Snails become infected and later humans are infect- ed through the skin	Infection depends on akin contact with polluted water. Snails die abowe 39°C and are esten by ducks and other snails. Snails killed by solluscicides	++	**	Perhape 200,000,000 infected
			(e) Spirochaetes			
Leptospirosis	Leptospira spp	Focus in wild and domestic enisels. Leptospires shed in enisel urine and infect sen through skin, nese, mouth or eyes	Leptospires can survive well in nature in warm conditions and neutral pH. Mater-washed or waterborne	-		
Louise-borne Loviez	Borrelia spp	Transmitted by the louse Pediculus humanus. Man louse man	Cleanliness of body and clothing prevents infest- ation. Therefore a water-washed disease			
1.000	Trepoblika pertenue	Skin to skin contact	Weter-vested	+	**	
			(f) Pangal			
Tines of Tinyuncu	Trichophyton concentricum	Stin to skin contact	Water-vashed	٠		Very common in Australasia and Pacific
			(g) Hiscellansous			······································
Conjunctiviti Trachome	s Infection of the conjunctive	Common in com- ditions of poor hygiene, samitation and nutrition	Vater-weshed	••	••	¹ /6 of world's population auffer from Trachoma
Gastroaster- itis (Diar- rosai dissan)	Enteric Infection by becterial of viral agent	Common in con- ditions of poor hydrene, sanitation and nutrition. Probably faccal- oral transmission	Kator-usshad	•••		A major cause of death among children in tropics. Poorly understood
	Beccerial	Mite is Sarcoptes scabiei. Mite	Mater-weshed	•	•	
Senta Lang	infection of burrow in skin caused by wite	infestations can pass. Nan san or animal san				

4

;

5

ł

2. IDENTIFICATION OF POTENTIAL IMPACTS

2.1 Introduction

۰,

(**\$**)

(1)

64

The first step in EIA, and in environmental health impact assessment, is to identify the possible effects of the proposed development.

Identifying all the possible impacts arising from a development requires a systematic consideration of the way in which the development interacts with the environment to cause environmental change.

2.2 Steps in Identification of Effects

The first step is to identify all the different components involved in the proposed development which may interact with the surrounding environment. In water resource and agricultural irrigation development these components might include some or all of the activities identified in Table 2.2(a).

Table 2.2(a)
A CHECKLIST OF POSSIBLE COMPONENTS OF WATER RESOURCE DEVELOPMENT AND IRRIGATION PROJECTS
Construction Activity e.g temporary access routes and accomplation; - introduction and re-emigration of immigrant workforce; - clearance of vegetation; - noise and dust.
Diversion of existing water courses.
Tunnelling.
Construction of dams.
Inundation of land to create reservoirs.
Operation of spillways.
Operation of hydro-electric power generation.
Construction and operation of irrigation and drainage channels.
Trrigation of land.
Changes in agricultural practices e.g crops; - methods of cultivation; - intensity of cultivation.
Introduction or expansion of fisheries.
Relocation of communities.
Provision of water supply, effluent and waste disposal facilities in new and relocated communities and in temporary communities during construction.
Provision of infrastructure for permanent and temporary communities including: - roads, jetties and other transport facilities; social services; - utilities.
Water resource management measures including: - level control; - distribution of irrigation supplies.
Maintenance measures including: - pest control; - channel clearance.
Nessures for health protection: - of construction workers; - of residents,

The second step must then be:

o to identify potential impacts resulting from each component of the development.

This requires an examination of the proposed development in relation to the present ecological, physical, and human environment:

o What are the conditions in the present environment?

e.

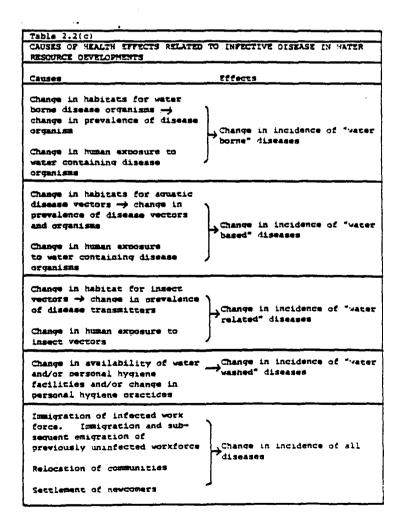
÷.

ĝ,

o Are there any features in or uses of the present environment which may be particularly susceptible to change?

A checklist of possible health impacts of water resource developments and irrigation projects is given in Table 2.2(b). It is presented in the form of a series of issue questions.

In Table 2.2(c) the environmental changes which may give rise to water associated disease impacts are listed.



A CHECKLIST FOR POTENTIAL HEALTH IMPACTS OF WATER RESOURCE DEVELOPMENTS AND IRRIGATION PROJECTS ۸. DIRECT IMPACTS ON PEOPLE IN THE PROJECT AREA: • Will new diseases or new strains of the disease be introduced by immigrations of construction workers or new sattlers? Will these affect new sattlers or residents or both? • Will relocated communities be exposed to diseases to which they have little or no immunity? Will new settlers be exposed to locally endemic diseases to which they have little or no immunity? Will food, waste or water cycles aggravate sanitation and disease problems? ۰ Will housing and samitary facilities become overburdened, misused or not used at all, leading to conditions conducive to increases in water washed diseases and spread of communicable diseases by the faecal-oral route? • Will soil and water be contaminated by excreta, facilitating spread of communicable disease? • Will introduction of migrant workers cause increases in venereal disease among workers and subsequently residents. Will new settlers and relocated communities be exposed to physical, social and cultural changes leading to psychological strains and traumas? These may include changes in lifestyles and employment. ٥ Will changes in food supplies lead to possibilities of melnutrition, nutritional deficiencies or toxic effects? 0 These effects may occur because of: introduction of Western-style convencience foods; changes in staple foods - possibly using unfamiliar toxic plants as substitutes for usual foods; contamination of soil or agricultural water supplies with toxic substances; reduced productivity of soils caused by hydrological changes (waterlogging, etc.), mineralisation or pollution of ground and surface waters; reduced productivity of fisheries caused by hydrological changes or water pollution; change in availability of trace metals in soils caused by hydrological changes (lowering or raising of water table etc.). Will effluents and emissions, or substances released intentionally into the environment (e.g. posticides) pollute 0 air or water or soil presenting a threat to human health? ~ Will irrigation of fields increase opportunities for human contact with water borns, water based and water related disease? Will traffic in the area, and therefore road accidents, increase as a result of the development? • Will new industries and similar activities attracted to the area by growth, result in pollution of air, soil or water or noise, with subsequent impacts on human health? INDINGET INPACTS THROUGH EXVECTS ON DISEASE VACTORS: 8. will new vectors be introduced into the area from upstream as a result of hydrological changes? Will new vectors be introduced into the area on vehicles, animals, transplanted plants, soil, etc.? Will existing vectors be infected or reinfected by contact with infected humans coming into the area? will the provalence and distribution of wristing infected vectors he changed by changes in the availability of suitable habitats for breeding and survival? These changes may result from hydrological changes (where valuations, temperature, depth, standing water, etc.), morphological changes (bank slopes, cover, etc.), climate changes (rainfall, humidity) and biological changes (vegetation, predators, etc.). They may affect presently infected or uninfected areas. c. DIRECT INPACTS ON WORKER Will migrant workers be exposed to locally endemic diseases to which they have little or no immunity? ۰ Will migrant workers be exposed to psychological strains and traumas from changes in living and working conditions? ۰ Will workers be exposed to physical threats to their safety (injuries, deaths) or chemical and physical hezards to health (toxic substances, moise, vibration, radiation, high pressures, etc.)? Will workmen be particularly exposed to contact with water and thus with water associated disease during their work? • Will workmen be exposed to dangerous animals during their work (snakes, scorpions, etc.)? • Will adequate supplies of food be provided to prevent salnutrition and minimize spread of disease (e.g. by use of itinerant food vendors)? 0 INPACT OF HEALTH SERVICES: ٥. will health and other social services be overburdened with consequent effects on health of residents and workers?

Source: various publications including

Table 2.2(b)

15

10

64

World Bank; "Environmental, Health and Human Ecologic Considerations in Economic Development Projucts". World Bank: Sources: Various publications including Washington, 1974. (New edition in press). 2.3 Key Points in Identification of Impacts

In identifying potential impacts the following points should be remembered:

- o Effects can be beneficial as well as adverse.
- Effects are not restricted to the immediate interaction
 between an activity and the environment; these primary
 effects may themselves be the cause of secondary and
 higher order effects.

ø.

÷.

Ge)

- Effects may be reversible or irreversible, repairable or * irreparable.
- Effects can occur over the short and the long term, they may be temporary or continuous, and they may increase or decrease with time.
- Effects can be local, regional, mational or global in scale.
- Accidental effects should be included; an activity may give rise to effects from unusual, unexpected or emergency situations; natural events in the surrounding environment (floods, etc.) may also cause the activity to lead to exceptional effects.
- An activity may stimulate other developments which may have effects on the environment and health; these indirect effects must also be considered as consequences of the proposed activity.
- o An activity may establish a precedent for further development which may ultimately result in a much greater effect on the environment and health.
- o There will be changes in the environment and health even if the proposed activity is not implemented; these should be taken into account in the assessment to provide a "moving baseline" for comparison.

14.

3. PREDICTION OF IMPACTS ON ENVIRONMENTAL HEALTH

3.1 Introduction

; **b**,

(6)

رج.

3.1.1 Aims of Prediction

The second step in EHIA is to predict the magnitude of the impacts identified.

The aim of prediction is to provide information about the nature and extent of impacts resulting from a development project to describe how different environmental health factors will change as a result of implementation.

This information on the magnitude of effects will be used to compare the proposed development against the alternative of taking no action and against other alternative development proposals to see which will have the least impact. Prediction also enables the efficacy of different mitigating measures to be compared.

3.1.2 The Process of Prediction

The process of prediction in EHIA is often gradual. At first very simple approximate predictions are made to find out whether effects are likely to be important. Later, more comprehensive predictions may be needed to give fuller information on important effects and to enable a proper definition of appropriate mitigating measures.

In order to predict impacts it will be necessary:

- to describe the present state of the physical,
 biological and human environment, using available data
 or by surveys and monitoring;
- o and to predict how the physical, biological and human environment will change, and how these changes will affect environmental health factors.

This information may then be used by local experts:

o to predict future incidence of disease in man (HIA).

In Table 3.1(a) we indicate the steps in prediction of changes in incidence of water borne, water based and water related disease.

```
Table 3.1(a)
STEPS IN PREDICTING HEALTH EFFECTS RELATED TO DISEASE IN WATER
RESOURCE DEVELOPMENTS
1. Obtaining
                   Description of
                                             Description of
                   present state of
                                             present state of
   baseline
   information
                   the environment
                                             human health and
    (Baseline)
                   (Step 1, see 3.2)
                                             exposure to disease
    Survey
2. Predicting
                   Prediction of how
                                             Prediction of how
   future
                   the environment will
                                             human exposure to
                                             disease will change
   changes
                   change following the
    (EHIA)
                   development
                                             following the
                    (Steps 2A & 2B See
                                             development
                    3.3)
                                             (Step 3, see 3.4
3. Predicting
                              Prediction of change in
    future
                              number of cases of disease,
    incidence
                              and change in individual
    of disease
                              risk of disease, following
    (HIA)
                              the development
```

The variables used to describe the state of the environment and to measure the impact will depend on the nature of the impact in question. They may be qualitative or quantitative variables describing the ultimate impact (e.g. incidence of human infection), or describing intermediate changes in environmental health factors leading to the effect (e.g. area of vector habitat, population of vectors, level of human contact with infected water).

3.1.3 Methods of Prediction

Certain environmental changes can be modelled using formal methods such as mathematical or physical simulation, and experimental techniques in the laboratory and the field. But formal prediction of health impacts is often difficult because of our lack of understanding and the large degree of uncertainty attached to attempts to simulate processes of transmission of disease. Only through use of expert judgement based on detailed information about the existing disease levels in the project area, existing social conditions and experience from similar projects elsewhere, can some indication of likely changes in disease incidence be given.

đ

\$

Guidance on the methods that are available for each of the stages in prediction identified in Table 3.1(a) is given in the following sections.

3.2 Step 1: Obtaining Baseline Information

3.2.1 Baseline Information Required

18

6

....

6

Baseline information relevant to environmental health has two components:

- o information on the existing environment; and
- o information on existing human health and exposure to disease.

Baseline information on the existing environment is needed to identify the important physical, biological and environmental factors determining disease levels in an area. This may include information on:

- o transmission pathways for existing disease problems;
- o specific vector species (of mosquito, snail, bird etc.) responsible for the transmission of diseases;
- o data on vector and disease organism habitats, for example preferred breeding and feeding sites, limiting factors, e.g. existence of a dry season, water level fluctuations;
- vector and disease organism life-cycles, breeding periods, periods of maximum disease transmission

Information is also needed to identify the pathways by which people are exposed to disease, for example:

- the size, location and characteristics of the existing human population, particularly the degree of contact with water, sanitation arrangements, and eating habits;
- current health problems; prevalent diseases and immunities in the local population and in migrant and incoming settlers, levels of infection, degree of resistance of the population, any fluctuations in disease with seasonality etc.

Table 3.2(a) gives a checklist of baseline information on the environment and human health which may be relevant to prediction of health effects.

ICXL.	IST OF POTE	NTTALLY RELEVANT INFORMATION ON THE ENVIRONMENT AND HIMAN HEALTH
	New Low	meisting information on the environment and human health and related subjects
	{a}	Epidemiology: morbidity and mortality rates, emegraphical distribution, vector ecology.
	(B)	Health and Bedical services: facilities, staff, special projects and programmes: degree of development, capacity and coverage.
	(e)	Human population and its characteristics: Agricultural, migrant, nomenic, etc., occulation growth, importance of migratory movement, displacement within the project area.
	(4)	Cattle: numbers and accompand incortance, prevalent disease.
	(e)	Community and housing matterns: locations, design, construction materials.
	(8)	Weter supply, excrete and waste discovel facilities.
	(g)	Climatic metterne: temperature, rainfall, humility, wind, etc.
	(h)	Mater: surface water and groundwater, quality, pollution, abundance and smaganal variation, floods and droughts, seasonal variation in temperature.
	(1)	Soil: physical and chemical characteristics, including permeanility, stability, sait content, acc.
	())	Matural and cultivated aquatic and land repetations domestic and wild animals.
	(k)	Economy: national and local, sources and levels of income.
	ω_{1}	Topographical mame: contour lines, roads, villages, etc., of the region and the vararshed, design plans of proposed project, etc.
•		ut surveys to check existing information or fill in game in knowledger requires espensment and ion of basic data by specialists
	(4)	Detailed midemiology of sajor existing diseases and biology and acology of principal vectors.
	(b)	Realth and medical services, disease and vector control programmes and activities, evaluation of effectiveness and resources.
	(a)	Roman and cattle movement: migracory currents, their origin and onthe.
	(4)	Samilation: actual and motential sources of water summity, investidation of groundwater sources, actual and potential sources and routes of mollution, practices involving water contact, and methods of excrete disposal, cattle vetering and menure disposal.
	(•)	Existing and proposed agricultural crops and practices: irrigation methods, suitable crops, rotation is cultivation and irrigation, use of pasticides and fertilizers, their kind and amount,
	(1)	Local economy: present status and prospects for future development.
	(g)	Sociocultural metterns: present level and possible disturbance produced by the project.
	(h)	Engineering and operational reconneiseance and appeing for ecological, hydrological and geological or soil studies.
	(1)	Contact with arempies operating in the project area, their type of activities and possibility of assistance and coordination.

e.

\$

.

. .

· ·

.

.

.

In order to provide accurate information for prediction of environmental health impacts, it is necessary for information obtained about the environment to be site-specific. Information obtained in one area cannot be assumed to apply equally to a different, although superficially similar, area.

For example, fluctuation of water levels has been found to discourage breeding of Anopheles quadrimaculatus, and thus outbreaks of malaria, in the Tennessee Valley, USA. However, the species of anopheles which is the main vector of malaria in the Volta area, A. gambiae is favoured by fluctuations in water levels as it prefers to breed in shallow sunlit puddles. Similarly, different species of Bulinid snails have different habitat requirement, so that it is particularly important to know which species is the main secondary host for schistosomiasis within a particular geographical area.

A checklist of points to consider in obtaining baseline information is given in Figure 3.2(b)

Table 3.	2(b)
CHECKLIS	T OF QUESTIONS ON OBTAINING BASELINE INFORMATION
0	What are the major health problems current in the population, what is the level of infection and degree of resistance?
0	What are the environmental transmission pathways for existing diseases?
0	What habitats are important for breeding and feeding of disease organisms and vectors?
0	What are the life-cycles of important disease organisms and vectors?
0	What are the numbers, locations and characteristics of existing populations?
0	What existing information is available on local environmental and social conditions?
o	What time-period and geographical coverage are necessary for a survey of existing conditions to encompass important temporal and spatial variations?

۴.

(42)

ر ا

(1)

3.2.2 Methods of obtaining Baseline Information

0

0

The first stage in obtaining baseline information is to establish what information on the existing environment may already be available: from local or national government statistics on population and health, or from previous environmental and ecological studies of the area.

In many cases it will be necessary to collect entirely new information on an area. This may require:

- detailed fieldwork to establish which species of vector are present in the area;
- o vector population sampling to establish which particular species are the main transmitters of disease;
- o field observation over a period of time, to establish the life-cycle, habitats and limiting factors for the vector species identified;
 - surveys of existing health problems, which may include medical examination of a sample of the local population over a period of time to establish levels of infection, resistance to disease and disease variations with time. (The sample of population examined should cover a range of ages, occupations and locations within the area);
 - detailed observation of current social habits, in particular detailed examination of sanitation, and of human contacts with water to establish current transmission routes.

A comprehensive survey programme for an area may require input from a range of specialists, including medical specialists, environmental health specialists, ecologists and biologists, over a period of time sufficient to encompass seasonal variations in habitats and life-cycles.

A survey programme must be designed specifically for each different location, taking account of local conditions and amount of information already available.

3.3 Step 2: Predicting Future Changes in Environmental Health Factors

3.3.1 Information Required on Future Changes in the Environment

Surveys of the existing environment, as described in 3.2, provide information about the environmental health factors which are important in disease transmission. The next step in the prediction process is to ascertain how the environmental health factors identified as important will change following implementation of a proposed development.

This consists of two stages:

. 👟

1

- Step 2A: Predicting changes to environment and habitat factors favouring disease transmission
- Step 2B: Predicting effects of changes in these factors on disease vectors

In order to do this the following information may be required, on:

- o the nature of the completed irrigated agriculture development, for example the configuration of the channels, spillways, storage ponds etc, steepness of banks, materials to be used for construction;
- o the construction phase of the project can also be important, for example construction of access roads, temporary accommodation for construction workers;
- o operation of the system: frequency of inundation,
 maintenance of water levels, use of chemicals, etc.

3.3.2 Step 2A: Predicting Changes to Environmental and Habitat Factors

The first stage is to see how the development will cause changes to physical habitats for disease vectors and organisms, for example:

- effects of the irrigation system upon hydrology, levels and velocity of water flow, rates of seepage from the system, amounts, location and seasonality of standing water (including temporary puddles), existence of wave action;
- o effects of the irrigation system on water quality and water temperature;
- o whether currently vegetated areas be flooded, and if so whether vegetation will be submerged or cleared prior to flooding;
- availability of water supplies and/or personal hygiene facilities within the scheme;

- effects of irrigation system structure, hydrology and water quality on amounts and types of vegetation both within and surrounding the water channels;
- o effects of irrigation system maintenance (e.g. weeding, clearing) on aquatic vegetation and channel bank vegetation.

1

÷.

ي.

4

Table 3.3(a) gives examples of changes to environmental and habitat factors which may have important environmental health effects.

Table 3.3(a)		
ENVIRONMENTAL	FACTORS FAVOURING I	NCREASED DISEASE TRANSMISSION
Vector	Disease	Environmental and Habitat Habitat Factors Favouring Increased Disease Transmission
Simulium sp.	Onchocerciasis	Fast-flowing, well aerated streams (flow speed 0.7-1.2 m/s)
Bulinid and other aquatic snails	Schistosomiasis	Slow flowing water, increased aquatic vegetation, existence of shallow banks around water bodies
Anopheles sp.	Malaria and arboviruses	Varies greatly with species, but in general favoured by increased vegetation at water body margins, continuous inundation of fields of irrigated crops, overgrown irrigation channels
Culex sp.	Filariasis and arboviruses	Existence of faecal polluted waters in vicinity of human settlements
Mansonia sp.	Filariasis	Presence of roots and leaves of aquatic plants to provide anchorage

0

3.3.3 Methods of Predicting Changes to Environment and Habitat Factors

Basic information on the nature of irrigated agricultural developments, such as channel configuration, construction materials, bank steepness etc is generally included in plans for the proposed developments. Such plans should also include data on the operation of the proposed system - water levels and velocity, presence of standing water and any proposals for water supply and sanitation.

Accurate information on system failures, for example water leaks and seepage, may be less readily available, but it may be possible to infer likely failure rates from experience with similar projects elsewhere. (This information can be of great significance in predicting likely effects on the environment, as seepage can lead to the formation of large areas of standing, stagnant water which may act as breeding grounds for disease vectors).

To predict effects of developments on hydrology. A number of formal mathematical methods are available - some have been used in environmental impact assessment. However, the majority of these methods are designed to predict effects of developments on existing water bodies. Predicting effects in new water bodies created by an irrigated agricultural development is more difficult. Some methods are available which may be appropriate for application to particular irrigated agricultural developments.

Formal mathematical methods may also be used to predict effects on water quality. Again, the majority of methods have been designed to predict the effects of new discharges or runoff into an existing water body, and are thus inappropriate to predict effects on water quality in a new irrigation system. However data have been developed which allow the potential organic pollutant load generated by a certain level of population to be calculated. This information can be used to assess effects on water quality due to disposal of human wastes in the irrigation system.

Mathmatical methods may also be available for predicting increased salt levels in downstream flows.

(1)

In each case the advice of experts in hydrology and water quality should be sought to apply prediction methods and to interpret their results.

3.3.4 Step 2B:

Step 2B: Predicting Effects of Changes in Environment and Habitat Factors on Disease Levels

Information on changes in environment and habitat factors is in turn used to predict effects upon disease vectors and organisms, for example:

- o effects of irrigation system structure and hydrology on disease organisms and vector habitats, e.g. feeding and breeding sites; these can be affected, for example, by steepness of channel banks, level or flow of water, presence of standing water, frequency of inundation of fields etc.;
- o effects of changes in vegetation on disease vector feeding and breeding sites (for example, number of shaded areas, amount of food available);
- effects of changes in disease vector and organism
 habitats on organism and vector populations distribution
 and longevity etc.

Table 3.3(b) give examples of ways in which changes to habitats may affect particular disease vectors and organisms.

Table 3.3(b)								
CHANGES TO THE ENVIRONMENT WHICH MAY AFFECT MOSQUITO VECTORS OF								
DISEASE								
Change in environment/habitat	t Effect							
- Simplification of the environment	Allows one species of mosquito to become dominant							
- Increased surface water - Rise in water table - Changes in water flow	More breeding sites available May also affect species composition as different water conditions are preferred by different species							
- Microclimatic changes to give cooler and wetter climate	Allows for increased longevity of mosquitos, increasing the probability of biting humans more than once and thus transferring disease							
- Changes in human settment	May provide additional breeding sites; may allow for increased biting of humans by mosquitos							
Source: Surtees, G.; "Effects of Irrigation on Mosquito Populations and Mosquito-Borne Diseases in Man, with Particular Reference to Rice Field Extension". In Environmental Studies, Vol. 1, p. 35-42, 1970.								

3.3.5 Methods of predicting effects on disease levels

Predicting how changes in the environment will affect disease vectors and organism life cycles is a complex procedure which requires a thorough understanding of the specific vector and environment concerned. It is often not possible to apply information gained with one species of, say, mosquito or aquatic snail to another, or to extrapolate from one environment to another.

The current state of ecological knowledge is generally inadequate for the development of broadly-applicable methods for predicting effects of environmental changes upon particular species with any accuracy. Instead it is usually necessary to make an expert judgement in each particular circumstance, based on as full information as possible about the particular environment and species concerned.

Table 3.3(c) gives an overall check list of points to consider predicting future changes to the environment and man.

Table	1.1(c)
CHECKE	IST FOR PREDICTING FIFTIRE CHANGES TO THE ENVIRONMENT AND MAN
•	What is the nature of the proposed development, what are the different components which make up the development?
•	How will the development be constructed? What temporary structures and movements of people will be required?
o	How will the development be operated? What are the plans for maintenance etc.?
0	How will the development affect local hydrology? What will be the flow velocities, will there be standing water etc.?
a	Will water supply and sewerage systems be incorporated in the development? Will wastes be disposed of into the water?
•	How will the development affect local water quality?
•	How will changes in water quality and hydrology affect aquatic and non-aquatic vegetation?
•	Will planned maintenance affect agustic and non-aquatic vegetation?
0	Will changes in water quality and hydrology affect disease organism and vectot habitats?
0	Will changes in vegetation affect disease organism and vector habitats?
•	Will changes in disease organism and vector habitats affect organism and vector populations, distribution and longevity atc.?
•	Will water within the system have uses other than irrigation, e.g. for drinking, fishing, washing, etc.?
0	Where will human settlements be located in relation to the development?
•	What will be the level of human bodily contact with water?
•	What personal hygiene and eating habits are likely to occur after the development, how will wastes be disposed of, are eating habits likely to be related to disease?
0	Will there be immigration to the area? What are the likely social habits and health status of migrants?

3.4 Step 3: Predicting changes in Human Exposure to Disease

3.4.1 Information required about Changes in Human Exposure

Detailed information is needed on future human activities to assess the extent to which contact between disease vectors and people will occur, thus indicating the importance of disease factors identified.

لا

Human activities may be affected in many ways by irrigated agricultural developments. In addition to changing the lifestyles of people already within the development area - for example by introducing water supplies, or giving opportunities for new forms of agriculture - developments may lead to immigration of new populations to the area.

Such populations may migrate to the development area either during construction - construction workers, their families, and others associated with them - or to take advantage of the new opportunities for agriculture, and perhaps fishing, afforded by the development.

This influx of people may lead to the introduction of diseases not otherwise endemic in the area, and may also be associated with increases in numbers of animals such as dogs and rats which can act as a reservoir for disease. The new population may be less immune to existing disease than the local population, leading to an increase in disease incidence. In addition, the stress of social disruption created by large-scale immigration may lead to a general increase in ill-health.

Information will thus be needed concerning future social patterns and lifestyles to determine the likely human proximity to areas forming habitats for disease vectors and organisms:

- o human use of water following the development; whether water within the irrigation system will be used for washing, drinking, fisheries etc.;
- location of human settlements; whether these will be
 close to water bodies, spillways and in general to
 vector and disease organism breeding and feeding areas;
- levels of bodily contact with water; for example through washing in water and water based recreation, through labour in inundated fields, through maintenance of the irrigation system;
- human personal hygiene and eating habits; how will
 wastes be disposed of, future hygiene practices, eating
 habits related to disease (for example eating raw fish
 or plants which may be infected by parasites;

immigration to the area; how many migrants will settle
 and when, information on social habits and health status
 of potential migrants.

3.4.2 Methods of Predicting Changes in Human Exposure to Disease

Prediction of opportunities for human contact with disease is highly complex, not only because of the need for detailed information on social attitudes and lifestyles, but also because it is likely that the development itself may change these attitudes and lifestyles; for example:

- development of a reservoir may allow fishing to become important in an area. Increased agriculture may attract an entirely new population of farmers to the area, with quite different social preferences;
- an increase in the numbers of people within an area may in itself force changes in lifestyle;
- o the existence of reservoirs and water channels may encourage water based recreation where none existed before.

The number of variables to be considered is very high, and accurate prediction is consequently difficult.

Information about current social preferences and lifestyles within the development area may be obtained from previous research surveys of the area. Some information may already be available from Government social surveys or censuses.

Plans for the development may contain indications of expected or planned targets for migration to the area, though of course these targets may be exceeded or may not be achieved. Experience of other development projects within the region may give some indication of the social changes which may follow major developments.

However it must be remembered that such experience should only be extrapolated from one region to another with great caution. Prediction must take the form of expert judgement based on as full information as possible about the planned development and current social preferences.

3.5 Step 4: Predicting Future Incidence of Disease (HIA)

3.5.1 Information on Future Disease Incidence

Health Impact Assessment (HIA) involves prediction of future levels of disease. Information needed about future incidence of disease may include:

- o information on the level of incidence of a disease;
- o information on the risk of a particular individual contracting a disease.

Changes in disease levels are related to changes in the prevalence of disease organisms or vectors due to environmental changes, and changes in human exposure to disease through social changes and population movements. However disease levels within a particular area will be affected by a wide range of other factors unrelated to the project, which may also change over time.

3.5.2 Methods of Predicting Future Incidence of Disease

Formal methods are not readily available for predicting future incidence of disease. Instead expert judgement is needed to relate information on future changes in the environment and on human exposure to disease to future disease incidence.

This process may be aided by examination of experience with water-related development projects elsewhere, although again extrapolation to different areas and projects must be treated with caution.

Mathematical models of disease patterns do exist for certain water related diseases, notably malaria and schistosomiasis. Most models so far developed are, however, only applicable to existing endemic diseases within a given environment. They cannot account for changes to the environment which will be caused by a development. The relationships used in such models could, in theory, also be used to develop models which could account for environmental change.

One model has been used in relation to water development projects in Dezful, Iran*. The model produced was very simple, and its accuracy in prediction has not been fully assessed as yet. The model is based on regression analysis of data on disease from one particular location only and is highly site-specific. It would require considerable testing and recalibration before it could be usefully applied to different environments and different developments.

In general, assessment of the direct health impacts of a development must be a matter of judgement on the broadest available evidence by experts with experience of local health factors and disease incidence.

*Rosenfield, P.L. and others. "Development and verification of a schistosomiasis transmission model" in American Journal of Tropical Hygiene 26 (3), pp 505-516, 1977.

4. MITIGATING MEASURES

4.1 Introduction

.

In previous sections of the report we have described the types of health effects which may be associated with irrigated agricultural developments, and how such health effects may be predicted. Once the impacts of a development have been predicted the question remains of what should be done to mitigate these potential effects.

Even when all development alternatives have potentially serious environment health effects, the overall benefits to be obtained from the development may outweigh the adverse effects. In that case the introduction of mitigation measures to minimise adverse effects will be essential to ensure the success of the project.

4.2 Choice of Mitigating Measures

In Table 2.2(a) we indicated the various factors which may determine the effects of water related developments upon health, particularly relating to infective diseases. Adverse effects on health may be reduced by measures designed to influence these factors (mitigating measures). The choice of mitigating measures will depend upon:

- o the exact nature of the project concerned; mitigation measures may be specific to certain types of development;
- the stage of development of the project; certain
 mitigation measures are only feasible at particular
 stages, for example in construction or during operation;
- o local climate and physical conditions (e.g. hydrology, topography);
- o the types of disease organisms and vectors which have been identified as important in causing health effects;
- o the aims of the project; mitigation measures must allow the aims of the project to be achieved within the required time-period;
- o local social, cultural and political factors; these may greatly affect the feasibility of certain types of mitigation measures.

4.3 Types of Mitigating Measures Available

Environmental mitigation measures have been classified by the WHO Expert Committee on Vector Biology and Control into three major groups:

- environmental modification; that is large scale
 alterations to the form of the environment, such as
 clearance of land before a project commences, drainage
 and dewatering of areas around a project;
- environmental manipulation; smaller scale control of the environment during the operational phase using physical, chemical and biological methods;
- modification or manipulation of human behaviour or habitats to reduce man-vector-pathogen contact.

Table 4.3(a) indicates the mitigating measures available within each of these three groups for control of vector-borne disease.

Vector or intermediate host	Diseases transmitted	Environmental modification						Environmental menipulation						Modification or manipulation of human habitation or behaviour				
	· · · · · · · · · · · · · · · · · · ·	Drainage (all types)	Total earth filling	Deepening and filling	Land grading	Velocity alteration	tmpoundmant	Clearing and burning of terrestrial vegetation	Shading or exposure to sunlight	Water level fluctuation	Stuicing for Aushing	Aquatic vegetation control	Salinity regulation	Water supply and sewerage	Screening and bednets	Refuse collection and disposal	Land use restriction	Improved housing
Anopheles mosquitos	Malaria	++	++	++	++	+		+	+	+	+	+	++	+	+	+	+	+
Aquetic sneils	Schistosomiesis	+	+	++	+	+	-	-		+	+	+	+	++	-	-	+	-
Culex and Aedes mosquitos	Fileriesis; viral and other diseases	++	+	+	+	+	-	+	+	+	+	+	+	+	+	+	+	+
Blackflies	Onchocerciasis	-	-	-	-	+	++*	-	-	-	+	-	-	+	-	_	+	-
Houseflies	Infantile diarrhoea	-	-	-	-	-	-	-	-	-	-	-	-	++	+	++	-	+
Tsetse flies	African trypanosomiasis	-	-	-	-	-	-	++	-	-	-	~	-	-	-	-	+	-
Triatomid bugs	Chagas' disease	-	-	-	-	-	-	+	-	-	-	-	-	-	+	-	-	+
Rat fleas	Plague	-	-	-	-	-	-	-	-	<u>+</u>	-	-	-	-	-	++	-	+

Source: World Health Organisation; "Environmental Management for Vector Control: 3rd Report of the WHO Expert Committee". Geneva: WHO, 1980. WHO Technical Report Series No. 649. Table 4.3(b) outlines the mitigation measures used in the case histories, and the degree of success which they achieved in reducing adverse effects on health. All three types of mitigation measures have been used in practice.

The different types of mitigating measures are described in more detail in the following paragraphs, listing the factors which may affect their success or failure and the stage of the project at which they should be used. Section 4.7 reviews the factors to be considered in choice of mitigation measures.

.

4

÷

TABLE 4.1(b) METERATION MEASURES (ISTO IN THE CASE HISTORIES		
Project	Adverse Affect	Mitigation Measure	Success of Mitidation
Aswan High Dam	Increase in Schistoermiasis	None	-
Rainii Cam	Increase in malaris. Some increase in onchoceriasis in certain areas. Increase in	Control programme with sprawing of DOT None	Some reduction but problems with resistance to MT. Initially reduced, but rapid reminfestation by vector.
	schistosd Lasis		
Gezira Trrigation Scheme	Increase in schistosomiesis	Ose of molluscicides on vector	Some success, but problems with choice of molluscicides and method of application
Srinagarind Cas	Increase in malaria	Mone .	•
Gorgol River Irrigation	Increase in achistoacais	None	-
Ord River Dan	Threat of increased arbovirus disease	None	•
Malumfashi Aqricultural Development	Increase in schistosomiasis	None	•
Ubolratane Dam	Intestinal parasites. Righ level of opisthorphiasis. Arbowirus infection (amingitis)	Realth education programme concerning eating habits and semitation	Results from small number of villages where applied indicate success
Volta Gas	Increase in schistosomiasis.	Herbicides for vegetation control to discourage schistosomiasis vectors.	Some success in removing vector habitat, but cleared shoreline lead to increased human bodily contact with water and threat of increased disease
	Increase in selaria.	None	
	Threat of indreased yellow fever transmission	Tone	
Gambia Estuary	Increases in melaria, filariasis, schisto- aomiasis, enteric infection were prodicted	flimination of mail schistosomianis vectors by allowing seline vector intrusion and thial fluctuations in vector isrele vec supported	Project not proceeded with. Dettly due to prejicted adverse effects
Soe Can	Increase in Onchocerciasis	Removal of vector larvae by stiff broshes. Socaving with COT. Measures to reduce witer flow conditions favourable to vector	All methods Achieved some success, but not total eradication
Tanganyika Suqat Estate	Increase in Schistosomiaeis	Mixture of mollusticides application and chemotherapy	Infection reduced by 50%
Na qar)ulaaqar Onn	Genu velque due to elteratione in distary trace elements	Alterations to dist suggested but not implemented	-
Guayama, Guajetaca and Lajas Water Project	Increase in Schistonomiasis	Drainage of waterlogged areas. Use of predator mail for biological control	Orainage efficient in eliminating snails. Biological control chesper and more successful then chemical
St. Lucia Water Supply	High levels of Ochistonomiasis	Mixture of chemocherapy, mollumgidides and prevention of human water contact	Chemotherapy most successful, reducing infection by 78%. Molluscicides reduced infection by 55%. Prevention of contact reduced infection by 50%.
Lemotho Water Supply	Diarrhoes, quetro- enteric and skin diseases	Construction of inproved clean water supplies	Little effect on Aisnases, water was deduced to be of minor importance in trenemission
Kariba Cam	Introduction of Schistoscalasis and trypenasomiasis	Snail control orogramma	No data
Rimmy Trigation	Increase in arbowiruses, malaria. Threat of schieto- empirety	Nitigation of achistosomiasis by programme of mollusdidide use linked to perfect	No increase in schistosomiasis Occurred

4.4 Environmental Modification Measures

4.4.1 What Measures are Available?

634

Environmental modification measures are defined as permanent physical transformations of the environment designed to prevent or eliminate disease effects on human health. They involve large-scale alterations to the environment of the project area, designed to make the environment less favourable for organisms and vectors causing disease. Environmental modification measures include:

- o modification of water body and water course forms to reduce suitable habitats for disease organisms and vectors, for example steepening channel banks to discourage vegetation growth and encouraging high water velocity;
- drainage and de-watering of potentially waterlogged areas, to reduce potential disease organism and vector habitats;
- reduction of seepage from water bodies through improved lining, again reducing potential habitats suitable for disease organisms and vectors;
- clearance of vegetation from areas prior to construction, for example clearance of vegetation from areas which are to be flooded to form reservoirs;
- planting of vegetation less favourable to known disease
 vectors and organisms, or favourable to competing or
 predator species.

4.4.2 When and How Should Environmental Modification Measures be Used?

As environmental modification measures may involve major works, they are best applied at the early stages of project development, where they may be incorporated into project design. Certain measures such as reduction of water seepage are part of good engineering practice, which should be incorporated into all projects.

The scale of environmental modification measures may mean they are only feasible where major health impacts are anticipated. However, in preventing a problem arising, rather than curing effects once they have occurred, they may be highly effective in reducing adverse health effects.

4.5 Environmental Manipulation

0

4.5.1 What Measures are Available?

Environmental manipulation methods are defined as those which produce temporary conditions unfavourable to the transmission of disease. They are smaller-scale alterations to the environment, which are carried out during the operation rather than the construction of a project. Environmental manipulation may involve physical, chemical or biological measures:

- Physical mitigation measures have been widely used in relation to vector-borne diseases such as schistosomiasis, onchocerciasis and malaria control. Examples include scrubbing of vector breeding sites to remove larvae, drainage of areas which have become waterlogged and clearance of vegetation from water channels and banks. Control can also be exercised through regulation of water salinity, flushing of channels and water bodies through sluicing, and manipulation of water levels.
- Chemical mitigation measures have been used for the control of vectors of water-based and water-related diseases. They include spraying snail habitats with molluscicides to reduce schistosomiasis incidence, spraying mosquito breeding sites with DDT to reduce malaria, and adding insecticides to spillways to reduce Simulium populations and thus onchocerciasis levels. Whilst such measures have been used successfully, the potential health effects of chemical contamination of water should always be considered.
 - In theory, biological mitigation measures are available for control of habitats favourable to disease organisms and vectors, through the introduction of competitor or parasitic species. For example, plant species which form a favourable habitat for disease vectors may be controlled by the introduction of a competitor species which will eventually exclude the unwanted plants. Predator species which eat secondary host Bulinid snails (Schistosomiasis) may be introduced to water bodies.

There have been few applications of biological control, mostly on an experimental basis. Lack of knowledge about the long term effects of biological control methods prevents their more widespread application. However, research currently in progress suggests that they may in the future provide effective means of control without the safety hazards associated with use of chemicals.

e.

4.5.2 When and How Should Environmental Manipulation Measures be Used?

Successful use of environmental manipulation measures depends on sound ecological knowledge of disease organisms and vectors. Such measures must be specifically designed for each particular development, organism and environment, but it may be possible to utilise knowledge gained elsewhere:

- Physical manipulation measures may be simple to introduce into water-related developments if they are anticipated in the early stages of development and incorporated into the operation of the project. However, there may be limits on their feasibility related to the size of the project. It will not normally be possible to produce regular fluctuations in the level of large reservoir, nor to ensure that a large number of irrigation channels remain free of weeds. Nevertheless, well designed physical measures may be highly effective in mitigating potential adverse health effects.
 - The degree of success which can be achieved by chemical mitigation measures depends to a great extent on the degree to which chemical control can be efficiently tailored to the characteristics of the disease vector or organism concerned. As the aim of many water-related development projects is to provide a plentiful supply of relatively clean water, it is obviously not possible to add large amounts of toxic substances to water.

In the case of onchocerciasis, chemical control of Simulium species is aided by the feeding efficiency of Simulium larvae: insecticides at very low concentrations are absorbed and accumulated by the larvae. In addition, if insecticides are added to a spillway, the turbulent mixing of the water will distribute the insecticide very thoroughly, and may allow for transport of insecticide, and thus control of Simulium species, for long distances downstream.

Where vectors (e.g. Bulinid snail vectors of schistosomiasis) are clustered at limited sites in a development, control by spraying at those points can be highly effective. However, where the vectors are more widely distributed, chemical control is much less effective and requires far larger amounts of pesticide to be used. The same considerations apply to the use of chemical measures for control of mosquitos.

Biological mitigation measures may in the future become important for long-term control of habitats which promote disease. At present expensive and timeconsuming research is required for their development and this is likely to be justified only in exceptional circumstances.

0

ο

o

4.6 Modification or Manipulation of Human Behaviour or Habitats

4.6.1 What Measures are Available?

Human-based mitigation measures aim to reduce adverse health effects through reduction of human exposure to disease, for example by:

- o reducing contact between humans and infected or otherwise harmful water through such measures as provision of alternative safe water supplies, location of settlements away from main water bodies, or reducing recreational and sanitary use of water bodies by fencing , them or making them appear unattractive;
- o ensuring adequate supplies of water for washing etc. to assist in reduction of water-washed diseases;
- reducing the possibilities for infection by water borne and water based diseases relying on access of human wastes to water for their transmission. Provisions for sewage treatment and disposal (excreta disposal) can prevent such access;
- o reducing the possibilities for transmission of waterrelated diseases by chemotherapy treatment of human carriers so that insect vectors are less likely to become infected when biting humans;
- o reducing unintentional creation of suitable habitats for disease organisms and vectors, for example by ensuring adequate refuse disposal, and controlling man-related animals (such as rats and dogs) which may be important as secondary disease hosts;
- o provision of adequate health care facilities and health monitoring for current residents and migrants.
- 4.6.2 When and How Should Human-Based Mitigation Measures be Used?

The majority of the adverse health effects of water-related developments are associated with poor hygienic conditions. The presence of disease vectors is only a hazard when they are able to come into contact with disease organisms in man - either through biting infected persons or through inadequate disposal of human wastes. By improving health and hygiene, major reductions in adverse health effects can be achieved. In addition, measures such as provision of safe water and excreta disposal may have beneficial effects on the health of the community as a whole.

.

However, the experience of the case-histories indicates that human-based mitigation measures must be applied with care. Often it is necessary to accompany the measures with a programme of health education to stress their relationship to health problems. In certain cases social customs may negate the effect of mitigation measures, for example when residents prefer to use streams for washing clothes, even when piped water supplies are available. In this case human exposure to disease continues, and the mitigating measure is unsuccessful.

Improved sanitation and water supply may be introduced most efficiently into the design stages of a water-related project. At this stage, too, mitigating measures designed to reduce recreational and other human-water contact may be best incorporated.

4.7 Factors to be Considered in Selection of Mitigation Measures

In Section 4.2 we indicated that a number of factors could influence the choice of mitigation measures. Some of these factors, the nature of the development and of the environment, are unique to each development. However, more general guidance can be given on the timing of mitigation measures during the different stages of a development. Table 4.7(a) lists a series of steps to be taken during the design, construction and operation phases of a development, with particular reference to infective diseases.

Prevailing institutional factors, as well as environmental factors, may influence the usefulness of mitigation measures, and should be taken into account. For example sophisticated mitigation measures using heavy and complex machinery, must be compatible with local maintenance and operating skills, supply of spare parts, etc. Other measures may require training programmes (for operators or local residents) or even legislative support (for example concerning location of residential areas). Such requirements must be balanced against availability of resources in choosing mitigation measures.

In Table 4.7(b) we include a checklist of questions which should be considered when selecting mitigation measures.

VITIGATION MEASURES TO BE CONSIDERED AT OUPPERENT STAGES OF & DEVELOPMENT Design Phase Establishment of design criteria to minimise health hazards and to achieve the objectives of the health OFORT AND A 2. Evaluation of preliminary protect designs and alternatives. Establishment of proposed practices of water-system management and their effects on vector habitats. 3. 4. Preliginary design and gotions for canal lining, overcases and other effurnies. 5. Final detailed design of works in the reservoir Shoreline modification and improve (b) Clearance and discosel of trees and brush, of man-made structures and fances Relocation of roads, villages, ometaries, shrines, etc. Discharge structures sized for vater-level regulation and downstream flushing. (1) (a) A., Final detailed design of works in instantion other Equalising reservoirs and night-storage conds, when necessary Canals and Arains (...) (3) Regulating structures, gates, sluiges, etc. and distributing chambers (c) (d) On-farm water us Groundwater use and control (=) 100 Potential for incorporating domestic water supply. 7. Final detailed design of measures and works in communities Selection of sites for new communities distant from water sources (4) Malection of safe, adequate and convenient wher subbly and sewige disposal systems Recreation: provision of safe conds as alternatives to infected water bodies, scorts grounds, etc. Other protective measures, such as house-coreening, surface-water drainage, general sanitation and (3) (c) (4) public laundry installations. Provisions for saintemance activities and their financing. ۹. 9. Environmental management Regulating structures for measurement and control of water discharge and velocity (#) Gates required for rabid drying and flushing of irrigation subsystems Adjustment of water salinity in coastal breaking-sites through the installation and operation of ())) (a) Aujuscement of the state transformer of subsection sollivers by means of automatic signer sollivers safe crossings and bridges over canals and drains transform conduits. (4) (.) (e) 10. ant and simplification of chemical and biological control This parameters Design of dispensers for chemical application attached to or incorporated into regulating structures, metal rains and screens against smalls Access cosds and mathe for surveillance and suraying, clear water lanes and landings for boars. ()) Health minutation of the mulic and development of community participation. 11. Construction Phase meelth protection of the construction labour force. Special facilities for disease control and treatment at the construction site. 2. Adequate housing and sanitary facilities for construction workers and their families. 1. surveillance of infections in imported sandowst and local population. 4. Monitoring, vaccination, treatment of local condulation and elimination and control of endemic diseases, aspecially those with potential for intensification with project operation. 5. Environmental protection, erosion, soillage, sir and water collution, discosal of wastes, seathetic 6. alterations, etc. Inspection to ensure that construction is carried out according to health designs. 7. mealth education of the public and development of community participation. ۹. Operations Phase Allocation of funds, assignment of staff and implementation of disease control program 1. Surveillance, screening and treatment of infected persons. 2. Establishment of practices and schedules for the control of mosquitos, snells, flies, woods, stc. 3. Establishment of practices and schedules for water-level regulation. 4. Maintenance and modernisation of structures and other works. 5. Application of chemical and biological methods for vector and weed control. 6. Orginage of all unter collections around the reservoir. 7. Prevention and correction of excessive seepege. ۹.

1

۰.

9. On-farm water satagement.


Table

- 10. Operation, maintenance, isprovement and development of water supply and sewage disposal systems, general samitation.
- 11. Realth education of the public and development of community participation.
- 12. Evaluation of vector and disease pattern changes, efficacy of control programmes, study and implementation of emendments or alterations to improve results.
- 1]. Preparation of periodic and special reports for information ourposes.

Source: World Health Organisation; "Strironmental Management for Mactor Control; 3rd Report of the WHO Frommt Committee. Genera: WHO, 1940. WHO Technical Report Series No. 449.

CHECK	LIST OF QUESTIONS ON MITIGATION MEASURES
•	Can the design of water body or water course forms be modified to reduce habitats for disease organisms and
	vectors?
0	Can cotentially waterlooged areas be drained or de-watered?
0	Can seepade from vatercourses be reduced by improved lining?
•	Will prior clearance of vegetation aid water quality inprovement?
•	Can selective vegetation planting minimise disease organism and vector habitats?
0	Can water levels be manipulated to control dismase vectors?
•	. Can water quality be controlled through flushing and salinity regulation to control disease vectors and organisms?
•	Can disease vectors be physically removed by flushing, scrubbing or drainage?
0	Can insecticides, molluscicides and bactericides be used to control disease organisms and vectors safely?
•	Can biological control be used to exclude disease vectors through competition and/or reduction of habitat availability?
•	Can disease levels be reduced through provision of safe water supplies for drinking and washing?
0	Can adequate excrete and refuse disposal facilities be provided, both during and after construction?
•	Can human/water contact be reduced through location of settlements, fencing of water bodies, etc.?
0	Can health education for current and future residents aid in reducing accidental creation of disease vector and organism habitats, and in general reducing transmission of disease?
0	Can medical screening and treatment by chemotherapy reduce the possibilities for disease transmission?
•	Will adequate health care monitoring and treatment facilities be available for current, future and temporar residents?

1



5. ORGANISATION AND PRESENTATION OF INFORMATION FOR THE DECISION MAKER

5.1 Introduction

۰,

4

- 5.1.1 An EHIA forms one input into a decision making process in which a choice is made between:
 - o implementing the project as proposed;
 - o designing measures into the proposals to prevent or minimise undesirable effects (mitigating measures);
 - choosing an alternative development to achieve the same basic objectives with less impact on the environment;
 - o or abandoning the project altogether.

In practice the choice between alternatives is usually less clear cut, the ultimate development may be a compromise between a number of options. In many circumstances there are no alternatives except to proceed (with or without mitigation) or to abandon the project.

- 5.1.2 The aim of EHIA is to provide the decision maker with the best possible information on the environmental health effects of alternative courses of action - including the alternative of "no action" - and on the possibilities for mitigation. The decision maker will then weigh the beneficial and adverse effects of the available alternatives against each other and against the other costs and benefits of development, in taking his final decision on whether to allow the project to proceed and in what form.
- 5.1.3 A number of guidelines and methodologies have been developed to advise on this stage in the context of a general Environmental impact Assessment (EIA). We review these in Annex 2, as they may equally be used to present the results of an EHIA. A number of conclusions and recommendations are drawn about the most effective way of communicating the results of EHIA to the decision maker.

The recommended approach requries the team:

- o to identify those impacts which are crucial to the decision;
- o to illustrate how the decision might be affected by different judgements about the relative importance of impacts.

This is therefore a process of organising and presenting the results of the assessment in a way which is most useful to the decision maker.

The recommended approach does not aim to identify "the preferred alternative", but to enable the decision maker to make the best informed decision taking into account all the relevant issues.

5.2 Presentation of Information on Impacts of Alternatives

Information on the impacts associated with alternatives can be most effectively presented in a matrix format. A simple form covering health and other environmental effects is shown in Table 5.2(a).

.

4

řΫ.

Table 5.2(a)					
A MATRIX OF IMPACTS	VS. ALTE	RNATIVES			
Impacts	Alternatives				
	I	III	III	Comments	
Water Pollution					
Air Pollution					
Ecological Effects					
Realth Effects					
Effects on Landscape					
Effects on Culture and History					
Social Effects					
Etc.					

The purpose of this matrix is to provide a summary of all the information obtained in identifying and predicting impacts.

The alternatives forming the horizontal axis may relate among other things to:

- o different development approaches, e.g. one large reservoir versus several smaller reservoirs;
- o different timing for stages in the development;
- o different development locations;
- o different processes and working methods;

o different methods of mitigation;

and should always include the alternative of "no action".

The impact categories forming the vertical axis, will include all the potential effects identified in the first stage of the assessment.

The information presented within this first matrix will be the results of the prediction stage.

In presenting this information several key points should be remembered:

- o the matrix should include as much real information as possible about the nature, size and significance of effects;
- o cross-references should be given to the text of the report for further information about the effects and the methods used to predict them. Where experts are asked to advise on prediction of impacts they should be identified and their conclusions explained and justified. Where predictive models or other methods are used, the methods should be described and their likely reliability assessed;
- o information on effects should be presented in a way which is understandable to the non-expert reader.
 Technical matters should as far as possible be translated into everyday terms;

0

where there is uncertainty or no information this should be clearly indicated;

A checklist of the items that should be covered in the matrix is given in Table 5.2(b).

•	Magnitude
2	Frequency and duration - short or long term, continuous or intermittent, increasing or decreasing with time, accidental or hazardoum
,	Geographical extent - local, regional, national, global
•	The groups and interests in the community who are affected (including economic interests, minority groups, recreation, conservation, etc.)
	The reversibility or irreversibility of the effects. Can the effects be mitigated?
•	Whether the effect involves committment of non-renewable resources
9	Whether the effect involves establishing a precedent for future activities which cumulatively may have a much greater effect in the long term
Signi	figance
	The importance or uniqueness of the affected environment or the people or interests affected
,	The controversiality of the effect
•	Whether the effect violates any legal standards or policy objectives for environmental protection (e.g. au quality standards, "no deterioration" objectives, etc.;
•	Whether the effect threatens endangered or protected species or habitats, or protected sites (historic, cultural, archaeological, scientific)

If there are many different alternatives and impact categories to be presented in the matrix it may be useful at this stage to further summarise the information. This can be done by ranking, scoring or rating (see Table 5.2(c)) but ranking and scoring are not recommended for use at this stage for the reasons given in the table.

Table S.2(c) RANKING, SCORING AND RATING

Ranking

In ranking the alternatives are ordered in terms of preference with regard to each Effect Category, as shown below:

	ALTERNAT	

Lapacts		Alternati	745
L	r	11	LIL
	150	2nd	Jrd
8	152	2.nd	Jrd
C	2nd	Ist	3rd
0	2nd	3rd	150

As a means of summarising information ranking presents one major problem, that is:

a loss of information.

Ranking provides no information about the absolute or relative importance of impacts. The reader has no information about how good or bad the preferred alternative is or about the differences between the first, second and third alternatives. An instial reading of the example above might suggest that Alternative I is best overall: but if all three alternatives have major adverse effects in categories A and 3 and I is only slightly less bad than II and III, whilst alternative II is such better than I or II in category C, this might lead to II being identified as the preferred alternative.

This conclusion cannot be reached on the basis of the information provided by ranking.

The use of ranking is not therefore recommended.

Scoting

In scoring a numerical scale is set up for each Dapact Category (e.g. 1-10, 1-100, ...). Alternatives are then scored according to their relative or absolute impact in each category. An example is shown below:

SCORING OF AL	TERMATIVES			
Lepects		Alternati	LVes	
	I I	11	III	Scale
*	0		5	0-10
8	1	2	3	0-5
C	8	5	10	0-10
0	1 - 17	20	111	0-100

Scoring systems can be used to arrive at the "preferred alternative" by weighting the accres for each Impact Category and adding the weighted accres to give a total for each alternative.

There are four basic problems inherent in this approach:

- o like ranking, scoring results in loss of information for the decision maker who is provided with information about the relative effects of alternatives but not about their absolute effects. The decision maker needs real information about the segnitude and significance of effects in order to make judgements about the environmental and other costs and benefits of the proposed activity:
- o scoring systems need accurate and detailed information about the effects of alternatives. Often this is not available in ETA because of lack of resources and/or knowledge. Any uncertainties or assumptions involved in providing the dats necessary to define scores will be disguised in apparently precise numbers:
- o the outcome of scoring and weighting is very dependent on the definition of Impact Categories. If, for example, several different categories were defined for health effects, this might lead to a greater emphasis on health in the frink result than if only one health category wes defined. This problem of Impact Category definition applies in all attempts to summarize ETA findings, but particularly in approaches involving numerical analysis;
- o the selection of appropriate weights to represent the combination of interests in the affected community can be very difficult, particularly as it can involve political judgements about the importance of different interests. If the ELA study team or any other selected group of people are used to define weights, their conclusions and therefore the "preferred alternative" will depend on their particular attitudes and interests.

The use of scoring, and in particular of scoring and weighting to define the "preferred alternative", is therefore not recommended.

Rating

In rating the alternatives are also placed on a scale for each effect category but the scale is verbal (nominal) rather than numerical. A simple example of a verbal scale is: HIGH, HEDIUH, LOW, as shown in the example below:

VERBAL RATING	OF ALTERMATIV	13		
Lapacta		Alternat:	LVES	
	I	11	111	Comments
*	HONE	MED.	MED.	
5	V. LOW7	LOW	MED.	
C	HIGH	MED?	V.d.Citl	
0	LOW	LOW	V.LOW	

To help the reader interpret the summary results:

o the alternative with the lowest impact in each category is shaded;

- o areas of uncertainty are highlighted (?);
- and very severe impacts are highlighted (

Continued.

	G ASSIGNMENT STSTEM FOR EVALUATION MATRIX
+5	Major long term, extensive benefit (highest possible rating)
+4	Major benefit, but characterised as either short term or of limited extent
+3	Significant benefit; either long term covering a limited area, or short term covering an extensive area
+2	Ninor benefit, but of a long term or extensive nature
+1	Minor benefit over a limited area
0	No impact
-1	Minor adverse effects over a limited area
-2	Minor adverse effects, but of a long term or extensive nature
-3	Significant adverse effects: either long term covering a limited area, or short term covering an extensive area
-4	Major adverse effects but characterised as either short term or of limited extent
-5	Najor long term, extensive adverse effects (lowest possible rating)

o and secondly because they give a more immediate visual representation.

Experience with the use of these verbal rating approaches, particularly using symbols, suggests that they are an effective mechanism for communication. They provide a basic level of information which can be readily appreciated and which leads the reader to ask the right sort of questions about the trade-offs that need to be made between impacts and alternatives.

The use of verbal rating for, where necessary, summarising effect vs. alternative information is therefore recommended,

5.3 Identifying Crucial Issues

The next stage in organisation and presentation of information involves identifying the key issues which will affect the decision.

A "key issues" matrix can be developed which excludes certain alternatives and impact categories from further consideration:

- o firstly any alternatives where impacts fail to meet environmental standards or where the alternatives are considered to be unacceptable for some other reason may be excluded;
- secondly, any impact categories where the difference between alternatives is not relevant to the decision, may be excluded; for example if none of the alternatives have any significant effect in one impact category, this category may be excluded.

In the examples shown in Table 5.2(c) it might be possible to exclude Alternative III because of its severe impact in Category C, and to exclude Impact Category D because all alternatives have low or very low impact (see Table 5.2(d)).

Table 5.2(d) THE KEY ISSUES MAT	DTV		
Effects	Alternatives		Comments
	I	II	
A Health	NO IMPACT	MED.	•••••
B Air Quality	V. LOW	LOW	
C Ecology	HIGH	MOD.	I disturbs a unique wetland ecosystem II destroys a forest system found widely throughout the region

The reasons for excluding alternatives or impact categories must be clearly explained.

This process will result in a simplified matrix showing the principal trade-off that the decision maker must make, for example between the impact of Alternative I on ecology and the impact of Alternative II on health.

5.4 Illustrating the Implications of Different Trade-Offs

Finally it may be helpful for the decision maker, to show how his decision would be affected by different judgements on the importance of impacts.

For example, at a very simple level:

o "if impact on ecology (C) is considered to be of overriding importance then Alternative II would be preferred, while if impact on health (A) is of overriding importance then Alternative I would be preferred".

In this way the decision maker is shown how his own judgements will affect his final decision.

At this stage it may also be possible to introduce the other factors affecting the decision, such as cost and technical feasibility.

Usually at this stage the analysis is reduced to a small number of key alternatives and impacts. The important trade-offs can be clearly explained in the text of the report. However in cases where there are still several alternatives and impacts to be considered the trade-offs may not be so clear. In these circumstances it may be justifiable to use scoring and weighting systems to illustrate the implications of different judgements.

This can be done by setting up the analysis with different sets of weighting factors so as to show how different priorities would give rise to different outcomes. This approach should, however, be used with care; in particular tests should be carried out to show how sensitive the outcome is to small changes in weighting. Also the reader should recognise that none of the weighting scenarios developed may actually reflect his real preferences and should therefore treat the results with the necessary caution.



6. **REQUIREMENTS AND RECOMMENDATIONS FOR FURTHER WORK**

6.1 Requirements for further development of EHIA

In Chapter 1 adverse environmental health impacts which may result from irrigated agricultural developments were described. In the following chapters the ways in which such impacts can be predicted and mitigated were examined giving guidance based on past experience in EHIA and EIA.

It is clear from these chapters that EHIA remains a relatively undeveloped subject. Whilst a number of studies have examined effects which have occurred following water-related developments, few attempts have been made to predict such effects before they occur. Our state of knowledge about transmission of disease, and the ways in which environmental factors affect transmission, is still inadequate for accurate prediction. Whilst a number of research programmes are underway on the subject of disease transmission, few have considered the problem of prediction.

In order to improve the development of EHIA, therefore, a range of further work is required. Recommendations for such work are outlined below.

6.2 Recommendations for further work on EHIA

0

(ب)

A range of further work may be carried out to improve the accuracy and efficiency of Environmental Health Impact Assessment. This might include:

- Preparation of further guidance on steps in prediction of environmental health effects:
 - Step 1: Obtaining data on the baseline situation. Development of detailed guidance on identification and measurement of environmental health factors important for EHIA.
 - Step 2A: Predicting changes to environment and habitat factors. Improved and detailed guidance on methods available for predicting how environmental factors will change following implementation of a development.
 - Step 2B: Predicting effects of environment and habitat factors on disease levels. Development of guidance on predicting changes in vector and organism life-cycles.
 - Step 3: Predicting changes in human exposure. Development of guidance on how human exposure may change due to practical, behavioural and immigration factors following implementation of a development.

0

Development of detailed guidance on how information on effects on environmental health factors may best be presented to decision-makers, and to local medical experts carrying out HIA.

a

Detailed evaluation of the success and failures of attempts to mitigate adverse potential health effects. This would include development of guidance on selection of appropriate mitigation measures.

Ŷ

In summary, whilst methodologies and guidance for EIA have been developed extensively by many different organisations, guidance on EHIA is sparse. Development of more detailed guidance on prediction, information presentation and choice of mitigation measures may assist in the wider application of EHIA, and avoidance of the unacceptable effects which poorly-planned irrigated agricultural developments have sometimes caused in the past.

BIBLIOGRAPHY

1.

5

(مع^م

General References

Alpers, M.P. and Stanley, N.F.; "Man-made Lakes and Human Health". London; Academic Press, 1975.

Cairncross, S. and Feachem, R.G.; "Environmental Health Engineering in the Tropics: An Introductory Text". Chichester; John Wiley and Sons Ltd., 1983.

Deom, J.; "Water Resources Development and Health: A Selected Bibliography". Geneva; World Health Organisation, 1982.

Feachem, R.G. and others; "Water, Health and Development: An Inter-Disciplinary Evaluation". London; Tri-Med, 1978.

Feachem, R.G.; "Water, Wastes and Health in Hot Climates". Chichester; John Wiley and Sons Ltd., 1978.

Glover, B.; "Water Supply and Sanitation Project Preparation Handbook, Volume 1, Guidelines". Washington; World Bank and United Nations Development Programme, 1982.

Panel of Experts on Environmental Management for Vector Control (PEEM), Report on the First Meeting, Nairobi, 22-29 September, 1981. Geneva; WHO, 1981.

Panel of Experts on Environmental Management for Vector Control (PEEM), Report on the Second Meeting. Nairobi; 14-20 September 1982, Geneva; WHO, 1982.

World Bank; "Environmental, Health and Human Ecologic Considerations in Economic Development Projects". Washington; World Bank, 1974 (new edition in press).

World Health Organisation; "Environmental Management for Vector Control: 3rd Report of the WHO Expert Committee". Geneva; WHO, 1980. WHO Technical Report Series No. 649.

World Health Organisation; "Health and the Environment". <u>Public</u> Health in Europe 8, Copenhagen; WHO, 1977.

World Health Organisation; "Health Hazards of the Human Environment". Geneva; WHO, 1972.

Worthington, E.B. (ed.); "Arid Land Irrigation in Developing Countries: Environmental Problems and Effects". Oxford; Pergamon Press, 1977.

Barrow, C.J.; "Health and Resettlement Consequences and Opportunities Created as a Result of River Impoundment in Developing Countries". <u>Water Supply and Management 5</u>, p. 135-150, 1981. Diamant, B.Z.; "Environmental Repercussions of Irrigation Development in Hot Climates". Env. Consvn. 7, No. 1, Spring 1980.

Feachem, R.G.; "Infectious Diseases Related to Water Supply and Excreta Disposal Facilities". <u>Ambio</u> 6(1), pp. 55-58, 1977.

Giroult, E.; "Keynote Address". International Seminar on Environmental Impact Assessment, Aberdeen; July 1983.

Lohani, B.N. and Arceivala, S.J.; "Checklists and Matrices for Rapid Assessment of Environmental Impacts". Inter-Country Workshop on Rapid Techniques for Environmental Assessment, Bangkok; February 1983.

Surtees, G.; "Effects of Irrigation on Mosquito Populations and Mosquito-Borne Diseases in Man, With Particular Reference to Ricefield Extension". <u>Env. Studies 1</u>, p. 35-42, 1970.

Rosenfield P.L. and others. "Development and Verification of a Schistosaruiasis Transmission Model" <u>American Journal Tropical</u> Medicine Hygiene 26 (3) pp 505-516 1977.

2. Case Study References

"The Gambia Estuary Barrage Study - Stage II", The Gambia River Basin Development Organisation, (Unpublished), 1979.

Bunnag, T., Sornmani, S., Pinithpongse, S. and Harinasuta, C.; "Surveillance of Waterborne Parasitic Infections and Studies on the Impact of Ecological Changes on Vector Mosquitoes of Malaria after Dam Construction", <u>Southeast Asian J. Trop. Med. Pub. Hlth.</u> 10(4), p. 656-660, 1979.

Bradley, A.K. and other; "Malumfashi Endemic Diseases Research Project I", <u>Annals of Tropical Medicine and Parasitology</u>, Vol. 71, pp. 443-449, 1977.

Tayo, M.A. and others; "Malumfashi Endemic Diseases Research Project IV", <u>Annals of Tropical Medicine and Parasitology</u>, Vol. 72, No. 5, pp. 483-486, 1978

Tayo, M.A. and others; "Malumfashi Endemic Diseases Research Project XI", <u>Annals of Tropical Medicine and Parasitology</u>, Vol. 74, No. 3, pp. 347-353, 1980.

Choudhry, A.W.; "Potential Effects of Irrigation on the Spread of Bilharziasis in Kenya", East African Medical Journal, 52(3), pp. 120-126, 1975.

£+

Jobin, W.R.; "Tropical Disease Bilharzia and Irrigation Systems in Puerto Rico", J. Irrig. Drainage Division, ASCE, P. 307-322, September 1978.

Jobin, W.R., Negron-Aponte, H., and Michelson, E.H.; "Schistosomiasis in the Gorgol Valley of Mauritania", <u>Am. J.</u> <u>Trop. Med. Hyg. 25(4)</u>, p. 587-574, 1976. Surtees, G.; "Effects of Irrigation on Mosquito Populations and Mosquito-Borne Diseases in Man, with Particular Reference to Rice Field Extension", in Environmental Studies, Vol. 1, pp. 35-42, 1970.

Simpson, D.I.H.; "The Kisumu Study", in Stanley, N.F. and Alpers, M.P., Man-made Lakes and Human Health, London, Academic Press, 1975.

Agarwl, A.K.; "Crippling Cost of India's Big Dam", New Scientist, p. 260-261, 30 January 1975.

Fenwick, A.; "The Costs and a Cost-Benefit Analysis of an S. Mansoni Control Programme on an Irrigated Sugar Estate in Northern Tanzania", Bull. Wld. Hlth. Org. 47, p. 573-578, 1972.

Dalton, P.R.; "A Socio-ecological Approach to the Control of Schistosoma mansoni in St. Lucia", Bull. Wrld. Hlth. Org. 54, p. 587-595, 1976.

Unrau, G.O.; "Water Supply and Schistosomiasis in St. Lucia", Prog. Wat. Tech. 11(1/2), pp. 181-190, 1978.

Imevbore, A.M.A.; "The Kainji Dam and Health", in Man-made Lakes and Human Health, Stanley, N.F. and Alpers, M.P. (Eds.), Academic Press, London, 1975.

Waddy, B.B.; "Research into the Health Problems of Man-made Lakes, with Special Reference to Africa", <u>Trans. R. Soc. Trop.</u> Med. Hyg. 69(1), 39-50, 1975.

Harinasuta, C.; "Ubolratana Dam Complex, Thailand", in Stanley, N.F. and Alpers, M.P. (Eds.), Man-made Lakes and Human Health, Academic Press, London, 1975.

Brown, D. and Deom, J.D.; "Summary: Health Aspects of Man-made Lakes", in Ackerman and others (Ed.), Man-made Lakes: Their Problems and Environmental Effects. American Geographical Union, 1973.

Farid, M.A.; "The Aswan High Dam Development Project", Stanley, N.F. and Alpers, M.P. (Eds.), in Man-Made Lakes and Human Health, Academic Press, London, 1975.

Obeng, L.E.; "Health Problems of the Volta Lake Ecosystem", in Stanley, N.F. and Alpers, M.P. (Eds.), Man-made Lakes and Human Health, Academic Press, London, 1975.

Obeng, L.E.; "Should Dams be Built? The Volta Lake Example", Ambio 6(1), pp. 46-50, 1977.

1+1

Rosenfield, P.L.; "The Management of Schistosomiasis", Resources for the Future, Washington, 1979.

Burton, G.J. and McRae, T.M.; "Dam Spillway Breeding of Simulium damnosum Theobald in Northern Ghana", Ann. Trop. Med. Parasit., 59, p. 405-411, 1965.

Lewis, D.J.; "Some Recent Observations on African Simuliidae", Proc. 11th Int. Congr. Entomology, Vienna, 1960, 3, p. 131, 1962.

Stanley, N.F.; "The Ord River Dam of Tropical Australia", in Manmade Lakes and Human Health, Stanley, N.F. and Alpers, M.P. (Eds.), Academic Press, London, 1975.

Amin, M.A.; "Schistosomiasis in the Sudan", in Arid Land Irrigation in Developing Countries, Worthington, E.B. (Ed.), Pergamon Press, Oxford, 1978.

Panel of Experts on Environmental Management for Vector Control (PEEM), Report on the Second Meeting, Nairobi, 14-20 September 1982, WHO, Geneva, 1982.

Webster, M.H.; "Medical Aspects of the Kariba Hydro-electric Scheme", in Stanley, N.F. and Alpers, M.P. (Eds.) Man-made Lakes and Human Health, Academic Press, London, 1975.

Tennessee Valley Authority and United States Public Health Service: "Malaria Control on Impounded Waters", US Government Printing Office, Washington D.C., 1947.

Breeland, S.G. and Pickard, E., 1964: "Cultural Attempts at Control of Floodwater Mosquitoes in Small Plots in the Tennessee Valley Region of North Alabama", TVA Division of Health and Safety, Quarterly Progress Report, 1964.

Cooney, C.J. and Bates, A.L.: "Environmental Management Measures for Vector Control", Office of Natural Resources, Tennessee Valley Authority, T. USA, 1982.

3. Guidelines and Methodologies References

World Health Organisation; Environmental Management for Vector Control: 3rd Report of the WHO Expert Committee. Geneva: WHO, 1980. WHO Technical Report Series No. 649.

United Nations Environmental Programme; Guidelines for Assessing Industrial Impact and Environmental Criteria for the Siting of Industry. UNEP - Industry and Environment Guidelines Series, Volume 1, Paris, UNEP, 1980.

-

World Bank; Environmental Health and Human Ecological Considerations in Economic Development Projects. World Bank: Washington, 1974, updated 1983.

Leopold, L.B., Clarke, F.E., Hanshaw, B.B. and Balsley, J.R.; A Procedure for Evaluating Environmental Impact. Geological Survey Circular 645, Washington, 1971. Sorensen, J.C.; A Framework for Identification and Control of Resource Degradation and Conflict in the Multiple Use of the Coastal Zone. University of California, Berkeley, Dept. of Landscape Architecture, M.S. Thesis, University of California Press, 1971.

Environmental Impact Statement: Construction of a Wastewater Treatment Plant. Jackson, Ohio, USA.

Dee, N., Baker, J.K., Drobny, N.L., Duke, K.M., Whitman, I. and Fahringer, D.C.; An Environmental Evaluation System for Water Resources Planning, <u>Water Resources Research</u>, 9(3), pp. 523-35; USA, 1973.

Duke, K.M., Dee, N., Fahringer, D.C., Maiden, B.G., Moody, C.W., Pomeroy, S.E. and Watkins, G.A.; Environmental Quality Assessment in Multi-Objective Planning. Battelle- Columbus Laboratories, Ohio, PB 279 219; USA, 1977.

Institute of Ecology; Optimum Pathway Matrix Analysis Approach to the Environmental Decision Making Process. Athens, Georgia: University of Georgia Institute of Ecology; USA, 1971.

Odum, E.P., Zieman, J.C., Shugart, H.H., Ike, A. and Champlin, J.R.; Totality Indices for Evaluating Environmental Impact: A Test Case-Relative Impact of Highway Alternatives. <u>In Blissett</u>, M. (ed.), Environmental Impact Assessment, Austin, Texas; Lyndon B. Johnson School of Public Affairs, University of Texas at Austin, pp. 153-8; USA, 1975.

Solomon, R.C., Colbert, B.K., Hansen, W.J., Richardson, S.E., Canter, L. and Vlachos, E.C.; Water Resources Assessment Methodology (WRAM) - Impact Assessment and Alternative Evaluation, Technical Report No. Y-77-1. US Army Corps of Engineers; USA, 1977.

Sondheim, M.W.; A Comprehensive Methodology for Assessing Environmental Impact. Journal of Environmental Management (6), 27-42; USA, 1978.

Ross, H.R.; The Numeric Weighting of Environmental Interactions, Lands Directorate, Environment Canada. Occasional Paper No. 10; Canada, 1976.

Hyde, L.W.; Environmental Impact Assessments by Use of Matrix Diagram. Alabama Development Office, PB 235-221; USA, 1974.

Department of the Interior, Bureau of Land Management; Proposed Guidance for National Environmental Policy Act (NEPA): Implementing Procedures. Federal Register <u>45</u>(55) 17782-17830, 1980. USA, 1980.

Planning Environment International; Interim Guide for Environmental Assessment. Department of Housing and Urban Development. USA, 1975.

(3)

Federal Assessment Review Office; Revised Guide to the Federal Environmental Assessment and Review Process. Environment Canada, 1979.

Ministere de l'Environnement et du Cadre de Vie; L'Impact sur l'Environnement d'Une Decharge Controlee - Guide Methodologique. Direction de la Prevention des Pollutions et Nuisances Service des Problems de Dechets, France, 1979.

3.

1

£ ...

Department of Agriculture, Forest Service; The NEPA Process Handbook Draft. FSH 1909.15. USA, 1980.

Clark, B.D. et al; A Manual for the Assessment of Major Development Proposals. UK Department of Environment; UK 1976. (Draft revised report, 1980).

Department of Transport, Trunk Road Proposals; A Comprehensive Framework for Appraisal. The Standing Committee on Trunk Road Assessment (The Leitch Committee); UK, 1979.

Environmental Resources Ltd.; Studies on Methodologies, Scoping and Guidelines, Volume 4, Methodologies. Prepared for the Ministerie van Volksgezondheid en Milieuhygiene and the Ministerie van Cultuur, Recreatie en Maatschappelijk Werk, Netherlands, 1981.

Clark, G., Bissett, R., Wathern, P.; Environmental Impact Assessment: A Bibliography with Abstracts. New York, Bowher, USA, 1980.

Susskind, Prof. L.; A Preliminary Review of Techniques for Implementing the Multi-Objective Planning Process of the Corps. of Engineers, for the Environmental Resources Division of the Corps. of Engineers' Waterways Experiment Station, Mississippi, Massachusetts Institute of Technology. USA, 1979.

Siu Kee Jo.; A Critical Analysis of Environmental Impact Assessment Methodologies, (MSc. Thesis). CE. 1975.

Dickert, T. and Dominy K.; Environmental Impact Assessment: Guidelines and Commentary. UC Berkeley, USA, 1974.

Canter, L.; Environmental Impact Assessment. McGraw Hill, USA, 1977.

Warner, M.L. and Preston, E.H.; A Review of Environmental Impact Assessment Methodologies. Report prepared by Battelle-Columbus (EPA), USA, 1973.

Bissett, R.; (Project Appraisal for Development Control, University of Aberdeen) A Critical Survey of Methods for Environmental Impact Assessment. UK, 1980.

US Army Corps. of Engineers; Environmental Considerations Technique Review. Circular No. 1105-2-102, USA, 1980. Hobbs, B.F., Voelker, A.H., Oak Ridge National Laboratory; Analytical Multi-Objective Decision Making Techniques and Power Plant Siting: A Survey and Critique. Department of Urban Studies and Planning, USA, 1977.

Smith, M.A.; Field Test of an Environmental Impact Assessment Methodology. Environmental Resources Centre, Georgia Institute of Technology, USA, 1974.

Lee, N. and Wood, C.; Methods of Environmental Impact Assessment for Use in Project Appraisal and Physical Planning, Occasional Paper No. 7. Department of Town and Country Planning, University of Manchester, UK, 1980.

Jain, R.K., Urban L.V. and Stacey, G.S.; Environmental Impact Analysis. Van Nostrand Reinhold Company, New York, 1977.

 \mathbf{A}

Ψ,

4



ANNEX 1

:

.

(÷)

Case Histories of Water Resource and Agricultural Irrigation Development Projects and Water Related Infection

....

NAME OF PROJECT : Nagarjunasagar Dam

TYPE OF PROJECT : Irrigation

LOCATION : State of Andhra Pradesh, Southern India

DATE : 1970

MITIGATION MEASURES:

- EFFECTS : Genu valgum, a crippling bone disease associated with skeletal fluorosis, developed in young people, especially males. 75% of cases were in the age group 10-20 years.
- CAUSE OF EFFECTS : Water seepage from the dam raised the sub-soil water level, in turn increasing the soil alkalinity and providing suitable conditions for increased uptake of molybdenum by sorghum. Increased dietary intake of molybdenum increased the excretion rate of copper. This copper deficiency, coupled with skeletal fluorosis which was endemic in the area, resulted in genu valgum.

MITIGATION MEASURES: No measures have been taken


SUCCESS OF No information is available

RECOMMENDATIONS : o Provision of drinking water from the same canals which irrigate the land to reduce fluorosis, since canal water contains less fluoride than the village well water.

 Nutritional rehabilitation programmes based on complementary diets of rice and wheat as these crops do not take up molybdenum to the same extent as sorghum. Both these crops are grown and consumed by the more affluent members of the area amongst whom the incidence of genu valgum is low.

REFERENCES : Agarwl, A.K.; "Crippling Cost of India's Big Dam", New Scientist, p. 260-261, 30 January 1975.

Al



NAME OF PROJECT	:	St. Lucia Water Supply
TYPE OF PROJECT	:	Introduction of household water supply to reduce schistosomiasis prevalence
LOCATION	:	Caribbean Island of St. Lucia
DATE	:	1966 to 1980
effects	:	Schistosomiasis was endemic, with half of the 100,000 population exposed to Schistosoma mansoni infection.
CAUSE OF EFFECTS	:	o Exposure to cercaria-infested water resulted from the following activities:
		 carrying water from river to household; washing clothes; bathing; swimming; fording rivers. O The degree of body exposure and duration of exposure were the major determinants. O The biological cycle of <u>Schistosoma mansoni</u> coincided with that of the village communities. Cercarial density peaked
		during the middle of the day as did the intensity of human activities, notably washing.
MITIGATION MEASURE	S:	Three approaches were tried:
		 chemotherapy; molluscicides; prevention of human-water contact by provision of domestic water supply.

SUCCESS OF o In terms of per capita costs, chemotherapy MITIGATION MEASURES: was the most economic and most effective method, reducing new infections by 78%. This compared with a reduction of 55% following the use of molluscicides and 50% from improved water supplies.

.

- Medicine was only effective in areas where infection was rampant and had little impact where infection rates were low.
- Widespread snail extermination proved expensive and although a great majority of snails were destroyed it only required a few survivors to reproduce and rapidly repopulate an area.

- The provision of domestic water supplies, laundries and swimming pools proved most costly. For these measures to be successful the social habitats of river washing and bathing would have had to be changed.
 Strong health education programmes were deemed essential to motivate people to use the new facilities.
- The benefits from an overall improvement in community health resulting from improved water supplies may, however, have justified the additional cost of such a programme.

RECOMMENDATIONS

:

REFERENCES

Dalton, P.R.; "A Socio-ecological Approach to the Control of Schistosoma mansoni in St. Lucia", Bull. Wrld. H1th. Org. 54, p. 587-595, 1976.

Unrau, G.O.; "Water Supply and Schistosomiasis in St. Lucia", Prog. Wat. Tech. 11(1/2), pp. 181-190, 1978.

[:] None made

NAME OF PROJECT : Kainji Dam

TYPE OF PROJECT : Hydro-electric power, irrigation, fishing and navigation

LOCATION : River Niger, Nigeria

DATE : 1964 to 1968

16.

- EFFECTS : O Increased prevalence of urinary schistosomiasis (Schistosoma haematobium) but only at localised foci around the shoreline where infection rates increased from 30% in 1970 to 70% in 1972. Only around 5-10% of the shoreline supported the vector snail (Bulinus globosus).
 - Elimination of <u>Simulium damnosum</u>, vector of onchocerciasis, both around the lake and for 10 miles downstream of the dam.

CAUSE OF EFFECTS : O Sharply sloping banks and wave action prevented water weed growth which would have encouraged vector snail establishment.

- o Schistosomiasis only occured in limited areas:
 - where there was intensive human activity, e.g. ferry jettys;
 - on the eastern shoreline where the banks were relatively flat and so supported vegetation, which provides shade and humidity for aestivating vector snails.
- High water turbidity did not favour snail establishment.
- o Onchocerciasis was reduced because of:
 - reduced water flow upstream of the dam destroyed <u>Simulium damnosum</u> breeding sites;
 - periodic changes in lake level due to seasonal flooding provided an unfavourable environment for <u>Simulium</u> <u>damnosum</u> as well as for the snail vector of schistosomiasis, Bulinus globosus;
 - frequent adjustments of spillway release to match the varying lake level caused river level variations downstream of the dam, preventing <u>Simulium damnosum</u> breeding for 10 miles downstream.

·

.

MITIGATION MEASURES:	During construction phase:
	 implementation of an onchocerciasis and malaria control programme to protect the dam labour force;
	 Simulium damnosum breeding sites treated with 0.33ppm to 2ppm DDT for 30 minutes each 10 days.
SUCCESS OF MITIGATION MEASURES:	During construction phase:
	- <u>Simulium damnosum</u> easily was reduced in treated areas. Rapid reappearance and recolonisation of breeding sites however, indicated that neither larvae nor adults were completely eliminated. (Re-infestation may have occured from untreated areas some distance from the lake);
	- <u>Simulium damnosum</u> eggs and pupae were not susceptible to DDT;
	 effect on malaria incidence hard to assess. The disease continued to be highly prevalent, probably due to mosquitoes developing resistance to DDT.
RECOMMENDATIONS :	 Molluscicides should be used at focal points where schistosomiasis was prevalent.
	 Health education to prevent establishment of schistosomiasis.
	o Prevention of weed growth on eastern shoreline which may result in swampy conditions suitable for the vector snail.
REPERENCES :	Imevbore, A.M.A.; "The Kainji Dam and Health", in Man-made Lakes and Human Health, Stanley, N.F. and Alpers, M.P. (Eds.), Academic Press, London, 1975.
	Waddy, B.B.; "Research into the Health Problems of Man-made Lakes, with Special Reference to Africa", Trans. R. Soc. Trop. Med. Hyg. <u>69(1)</u> , 39-50, 1975.

•1

÷

NAME OF PROJECT : Lesotho Water Supply

TYPE OF PROJECT : Village water supply improvements

LOCATION : South Africa

DATE : 1974

- EFFECTS : The population suffered high morbidity and mortality especially in under-five year olds, due to diarrhoea and gastro-enteric diseases. These diseases and infectious skin diseases were the main types of reported water related diseases.
- CAUSE OF EFFECTS : O Poor personal and domestic hygiene and inadequate sanitation.

o Poor nutritional status.

MITIGATION MEASURES: Construction of improved water supplies.

SUCCESS OFoThe improved water supply raised waterMITIGATION MEASURES:quality, but did not affect the quantity usednor the pattern of domestic and personalhygiene.

- Faecal-oral diseases, namely diarrhoeas and typhoid, had a similar prevalence in villages with and without piped water. Piped water supplies, in altering only water quality, influenced transmission by waterborne mechanisms. The failure of piped water to influence faecal-oral diseases indicate that they are not primarily waterborne in Lesotho.
- o The improvement scheme also failed to affect the prevalence of skin and eye diseases.
- **RECOMMENDATIONS** : The following recommendations were made to be incorporated into future water supply improvement schemes to achieve significant reductions in water related diseases.
 - personal body washing and clothes washing facilities should be constructed to improve personal hygiene;
 - major change in disposal of excreta; (under 10% of households had latrines);
 - health education programme to improve domestic and personal hygiene. Programme to be directed at specific unhygienic practices;

- health education programme to improve food hygiene plus an investigation into key areas of food contamination;
- improvement in rural health services to record and treat water-related diseases more effectively.

ця.

÷.,

REFERENCES

:


Feachem, R. et al; "Water Health and Development: An Interdisciplinary Evaluation", London, Tri-Med Books, 1978.

NAME OF PROJECT	:	Kariba Hydro-electric Scheme
TYPE OF PROJECT	:	Hydro-electric power
LOCATION	:	Zambezi River, Zimbabwe
DATE	:	Completed 1958, Filled 1963
EFFECTS	:	 Infestation of inlets and backwaters of the lake by vector snails heavily infected with schistosomiasis, though the main stream of the Zambezi had been relatively free of schistosomiasis prior to dam construction. Schistosoma haematobium had increased by 70%
		in children 10 years after completion.
		 Sporadic cases of trypanosomiasis in areas away from the lake, previously free of the disease.
CAUSE OF EFFECTS	:	o Snail populations encouraged by:
		 reduced water flow;
		- shoreline growth of weeds such as Salvinia auriculata.
		 Raising of water level pushed back tsetse fly into areas further from the lake. However as the vegetation in these areas did not provide the double canopy of shade which the tsetse fly prefers, this invasion was short lived.
		 Within the immediate surroundings of the lake trypanosomiasis declined due to the inundation of the tsetse fly habitat.
MITIGATION MEASURE	ສ:	An extensive snail control programme was implemented.
SUCCESS OF MITIGATION MEASURES:		No information available
RECOMMENDATIONS	:	None made
REFERENCES	:	Webster, M.H.; "Medical Aspects of the Kariba Hydro-electric Scheme", in Stanley, N.F. and Alpers, M.P. (Eds.) Man-made Lakes and Human Health, Academic Press, London, 1975.

6

*i*ې

•



NAME OF PROJECT	:		uayama, Guajataca and Lajas Valley Water opment Projects
TYPE OF PROJECT	:	Joint	hydro-electric and irrigation schemes
LOCATION	:	Puert	o Rico
DATE	:	1974	
EFFECTS	:	0	Effects on schistosomiasis transmission varied widely between schemes.
		0	The irrigated southern coastal plain near Guayama became a major endemic zone for schistosomiasis 15 years after construction in 1974.
		0	In contrast, the more recent Guajataca system and Lajas Valley project have experienced no problems with schistosomiasis.
CAUSE OF EFFECTS	•	betwe	ifferences in schistosomiasis transmission en different schemes indicates that mission was encouraged by:
		-	waterlogged and swampy land, present on the southern coast. This provided a suitable habitat for the growth of snail vector populations. The more recent schemes were located on sandy porous soil;
		-	slow water flow, as found in swampy areas, also encouraged snail population growth. The Lajas Canal was unsuitable for the establishment of snails due to the high water velocity;
		-	poorly designed irrigation systems. The Guajataca system had more efficient water control devices than the poorly designed southern coast system, and had fewer night storage ponds.
MITIGATION MEASURE	5:	0	Drainage of waterlogged areas.
		o	Use of the predator snail Morisa cornuarietis for biological control.
		0	A snail control programme was initiated in the Lajas Valley when the irrigation system began operating.
SUCCESS OF MITIGATION MEASURE	5:	0	Drainage was efficient in eliminating snails.

•

ų

,e)

- Biological control was found to be cheaper than using chemicals.
- The Lajas control programme, by starting at the same time as the irrigation operation, prevented any transmission.

يون

2

100

RECOMMENDATIONS : None made

REFERENCES

: Jobin, W.R.; "Tropical Disease Bilharzia and Irrigation Systems in Puerto Rico", J. Irrig. Drainage Division, ASCE, P. 307-322, September 1978.

NAME OF PROJECT : El Bir and Foum Gleita Reservoir Schemes TYPE OF PROJECT Dam construction for rice irrigation (Proposed) : LOCATION : Gorgal River in Fourth Region of Mauritania, West Africa DATE Initial proposal made in 1974 : EFFECTS : It was predicted that there would be an increase in the incidence of schistosomiasis especially in young males (infection rates already ranged from 14 - 78% in 10 year old school children). Prevalence rates were already highest in M'Bout, the closest town to the proposed reservoir. Although schistosomiasis was endemic in the CAUSE OF EFFECTS 0 area, transmission was limited by the dry season. A perennial irrigation system would remove this limiting factor allowing survival of vector snails through the dry season. Snails were encountered in or near existing ο rice fields but not in the main rivers, suggesting that the proposed areas for irrigation were likely to become snail habitats. No quantitative estimation of the future rates of schistosomiasis was attempted. MITIGATION MEASURES: No mitigation measures were suggested. No information available on implementation of the dam

 proposal.

 SUCCESS OF
 No information available


 MITIGATION MEASURES:
 No information available

 RECOMMENDATIONS :
 None made

 REFERENCES :
 Jobin, W.R., Negroñ-Aponte, H., and Michelson,

E.H.; "Schistosomiasis in the Gorgol Valley of Mauritania", Am. J. Trop. Med. Hyg. 25(4), p. 587-574, 1976.

3)



Taveta Irrigation Schemes TYPE OF PROJECT : Irrigation LOCATION : Kenya : Proposed 1975 : It was predicted that expansion of the four irrigation systems by a total of 17,000 ha would significantly increase the prevalence of schistosomiasis in these areas. CAUSE OF EFFECTS : Schistosomiasis was already endemic in Kenya and snail breeding was intense around the existing irrigation schemes: Tana River Basin Schistosoma haematobium - up to 100% infection Schistosoma mansoni - up to 22% infection in children at key focal points Kano Plains haematohin around 49 Cabiat

Schistosoma	naematoblum	-	arc	Sund	148
			inf	Eect	ion
Schistosoma	mansoni	-	up	to	62%
			inf	Eect	ion

Tana River Basin, Kano Plains, Yala Swamp and

Yala Swamp Schistosoma haematobium - 6.5% infection - 17% infection Schistosoma mansoni

Taveta

Both Schistosoma haematobium and Schistosoma mansoni were transmitted through the year

The high prevalence of schistosomiasis resulted from the provision of perennial water supplies to each scheme, and continual man-water/contact through agricultural practices.

Extension of these systems would provide a larger breeding habitat for the snail vectors (namely Bulinus pfeiffi, Bulinus globosus and Bulinus sudanica) and so increase schistosomiasis infection rates.

MITIGATION MEASURES:

(3)

NAME OF PROJECT

DATE

EFFECTS

:

No information available. Scheme currently still under development.

SUCCESS OF No information available MITIGATION MEASURES: RECOMMENDATIONS Incorporation of public health surveys into : O preliminary investigations concerning irrigation development. Data, then to be used to determine feasibility of the project and to provide information to estimate the public health requirements. Immediate measures should be taken to prevent ٥ establishment of snails. Application of molluscicides (e.g. Ntritylmorpholine) before and during construction and at key focal points where man/water contact is high. Studies on the application of health 0 education to the local population. Improvement of sanitation and overall housing a facilities. Location of new villages away from irrigation 0 channels and drains. Provision of chlorinated water to villages. 0 Continual medical examination and treatment 0 of the communities for schistosomiasis. REFERENCES Choudhry, A.W.; "Potential Effects of Irrigation on : the Spread of Bilharziasis in Kenya", East African Medical Journal, 52(3), pp. 120-126, 1975.

H.

NAME OF PROJECT Malumfashi Agricultural Development Project : TYPE OF PROJECT Irrigated agricultural development with up to 50 : small earth dams LOCATION Malumfashi, Kaduna State, Nigeria : 1977 to 1978 DATE = **EFFECTS** Increased incidence and transmission rate of : schistosomiasis, especially Schistosoma haemotobium. CAUSE OF EFFECTS Significant changes in the proportions of 0 : different snail species present in low-earth dam lakes to give dominance by Bulinus globosus, previously limited as water sources dried up during dry season. Bulinus globosus is the major secondary host of Schistosoma haemotobium. Increased human water contact activities 0 (fishing, bathing, swimming and playing), predominantly amongst males, who account for 77% of environmental egg contamination and 83% of infected population. MITIGATION MEASURES: None noted SUCCESS OF No information available MITIGATION MEASURES: RECOMMENDATIONS None made directly, but warning given that with the : construction of more small dams planned, and with potential increases in human/ water contact through development of fish farming possible, schistosomiasis is likely to remain at a high level in the absence of control measures. Bradley, A.K. and other; "Malumfashi Endemic REFERENCES : Diseases Research Project I", Annals of Tropical Medicine and Parasitology, Vol. 71, pp. 443-449, 1977. Tayo, M.A. and others; "Malumfashi Endemic Diseases Research Project IV", Annals of Tropical Medicine and Parasitology, Vol. 72, No. 5, pp. 483-486, 1978 Tayo, M.A. and others; "Malumfashi Endemic Diseases Research Project XI", Annals of Tropical Medicine and Parasitology, Vol. 74, No. 3, pp. 347-353, 1980.

43

A17



NAME OF PROJECT	:	Gambia Estuary Barrage
TYPE OF PROJECT	:	Irrigation and water conservation
LOCATION	:	Gambia
DATE	:	1979 - pilot study of barrage (construction has not yet taken place)
EFFECTS (PREDICTED):	o Extension of risk of malaria upstream.
		o Increase in malaria transmission and deaths especially in young age groups (62% of working population likely to be affected by increase in malaria).
		o Increase in filariasis.
		o Invasion of schistosomiasis-transmitting snails into area and their establishment with rapid population growth.
		o Increase in schistosomiasis infection rates.
		o Increase in enteric infection.
		o Increase in social diseases.
		o Possible introduction of trypanosomiasis.
		o Increase in bird transmitted viruses.
CAUSE OF EFFECTS	5	o Permanent change of water regime upstream of barrage from alternating fresh and brackish to a permanently freshwater environment will allow colonisation by <u>Anopheles gambiae</u> , a freshwater breeding mosquito.
		o Expansion of irrigated agriculture will provide further mosquito breeding grounds.
		o Young age groups are less immune to malaria resulting in higher mortality rates.
		 Ponding' of the river behind the barrage will encourage local vegetation growth which in turn may provide a habitat for mosquitoes such as Mansonia africanus and Mansonia uniformis, vectors of filariasis.
		 Elimination of salinity and tidal fluctuations from the estuary will enable snail vectors to invade irrigation channels from surrounding areas, resulting in an increase in the incidence of schistosomiasic

increase in the incidence of schistosomiasis.

A19

<u>.</u>0

 $\langle \cdot \rangle$

- Reduction in river flow rate will allow these snails to migrate further upstream increasing the area at risk to schistosomiasis.
- Double cropping of rice paddies causing the soil to remain moist for most of the year will allow worm eggs, if deposited in faeces, to develop and become infectious. This could increase transmission of worms such as ascaris, hookworms and whipworms, causes of enteric diseases.

يو()

÷.

- Increase in population around barrage due to workers and their families may assist in the spread of social diseases to neighbouring towns.
- Poor food preparation and handling resulting from the failure to cope with the population increase will assist in the development of enteric infections.
- Human trypanosomiasis can be passed from man to man. Immigrant populations may introduce this disease.
- The lake may attract virus carrying bird species.

MITIGATION MEASURES: Elimination of snail vectors by allowing saline water to flow into the lake resulting in a tidal rise and fall of water levels.

SUCCESS OF

MITIGATION MEASURES:

No data available: barrage not yet constructed

RECOMMENDATIONS : o Collection of data on the impact of the barrage construction activities in relation to the prevalence of disease, levels of health facilities and services.

- Collection of data on the incidence of vector borne diseases prior to barrage construction.
- Monitoring and surveillance of vector movements.
- Setting-up disease vector control unit
 consisting of a multi-disciplinary team of
 experts from engineers to entomologists.

o Vector control measures:


insecticides on mosquito breeding sites,

- irrigation channel design (e.g. flow, water level fluctuations, bank linings, cross-sectional shape) to prevent snail establishment.
- Provision of safe and adequate domestic water supply.
- Chemotherapy where the population is cooperative.
- o Education in hygiene, personal and communal.
- o Adequate planning for sanitation schemes.
- o Provision of health centres.

REFERENCES

:

"The Gambia Estuary Barrage Study - Stage II", The Gambia River Basin Development Organisation, (Unpublished), 1979.



NAME OF PROJECT : Srinagarind (Chao Nen) Dam

TYPE OF PROJECT : Reservoir with associated agricultural development


LOCATION : Quae Yai River, Kanchanaburi Province, West Thailand

DATE : 1978⁻

- EFFECTS : O Following dam construction an increase in malaria prevalence in the population from 16% in 1972 to 25% in 1977 was recorded.
 - Waterborne parasitic diseases, such as schistosomiasis, did not appear to have increased.
- CAUSE OF EFFECTS : Construction of the dam resulted in major changes in habitats, particularly with the clearance of forests for crop cultivation. This favoured the mosquito species most implicated in malaria transmission in the area (Anopheles minimus), leading to this species becoming dominant in the area.
- MITIGATION MEASURES: No measures noted

SUCCESS OF No information available MITIGATION MEASURES:

- **RECOMMENDATIONS :** O Malaria control measures were recommended considering the possibility of intensification and spread of malaria to less immune migrant populations.
 - Although waterborne parasitic diseases such as schistosomiasis and filariasis did not appear to be a threat to public health, it was recommended that surveillance should continue for waterborne parasites and their immediate hosts.
- REFERENCES : Bunnag, T., Sornmani, S., Pinithpongse, S. and Harinasuta, C.; "Surveillance of Waterborne Parasitic Infections and Studies on the Impact of Ecological Changes on Vector Mosquitoes of Malaria after Dam Construction", Southeast Asian J. Trop. Med. Pub. Hlth. 10(4), p. 656-660, 1979.



NAME OF PROJECT Tanganyika Planting Co. Sugar Estate : TYPE OF PROJECT Irrigation scheme : LOCATION Northern Tanzania : DATE 1968 : EFFECTS Invasion of the irrigation network by snails, in : particular Biomphalaria pfeifferi (host of Schistosoma Mansoni). Prevalence of schistosomiasis rose to 85% in field workers on the estate. CAUSE OF EFFECTS The provision of perennial slow flowing irrigation : water allowed the invasion and establishment of the vector snail. MITIGATION MEASURES: Implementation of a three year programme of control using molluscicides and chemotherapy. Two molluscicides used: 0 N-tritylmorpholine, dripped into headwaters of the irrigation system at the rate of 0.025 mg of active ingredient per litre for 5 days every 7 weeks for 3 years; Niclosamide, sprayed on drainage ditches and standing water every 10-12 weeks after snails had been detected by routine sampling. 0 A mass diagnosis and treatment campaign was then carried out to find and treat existing infections. The molluscicides were successful in reducing SUCCESS OF 0 transmission and, with medical treatment, MITIGATION MEASURES: prevalence of infection was reduced by about 50%. It was estimated that, on this estate, the 0 costs of future snail control measures would be covered by savings derived from a reduction in the number of drug treatments Savings derived from increases in required.

RECOMMENDATIONS : It was concluded that snail control on this sugar estate was a feasible and worthwhile undertaking.

health.

productivity would be an extra advantage as would the overall improvement in community

REFERENCES : Fenwick, A.; "The Costs and a Cost-Benefit Analysis of an <u>S. Mansoni</u> Control Programme on an Irrigated Sugar Estate in Northern Tanzania", <u>Bull. Wld.</u> <u>Hlth. Org. 47</u>, p. 573-578, 1972.

A25



NAME OF PROJECT : Tennessee Valley River Project

TYPE OF PROJECT : Dam construction for flood control, hydroelectric power and navigation (around 20 dams)

LOCATION : Tennessee, USA

DATE : 1933 to present

EFFECTS : Large increase in anopheline mosquito production, and a consequent increase in the incidence of malaria

CAUSE OF EFFECTS : The impounding of large areas of water significantly extended the areas suitable for mosquito reproduction

MITIGATION MEASURES:

(141)

The Tennessee Valley Authority was established in order to implement an integrated pest management programme, which can be divided into two general categories:

A. Pre-impoundment measures: to identify and possibly eliminate problem areas prior to impoundment.

> These measures included pre-impoundment surveys prior to and during construction in order to identify problem areas and insect vectors. Consequently it was possible to make a number of environmental modifications to resolve these problems:

- Reservoir basin cleaning, to remove trees that would have penetrated the water surface and so possibly provide sites for mosquito production;
- ii. Shoreline modifications, to prevent aquatic vegetation growth and to eliminate depressions that would hold water during reservoir drawdown, both of which would normally favour mosquito production.
- iii. Drainage ditch construction to connect depressions to the main reservoir. Mosquito control would then be facilitated by water level fluctuations which occur in the reservoir.
- iv. Dyking and dewatering of the extensively vegetated shallow water areas to eliminate mosquito breeding.

- B. Post-impoundment measures which included environmental modifications and manipulations of zones with potentially high man-mosquito contact.
 - a. Environmental Modifications:
 - Dewatering required the continuous use of pumps and flood gates to sufficiently. vary the water level in the shallow zones for effective mosquito control.
 - ii. Shoreline modifications were made also after impounding.
 - iii. Periodical drainage maintenance was required to remove silt and vegetation and so ensure proper functioning.
 - iv. Habitat modification through the planting of water tolerant tree species such as the baldcypress tree (<u>Taxodium</u> <u>distichum</u>) were made in an attempt to create an environment unsuitable for mosquito breeding.
 - b. Environmental Manipulation:
 - i. Water level management involved weekly fluctuations of one foot in some reservoirs whilst a gradual water level recession was practiced in others during the mosquito breeding period.
 - ii. Vegetation control measures included:
 - water level manipulation,
 - . herbicidal control,
 - mechanical control of shoreline growth (mowing),
 - biological control (use of herbivorous fish).
 - iii. Tillage of grassy depressions and river flood plains to control floodwater mosquitoes.

Insecticides were used in specified critical areas to reduce man/mosquito contact only as a supplemental control measure when the environmental management measures did not produce the desired level of control. 0

, SUCCESS OF MITIGATION MEASURES:

- Dewatering could not be operated costeffectively in several zones and so allowed heavy mosquito reproduction. Fortunately at that time, these areas were not closely associated with human activity.
- Shoreline modifications successfully prevented mosquito breeding along the shore and proved as cost-effective as the use of larvicides.
- o Tree planting on the shoreline successfully controlled the mosquito numbers by:
 - shading, which eliminated most of the shoreline vegetation required by mosquitos for breeding;
 - accelerating the rate of dehydration of flood plain depressions during summer months, thereby reducing the mosquito breeding potential in these transient pools;
 - changing the mosquito fauna from a species complex which rapidly disperses from the breeding area to one which remains closely associated with the wooded habitat.
- water level management was the most effective single mitigating measure although to be optimally effective it required support from the other methods mentioned.
- Tillage was effective in controlling mosquitoes by burying ova to a depth sufficient to prevent larvae emerging.


RECOMMENDATIONS : None made

REFERENCES : Tennessee Valley Authority and United States Public Health Service: "Malaria Control on Impounded Waters", US Government Printing Office, Washington D.C., 1947.

> Breeland, S.G. and Pickard, E., 1964: "Cultural Attempts at Control of Floodwater Mosquitoes in Small Plots in the Tennessee Valley Region of North Alabama", TVA Division of Health and Safety, Quarterly Progress Report, 1964.

Cooney, C.J. and Bates, A.L.: "Environmental Management Measures for Vector Control", Office of Natural Resources, Tennessee Valley Authority, T. USA, 1982.

6**9**4



NAME OF PROJECT	:	Ubolratana Dam Complex
TYPE OF PROJECT	:	Hydroelectric power, irrigation, flood control, fishing and recreation
LOCATION	:	Nam Pong District of Khon Kaen Province in Northeast Thailand
DATE	:	1964-1966 (Ubolratana) and 1964-1970 (Nong Wai Dam - Diversion)
EFFECTS	:	 Righ prevalence of intestinal parasitic infections in both the indigenous population and new settlers: 52-80% infected with helminths, 9-20% infected with protozoa.
		 Prevalence of opisthorchiasis high (27-70%). About 6-7% of fish collected from water beds were infected with opisthorchiasis metacercariae.
		o Some evidence of leptospirosis in man and rodents.
		 Many cases of eosinophilic meningitis admitted to provincial hospital from the Dam region.
		 No evidence of human schistosomiasis.
		o No evidence of increase in malaria.
CAUSE OF EFFECTS		 Increases in the number of animal reservoirs intermediate hosts and infective agents of endemic diseases. Local fish harbour opisthorchiasis and the local custom of raw fish eating allows this to spread to man. Also increase in numbers of snail hosts of parasites which also attack man.
		• Meningitis was increased by increased presence of rats in new development, which harbour the infective agent <u>Angiostrongylus</u> <u>cantonensis</u> , and increased numbers of the snail vectors, <u>Pila</u> sp.
MITIGATION MEASURE	S:	 Health education programmes in villages to discourage eating of raw fish, and encourage sanitation measures.
		 Malaria Eradication Project of Thailand has been active in the area. (No details available).

A31

.

4

•

.

19

SUCCESS OF MITIGATION MEASURES:		0	Results from a small number of villages indicated great reductions in parasitic diseases following construction and use of hygienic latrines.
		Ō	Low level of malaria indicated success of Malaria Eradication Project.
RECOMMENDATIONS	:	0	Further health education to improve eating habits and general nutrition.
		0	Further research into variations in eating patterns is required.
REFERENCES	:	in Sta	suta, C.; "Ubolratana Dam Complex, Thailand", anley, N.F. and Alpers, M.P. (Eds.), Man-made and Human Health, Academic Press, London,

i fer

NAME OF PROJECT :	Kisumu Rice Irrigation Schemes
TYPE OF PROJECT :	Irrigated agricultural development
LOCATION :	Kisumu, Kenya
DATE :	Pilot schemes in operation from 1970
EFFECTS :	 Increased incidence of certain arbovirus infections, particularly onyongnyong fever, which is endemic. This is part of a general change in the pattern of arboviruses to which man is exposed due to change in mosquito species composition.
	 Increased incidence also of malarial parasites and increased infant mortality.
	 No evidence of schistosomiasis increase.
CAUSE OF EFFECTS :	 Six ecological consequences of irrigation were identified as affecting mosquito populations:
	 simplification of the environment; increased surface water; higher water table; changes in water flow; climatic changes towards wetter and cooler conditions; human population changes.
	o Simplification of the habitat reduced the total number of animal species:
	 irrigation favoured ground-pool species such as <u>Anopheles gambiae</u> and <u>Culex;</u> <u>Anopheles gambiae</u> is most prevalent in young rice plants and would be further favoured by change to two rice crops per year.
	o Higher humidity in the atmosphere above rice fields also favoured mosquito survival and increased longevity, thus increasing the chances of an individual surviving to bite more than once and transmit disease from one vertebrate host to another.
MITIGATION MEASURES:	From outset of the scheme irrigation water was treated with molluscicide 'Frescon' to control schistosomiasis snail-hosts.
SUCCESS OF MITIGATION MEASURES:	Very few Bulinus or Biomphalaria snails found in irrigation area. No increase in schistosomiasis recorded.

recorded.

'4 (

:

2

 Further research required into effects of changing plant distribution and abundance on mosquito species composition.

`

- Prior study of effects before changes to environment are made.
- Study of effects of agricultural practice on mosquito numbers.
- o Good land management and irrigation control to reduce mosquito increases.
- Study of effects on other vertebrate hosts of human parasites.
- Study of human factors (housing, sanitation) affecting mosquito populations.

(These recommendations were taken up and a largescale health study, the Kisumu Study, was instituted).

REFERENCES

Surtees, G.; "Effects of Irrigation on Mosquito Populations and Mosquito-Borne Diseases in Man, with Particular Reference to Rice Field Extension", in Environmental Studies, Vol. 1, pp. 35-42, 1970.

Simpson, D.I.H.; "The Kisumu Study", in Stanley, N.F. and Alpers, M.P., Man-made Lakes and Human Health, London, Academic Press, 1975.

NAME OF PROJECT	:	Blue Nile Irrigation Projects Gezira-Managil and Rahad Scheme
TYPE OF PROJECT	:	Water conservation and irrigation
LOCATION	:	Sudan
DATE	:	Gezira-Managil begun 1925 completed 1960 Rahad begun around 1975 completed 1982
EFFECTS	:	Increased infection rates of <u>Schistosoma mansoni</u> from 5% of population in 1944 up to 80% in 1973. Schistosomiasis currently affects around 50% of the population.
		During initial stages of the development, between 1925 and 1935 there was a major increase in malaria.
CAUSE OF EFFECTS	:	 Provision of slow flowing water in irrigation channels favouring the vector snail.
		o Increase in human water contact due to the irrigation scheme.
		o Increase in population in irrigated areas.
		 Early build-up of malaria due to influx of farmers from infected areas.
MITIGATION MEASURE	3S :	Establishment of Blue Nile Health Project. The control programme, run by the National Coordination Board, included the following integrated control measures:
		 extensive community education; chemotherapy for schistosomiasis control; medical treatment of diarrhoeal diseases; malaria treatment based on laboratory diagnosis; use of chemical, biological and environmental methods for mosquito and snail control (£1 million per year spent on molluscicides); extensive improvements in domestic water supply to reduce man/water contact; construction of pit latrines; community action on drainage and sanitation.
SUCCESS OF MITIGATION MEASURE	S:	 Reduction in locally acquired schistosomiasis infections, and prevalance of infection imported from other endemic areas reduced by 50% within the new Rahad zone. No evidence of locally acquired infections in a study of 3000 school children. Following use of molluscicides no infected snails were found

in this zone during 1981.

۰.

4

•,

 ${\bf v}_i$

- NJ

- Schistosomiasis still endemic in Gezira-Managil zone.
- Within all zones the use of anti-malaria insecticides (within houses) and larvicide, and presumptive treatment with chloroquinone maintained malaria transmission at a low level.

Prevalence of the parasite in children ranged between 0.4% to 1.4%.

Widespread resistance of the mosquito Anopheles arabiensis to malathion required a new insecticide - fenitrothian.

RECOMMENDATIONS

2

:

o

- Full implementation of the Blue Nile Health Project with continuous monitoring of its success.
- Replacement of chemical control with alternative vector control measures such as environmental and biological control of snails and mosquitoes, improvement in basic health services, permanent modification of agriculture and domestic water use and changes in human behaviour.

REFERENCES

Amin, M.A.; "Schistosomiasis in the Sudan", in Arid Land Irrigation in Developing Countries, Worthington, E.B. (Ed.), Pergamon Press, Oxford, 1978.

Panel of Experts on Environmental Management for Vector Control (PEEM), Report on the Second Meeting, Nairobi, 14-20 September 1982, WHO, Geneva, 1982.

NAME OF PROJECT	:	Soe Dam
TYPE OF PROJECT	:	Reservoir
LOCATION	:	Upper Region of Ghana
DATE	:	1965
EFFECTS	5	Increase in prevalence of onchocerciasis. Prior to construction the nearest breeding place for the vector <u>Simulium damnosum</u> had been 14 miles to the South.
CAUSE OF EFFECTS	:	 Fast flowing water in the dam spillway (3.5 to 4.3 feet/sec) favoured Simulium breeding.
		 The concrete of the spillway provided a suitable support for the Simulium eggs.
		 Larvae were able to migrate to areas of higher water velocity when water flow decreased.
		 Non-submerged pupae hatched when the surrounding air was sufficiently humid.
MITIGATION MEASURE	: :	The following methods were used:
		 Stiff brushes to remove <u>Simulium damnosum</u> larvae from the concrete face above the water line.
		o 5% DDT sprayed on the concrete against attached larvae.
		0.1 ppm DDT in form of an emulsion added to the water.
		o Variations in water flow.
SUCCESS OF MITIGATION MEASURE	S:	All methods had some success (not specified)
RECOMMENDATIONS	:	None made
REFERENCES	•	Burton, G.J. and McRae, T.M.; "Dam Spillway Breeding of <u>Simulium damnosum</u> Theobald in Northern Ghana", <u>Ann. Trop. Med. Parasit.</u> , 59, p. 405-411, 1965.
		Lewis, D.J.; "Some Recent Observations on African Simuliidae", <u>Proc. 11th Int. Congr. Entomology</u> , Vienna, 1960, 3, p. 131, 1962.

¢.

+;

(۴)

3


.



NAME OF PROJECT	:	Ord River Dam
TYPE OF PROJECT	:	Irrigation, power and tourism
LOCATION	:	East Kimberly, Northern Australia
DATE	:	Completed 1963
BFFBCTS	:	 Changes in bird-mosquito-arbovirus-man equilibria. So far, no major increase in human disease had occurred.
		Malaria and schistosomiasis are not currently found in the area, though species capable of acting as vectors are present.
CAUSE OF EFFECTS	:	o Changes in the environment resulted in ecological and evolutionary changes in the prevalence of various arboviruses.
		Anopheles sp. capable of carrying malaria parasites was found to be present in the area.
MITIGATION MEASURE	S:	No measures suggested
SUCCESS OF MITIGATION MEASURE	s:	No information available
RECOMMENDATIONS	:	o Continual surveillance of malaria and arbovirus situation.
		o Identification of freshwater molluscs to determine whether they can act as intermediate hosts for schistosomiasis species.
REFERENCES	:	Stanley, N.F.; "The Ord River Dam of Tropical Australia", in Man-made Lakes and Human Health, Stanley, N.F. and Alpers, M.P. (Eds.), Academic Press, London, 1975.


ç.

4)



NAME OF PROJECT Aswan High Dam/Lake Nasser : TYPE OF PROJECT Hydro-electric power and irrigation, with : additional fishing and recreation at Lake Nasser LOCATION Upper Egypt and northern Sudan : DATE 1960 to 1969 : EFFECTS : 0 A 10-fold increase in urinary schistosomiasis Schistosoma haematobium giving an infection rate of 100% in some communities. Introduction of Schistosoma mansoni, intestinal schistosomiasis, and its increase to high levels of incidence. Increases in malaria currently limited by 0 confinement of Anopheles gambiae to Southern Sudan. However, should the species be introduced, environmental conditions would favour its expansion. CAUSE OF EFFECTS Creation of conditions for transmission of : ο waterborne diseases in a previously arid area, through water being constantly available. In agricultural areas irrigated by water from the dam, change from periodic to perennial irrigation greatly increased the prevalence of schistosomiasis. Increased human contact with water ο facilitated increased incidence of the disease. Large scale snail control was estimated to be MITIGATION MEASURES: 0 not economically feasible due to the extensive shoreline zone. No data available SUCCESS OF MITIGATION MEASURES: Careful and comprehensive planning involving multi-RECOMMENDATIONS : disciplinary studies on the natural environment and modifications brought about by the projects, as well as on the human aspect in relation to adaptability to new environment. Brown, D. and Deom, J.D.; "Summary: Health Aspects REFERENCES : of Man-made Lakes", in Ackerman and others (Ed.), Man-made Lakes: Their Problems and Environmental Effects. American Geographical Union, 1973. Farid, M.A.; "The Aswan High Dam Development Project", Stanley, N.F. and Alpers, M.P. (Eds.), in Man-Made Lakes and Human Health, Academic Press, London, 1975.

A41



NAME OF PROJECT : The Volta Dam TYPE OF PROJECT Hydro-electric power, fishing, navigation, 2 irrigation LOCATION : Ghana DATE Begun 1962, Lake Filled 1967 : EFFECTS Extension of mosquito breeding habitats (but • 0 malaria was already endemic). ο Significant increase in urinary schistosomiasis from 3% to 70% in surrounding villages. 2 million people had the disease. ο Reduction in the prevalence of onchocerciasis above the dam. Reduction in Trypanosomiasis. ο ο Creation of opportunities for the spread of yellow fever. CAUSE OF EFFECTS Provision of breeding sites for the most : ο important malaria vector Anopheles gambiae due to the extensive shoreline (6400 km). This species has a wide range of breeding habitats including shallow waters which would exist in parts of the littoral zone and in isolated pools near the shore. Schistosomiasis, originally only sporadic, 0 was encouraged by the environmental conditions created by the lake: slow water flow, preferred by the vector snail; establishment of aquatic plants which support the snails and their eggs. In particular the species Pista stratiotes, Salvinia nymphellula, Lemnna sp. and the submerged plant Ceratophyllum demersum were responsible for harbouring many snail species especially Bulinus truncatus rohlfsi host of Schistosoma haematobium resulting in an urinary schistosomiasis epidemic; movement of large numbers of people to

 movement of large numbers of people to the lake, taking advantage of the productive fishing has greatly increased human-water contact;

- <u>Simulium damnosum</u> breeding sites flooded. Absence of moving water further prevented breeding;
- inundation of tsetse fly (trypanosomiasis vector) breeding areas initially reduced its population;
- the yellow fever mosquito <u>Aedes aegypti</u> breeds in discarded containers and pans. Although the lake itself would not create conditions favouring increased incidence, it was feared that the movement of people to the shore would encourage breeding.

MITIGATION MEASURES:

a

- Herbicides used locally to control the weeds which supported the vector snails for schistosomiasis.
- Widespread measures for snail control considered unfeasible due to the extent of the shoreline.
- Prevalence of schistosomiasis was lower on the eastern shore due to the steep unprotected shoreline which discouraged weed growth with which the snails are associated.
- Fluctuations in the water level to control the vector snail were considered unfeasible due to the size of the lake and also because this would provide habitats for <u>Anopheles</u> gambiae.
- SUCCESS OF Herbicides succeeded in removing weeds from the MITIGATION MEASURES: Herbicides succeeded in removing weeds from the people to these areas. However submerged weeds survived away from the shoreline and it was feared that the incidence of schistosomiasis would increase due to the higher human population density.
- **RECOMMENDATIONS** : O Discourage human access to the lakeside by the provision of alternative and conveniently placed water supply systems in villages.
 - Health education programmes to complement the above measures.

د:

- Improved sanitation, preventing human wastes
 reaching the lake or its tributaries.
- o Routine medical surveys.

4,

A44

- Continual surveillance and assessment of ecological changes.
- o Multi-disciplinary approach should be adopted to dam design.

REFERENCES

5

۲

: Obeng, L.E.; "Health Problems of the Volta Lake Ecosystem", in Stanley, N.F. and Alpers, M.P. (Eds.), Man-made Lakes and Human Health, Academic Press, London, 1975.

Obeng, L.E.; "Should Dams be Built? The Volta Lake Example", Ambio 6(1), pp. 46-50, 1977.

Rosenfield, P.L.; "The Management of Schistosomiasis", Resources for the Future, Washington, 1979.

A45

Acheloos Water Development Scheme Irrigation Scheme

LOCATION : Thessalian Plain, Greece

:

:

DATE : 1981

NAME OF PROJECT

TYPE OF PROJECT

- EFFECTS : O Increase in abundance of mosquitoes (though not carriers of malaria)
 - Possible immigration of foreign workers infected with malaria
 - o The two factors above may result in an increase in malaria
 - Possible increase in arbo viruses, carried by mosquitoes and migrant birds (via mosquitoes to man)
- CAUSE OF EFFECTS : o Although malaria has been eradicated, the chief vectors, <u>A. superpictus</u> and <u>A.</u> <u>sacharovi</u>, remain in large numbers. An increase in the mosquito population will be encouraged by the impounding of water, providing a suitable breeding habitat.
 - Workers from malarious countries will be attracted into the area by employment opportunities
 - Mosquitoes and migrant birds will be attracted to the water development area

، فهر

- MITIGATION MEASURES: Public authorities are aware of the possibility of re-establishment of malaria from imported cases. Careful malaria surveillance is carried out.
- SUCCESS OF : Although there are imported cases of malaria MITIGATION MEASURES (many of which are unreported) no cases of indigenous malaria have arisen from these. So far control has been successful.

RECOMPLENDATIONS : None made

REFERENCE Environmental Resources Ltd, 'Preliminary Environmental Impact Assessment of the multipurpose Water Development Scheme in Thessalia /Acheloos', Report for WHO, April 1980.

NAME OF PROJECT : St. Paul River Development

TYPE OF PROJECT : Hydroelectric Power Scheme

LOCATION : Liberia

DATE : 1982

Y)

 (\mathbf{v})

EFFECTS : o Increase in the incidence of malaria

- o Possible increase in onchocerciasis
- Increase in the incidence of schistosomiasis, particularly Schistosoma haematobium
- CAUSE OF EFFECTS : O
- Malaria is already holoendemic in Liberia (ie a large proportion of the population harbour the parasite). The impounding of water would extend the mosquito breeding habitat favouring an increase in transmission of the disease.
 - Onchocerciasis is already widespread in Liberia, particularly in the St. Paul area (50% of the population being carriers of the parasite). The provision of rapid waters associated with the spillways of hydroelectric developments would encourage breeding of the vector fly (Simulium sp).
 - Extension of the habitat of the vector snail <u>Bulinius globosus</u>. At the moment, the distribution of the vector snails and consequently the transmission of the disease is limited.

MITIGATION MEASURES: Active research and clinical programmes aimed at the prevention and cure of onchocerciasis.

SUCCESS OF MITIGATION MEASURES:

No data available

RECOMMENDATIONS : None made

ο

REFERENCE :

Liberia Electricity Co. 'St. Paul River Hydroelectric Development, Feasibility Study. Vol. IV ; Environmental and Socioeconomic Considerations'. Chas. T. Main International Inc., Liberia, Oct. 1982. ANNEX 2

÷

.

7

сţ.

.

Review of EIA Guidelines and Methodologies

.

INTRODUCTION

In the following pages a number of published reports are reviewed, which aim to give guidance on procedures and methods for EIA.* We have noted where guidance is given on:

- o methods for identification of impacts using checklists, matrices and networks;
- o methods for prediction of the magnitude of impacts;
- o methods for assessing the significance of impacts using verbal rating scales, ranking and scoring. Where methods of scoring and weighting (or alternative approaches) for identification of the preferred alternatives are described these are noted.

Various examples illustrating guidance from these sources, are presented in the Attachments in this Annex.

Examination of the practical successes and failures of the various approaches described leads to a number of key conclusions and recommendations concerning EIA methods:

- i. EIA comprises three main phases:
 - identification of impacts to be studied; this requires examination of alternatives and their interactions with the environment as it develops over time;
 - prediction of impacts: that is determining the nature and extent (or magnitude) of changes in the environment and in human and biological receptors affected by the proposed development alternatives;
 - o organisation and presentation of the results of EIA in a form that is useful to the people who must make decisions about the proposals. This involves assessing the significance of impacts and presenting them in a form so that alternatives can be compared.

An additional stage, not usually addressed explicitly in guidelines and methodologies, in the selection of mitigating measures.

* This review is abstracted from an in-depth study prepared by ERL and published in 1981 [Ref. 21]. Reference is also made to reviews by Clark [Ref. 22], Susskind [Ref. 23], Siu [Ref. 24], Dickert [Ref. 25], Canter [Ref. 26], Warner and Preston [Ref. 27], Bissett [Ref. 28], USACE [Ref. 29], Hobbs and Voelker [Ref. 30], Smith [Ref. 31], Lee and Wood [Ref. 32] and Jain [Ref. 33]. ii.

iii.

Identification of impacts is a key to EIA; if the full range of possible impacts are not identified at the start of an EIA the detailed investigation may take the wrong direction and fail to address key issues until a late stage in project planning, if at all.

Checklists and matrices may provide useful guidance for identification of impacts but they should be used only as a starting point. The range of impacts associated with any development is always unique and it is impossible to be comprehensive in a checklist. They are provided as "aide-memoires" rather than registers of impacts, and should be used within the context of a broad-ranging examination of the specific proposal and the specific environment in which it will be developed.

The definition of categories of impact in an EIA is also important. Different weights can be implicitly placed on particular impact categories according to the level of detail in which they are defined. For example, a single heading "impacts on health" may appear to give lesser weight to health as an issue of concern, than would be the case if a series of different types of health impacts were identified as separate categories.

The user should not be left with the impression that selection of impact categories was an arbitary procedure, nor that impacts were ignored because they could not be measured or quantified.

This problem should be explicitly recognised in defining impacts and reference to a variety of checklists in which impacts are specified at different levels of detail may help the EIA team to identify those categories most appropriate to their particular application.

iv. Prediction is a key stage in EIA, but in many circumstances objective, value-free prediction of the magnitude of impacts is not possible.

There are two reasons for this:

firstly, the environment is a complex, dynamic system involving interactions that are difficult to determine and often poorly understood. As a result, prediction frequently requries an expert to make judgements about relationships within the system, about how these may change in the future and about the effect of the proposed activity. Experts may differ in their assessment of future impacts;

 secondly, the changes that are of particular interest and relevance to the affected community and the decision maker may not be those that can be directly related to measureable or predictable changes: e.g. loss of attractive landscape cannot be measured objectively. In order to predict such impacts value judgements must be made.

In selecting methods for predicting effects and in presenting their results, these two points need to be recognised and their implications for the accuracy and reliability of predictions should be explained. The methods used, or the expert advice sought, to predict effects should be described so that the results can be evaluated and tested.

v. Guidelines and methodologies on organisation and presentation of the results of EIA focus on:

 \mathbf{a}

· •

- A. methods of presenting the results;
- B. types of information that should be highlighted in the presentation;
- C. methods of summarising the information.
- vi. With regard to Point A, most guidelines advise the use of an impacts versus alternatives matrix approach for presenting the results of EIA. This enables the user to see in a concise format the advantages and disadvantages of the available alternatives. Certain guidelines emphasise the need for a "Comment" column to explain the matrix entries particularly where these are abbreviated.
- vii. The guidelines also identify certain types of information which must be included in presenting the findings of EIA. In particular we may note the following:
 - the matrix should include real information about the magnitude of effects - their size, extent and duration;
 - the impacts on different groups and interests in the community should be identified and evaluated separately to show the extent of impact on each group. Where the final decision will require a trade-off between different impacts this should be made clear;
 - o information should be presented on the different phases of the activity and on indirect, secondary and cumulative impacts;

- o the extent of uncertainty associated with predictions should be explicitly stated. In particular where effects cannot be adequately described because of lack of understanding, information or resources, this should be explained;
- o the information should be organised to highlight the most important impacts associated with each alternative;

័ត

- o the methods used to predict impacts and the criteria used to assess their significance should be described so that their results can be checked and tested. Assumptions and judgements made in reaching the final results should be described and justified;
- o where experts are used to predict impacts, they should be identified and the basis for their predictions should be explained.
- viii. With regard to Point C, summarising the impacts of alternatives usually requires an implicit or explicit assessment of the significance (or importance) of different impacts, so that all the information can be converted onto a common scale. This is usually done by adopting a verbal rating or a numerical scoring system.

In the former all impacts are rated as "high, medium, low" or some equivalent scale, so that a "high" air pollution impact is equivalent to a "high" health impact in terms of their importance to the final decision.

In the latter, impacts are scored on numerical scales (0-10, 0-100, etc.) and multiplied by weights to convert them to a common scale of "impact units". These can then be summed to give a total impact score for each alternative. These approaches enable the EIA study team to identify the "preferred alternative".

Practical experience with scoring and weighting methods indicates a number of underlying problems:

- to use these methods in a comprehensive way requires very substantial amounts of accurate information and resources which are rarely available in practice;
- it is usually difficult for agreement to be reached on the appropriate values for impact weighting; the values arrived at will differ according to the attitudes and expertise of the individuals who select them;

o when scoring and weighting methods are used the amount of information available to the decision maker is reduced; sufficient information may therefore not be available for him to balance the environmental advantages and disadvantages with each other and with other costs and benefits of the proposed development.


Scoring and weighting methods are not therefore recommended for use in EIA.

- ix. Where verbal rating is used to summarise the impacts vs. alternatives matrix, the key issues can be highlighted:
 - o by showing the preferred alternative in each impact category (e.g. by shading);
 - o by flagging very severe impacts;
 - by showing where there is uncertainty about the prediction and assessment of impacts.
- x. The criteria that are used to assess the significance of impacts should be identified. The various guidelines reviewed identify a range of different criteria for assessing significance:
 - which groups in the community and which interests are affected;
 - o the uniqueness of the affected environment;
 - o whether the effect is short or long term;
 - o whether the effect is reversible or irreversible;
 - whether the effect involves commitment of nonrenewable resources;
 - o the controversiality of the effect;
 - o uncertainty about the effect;
 - o whether a precedent is established;
 - o whether protected resources are threatened;
 - o whether environmental standards and objectives are threatened.

The last two which related to compliance with legal standards and goals for environmental protection, establish absolute criteria for the acceptability or otherwise of alternatives. If an alternative does not meet legal requirements then it can be eliminated from the assessment or amended to reduce the adverse impact to acceptable levels.

	IDELINES AND METHODOL		Content
Title Environmental Management for Vector Control [Ref. 1]	Source Jrd Report of WHQ Expert Committee (Technical Report Series No. 649)	<u>0459</u> 1980	Content This report is principally concerned with mitidation of health immacts caused by vector borne disease. The report gives duidance on identification of porential effects, including baseline study requirements and planning of control measures during design, construction and operation. A checklist of major steps for the prevention and control of vector borne disease is included and is reproduced in Attachment 1. No guidance is given on prediction of effects.
Guideiines for Assessing Industrial Environmental Environmental Environmental Criteria for the Siting of Industry [Ref. 2]	United Nations Environment Programme	1980	These duidelines were prepared by UNEP for countries planning to set up and undertake EIA. They advise on various cools for use in EIA including: checklists, matrices and flowcharts for identification of immacts (an example of an actions vs. environmental components matrix is given - see Attachment 2), baseline studies and preliminary assessment, criteria for assessment and summary matrices for presentation. The quidelines include a number of Screening Test Tables identifying motential immacts, information requirements and sources of information. These are reproduced in Attachment 1 and establish baseline information needs for prediction of effects. The quidelines are focussed on industrial development and therefore do not consider water associated health impacts specifically.
Environmettal, Mealth and Ruman Ecologic Considerations in Economic Development Projects [Ref. 3]	World Bank	1974	This handbook was prevared by World Eank to provide guidance on detection, identification and measurement of environmental and related human ecological effects. Guidance is given in the form of checklists of questions about potential immets of different types of development. Fixemples for agriculture and utilities (including dams) are given in Attachment 4. General guidance is given on public health impects and on control of adverse health effects (see Attachment 5).
A Procedure for Evaluating Environmental Impart (Ref. 4)	US Geological Survey: Leopold et al	1971	This remort describes a methodology for ETA. It provides an actions vs. environmental components matrix for identification of impacts and recommends use of this matrix for summary presentation. Each inter- action within the matrix is scored for magnitude and importance on the basis of detailed investigations reported in the environmental impact statement. Actions and environmental commonents which are not important are deleted to give a reduced matrix. No quidance is given on methods of prediction.
A Pronouce for Identification and Control of Assource Degradation and Conflict in Multiple One of the Constal Some [Ref. 5]	Sorvensen, J. University of California (HSA)	1971	This report was prepared for planning purposes. It gives quidance on: the use of networks for identification of environmental effects including higher order and indirect effects (see Attachment 6).
A Verbal Anting System for Environmental Inserts - Toon of Jackson, Ohie [Met. 6]	Environmental Immer Statement on Construction of a Vastewater Tractment Plant, Jackson, Ohio (USA)		As part of this EIA, the EIA team set up a verbal rating scale for use in a summary matrix. This is given in Attachment 7.
An Environmental Evaluation System for Water Resources Planning [Ref. 7]	Battelle Columbus Laboratories: Dee et al. (USA)	1973	This resort describes a methodology for undertaking EIA. It provides: a checklist of environmental factors to be considered in identifying impacts (see Attachment A), a list of variables for measuring environmental effects, a numerical scoring system for impacts (Environmental outlity Units EUN's) and a weighting and summation scheme (Environmental Impact Units EUN's) involving export judgement, for identification of the preferred alternative. No specific guidance is given on prediction of impacts or on methods for weighting although paired comparison and Delphi technidues are sudgested in various supporting references. In a later resort (see next references) the authors concluded that the use of weighting and summation to give composite scores was unsuitable for EIA.
Environmental Quality Assess- ment is Multi- Objective Planning [Ref. 3]	Sattelle Columbus Laboratories; Dake et el, (USA)	1977	This resort describes a methodology for undertaking EIA. It provides: a checklist of environmental factors and advice on use of matrices for identification of impacts, advice on variables for measuring impacts, qualitative criteria for assessment of significance based on a concrot of 'environmental potential' and quidance on a sequence of summary formats for presentation of the EIA results which emphasize the method followed in the assessment.
Optimum Pathway Matrix Analymis and Approach to Environmental Decimion Making [Ref. 9]	Institute of Ecology; Odum et al, (USA)	1971, 1975	This report describes a methodology for environmental decision making. It provides: a checklist of potential impacts, a procedure for scoring effects of alternatives (as ratios to the highest value $ x/x_{mage} $ and weighting to give a total impact score for alternatives). Separate whights are soblied for short term and long term impacts ($W = W_{SE} + 10W_{TE}$). The methodnlogy expressive provides for semilivity analysis to test the reliability of results.
The Mater Resources Assessment Rethodology [Ref. 10]	US Army Corps of Engineers: Solomon et al	1977	This report describes a methodology for ETA of water resource developments. It provides a method for numerical scoring, weighting and summation for identification of the "preferred alternative". Perticular attention is given to methods of obtaining weights by peired comparisons of alternatives. No guidance is given on identification or prediction of impacts.

ANALYSIS OF TIA GU Title	Source	Pate	Content
A Comprehensive Methodology for Assessing Environmental Impact (Ref. 11)	Sondheim, S.W.	1978	This report describes a methodology for EIA. The methodology incorporates a scheme for scoring and weighting to identify the "preferred alternatives". Immacts are scored by expert panels and weighted by representatives from interest groups. No guidance is given on identification or prediction of impacts.
The Numeric Weighting of Environmental Interactions [Ref. 12]	Lands Directorate, Environment Canada; Ross et al	1976	This report describes a methodology for EIA. A checklist of inter- actions between different components and the environment is set up by using a matrix of environmental components versus environmental components. Higher order interactions were identified by powering the matrix. Ways in which the proposed activity can affect these environmental interactions are identified and the potential inter- ference is scored on a 4-point verbal scale (no noticeable disruption). A ranking of alternatives is recommended bu no quidance is given on methods for achieving this from the scores.
Environmental Impact Assess- ments by Use of Matrix Diagrams [Ref. 13]	Alabama Develop- ment Office: Kyde et al (USA)	1974	The report describes a methodology for EIA. It advises use of an impacts vs. alternatives matrix to summarise findings, and verbal rating of impacts with direct conversion to numerical scores (-3 = major adverse impact; +3 = major beneficial impact). The "oreferre alternative" can be identified by summing scores. There is no explicit scoring and weighting. No quidance is given on orediction of impacts.
Nationai Environmental Policy Act Implementing Procedures (Ref. 14)	US Bureau of Land Management, Dept. of the Interior	1980	The quidelines were prepared for BLM activities subject to EIA. They provide quidance on: identification of impacts using checklist and matrices, the types of alternatives to be examined, the selection of variables and methods for predicting impacts, verbal scales and critaria for assessing the significance of impacts and presentation of EIA results in summary matrices. The handbook provides A series of worksheets to be completed during an assessment.
Interis Guide for Environmental Assessment [Ref. 15]	US Dept. of Housing and Urban Development	1975	The quidelines were prepared for HUD activities subject to STA. They provide duidance on: a checklist of environmental components and sub-components to be considered in identifying impacts, methods for predicting impacts including advice on necessary expertise and information, verbal scales and criteria for assessing the significance of impacts and a surmary matrix format for orsentation of ETA results. Extracts concerning the use of a checklist for identification of impacts, verbal scales and summary presentation are included in Attachment 9.
Federal Environmental Assessment Review Process Guide- lines [Ref. 16]	Pederal Environ- mental Assessment Review Office, Canada	1979	The quidelines were prepared for initial screening of projects subject to the federal procedure. They provide quidance on: identification of impacts using "actions vs. environmental effects" matrices and criteria for assessing the significance of impacts.
Hethodological Guide for Assessment of Effluent Treatment Plants [Ref. 17]	Ministry of the Environment, Central Workshop, France	1979	The guidelines were prepared for EIA of sewage treatment and dispose activities. They provide guidance on: identification of impacts using a checklist of potential impacts, techniques and methods for investigation of impacts and advice on mitigating measures.
National Environmental Policy Act Process Rules [Ref. 18]	US Forest Service, Dent. of Agriculture	1980	The quidelines were prepared for HSPS activities subject to ETA. They provide quidance on: identification of impacts using A checklist and criteria for assessment of significance. The list of criteria for assessment of significance is given in Attachment 10.
Assessment of Rajor Development Projects [Ref. 19]	PADC University of Aberdeen, for the UK Dect. of Environment	1980	The quidelines were prepared for ad hoc implementation of TIA. They provide quidance on: identification of impacts using checklis and matrices, checklists for prediction of impacts, methods for prediction of impacts, criteria for assessment of significance and use of summary matrix format for presentation of results.
A Comprehensive Prasework for Appreisal of Trunk Roads [Ref. 20]	The Leitch Committee, UK Dept. of Transport	1979	The guidelines were prepared for the Dept. of Transport to advise o methods of appreciating alternative highway proposals. They provide guidance on: issues to be considered in the assessment, variables for measurement of impacts and a summary matrix format for presentation of results. This includes provision for highlighting impacts on different interest grouns and for a comment column noting further relevant information (see Attachment 11).



в9

CHECKLIST OF MAJOR STEPS FOR THE PREVENTION AND ATTACHMENT 1: CONTROL OF VECTOR BORNE DISEASES AT EACH PHASE OF WATER RESOURCES DEVELOPMENT PROJECTS

Planning phase

(1) Review of existing information on health and related subjects

- (a) Epidemiology: morbidity and mortality rates, geographical distribution, vector ecology.
- (b) Health and medical services: facilities, staff, special projects and programmes; degree of development, capacity and coverage.
- (c) Human population and its characteristics: agricultural, migrant, nomadic, etc.; population growth, importance of migratory movement, displacement within the project area.
- (d) Cattle: numbers and economic importance, prevalent diseases
- (e) Community and housing patterns: location, design, construction materials.
- Water supply, excreta and wastes disposal facilities. ŝ
- (g) Climatic patterns: temperature, rainfall, humidity, wind, etc.
- (h) Water: surface water and groundwater, quality, pollution. abundance and seasonal variation, floods and droughts, seasonal variation in temperature.
- (i) Soil: physical and chemical characteristics, including permeability, stability, salt content, etc.
- Natural and cultivated aquatic and land vegetation: *(i)* domestic and wild animals.
- (k) Economy: national and local, sources and levels of income.
- Topographical maps: contour lines, roads, villages, etc., of **()** the region and the watershed, design plans of proposed project, etc.
- (2) Surveys: To check existing information or fill in gaps in knowledge; assessment and collection of basic data by specialists
 - Detailed epidemiology of major existing diseases and (a)
 - biology and ecology of principal vectors. (b) Health and medical services, disease and vector control programmes and activities, evaluation of effectiveness and esources.
 - (c) Human and cattle movement: migratory currents, their origin and paths.
 - (d) Sanitation: actual and potential sources of water supply investigation of groundwater sources, actual and potential sources and routes of pollution, practices involving water contact, and methods of excreta disposal, cattle watering and manure disposal.
 - (e) Existing and proposed agricultural crops and practices: irrigation methods, suitable crops, rotation in cultivation and irrigation, use of pesticides and fertilizers, their kind and amount.
 - () Local economy: present status and prospects for future development.
 - (g) Sociocultural patterns: present level and possible disturbance produced by the project.
 - (h) Engineering and operational reconnaissance and mapping for ecological, hydrological, and geological or soil studies.
 - Contact with agencies operating in the project area, their (i) type of activities and possibility of assistance and coordination.
- (3) Decision-making for the prevention and control of diseases
 - (a) Review of project proposals and preliminary designs and options.
 - Identification of existing health problems. (b)
 - Prediction of possible future problems and of their health (c) effects.
 - (d) Determination of the importance and extent of actual and potential health problems to establish an order of priority in prevention and control operations.
 - (e) Feasibility studies of control measures, including cost-effectiveness and cost-benefit analyses.
 - (f) Selection of village sites and types of water supply and excreta disposal installations.
 - (g) Selection of methods of vector and disease control and estimates of manpower and organizational requirements.
 - Organization of field trials and pilot projects. (4)
 - Settlement of displaced and immigrant population and (*i*) estimates for the provision of water supply, sanitation and other health facilities.

Design phase

- (1) Establishment of design criteria to minimize health hazards and to achieve the objectives of the health programme.
- (2) Evaluation of preliminary project designs and alternatives.
- (3) Establishment of proposed practices of water-system management and their effects on vector habitats.
- (4) Preliminary design and options for canal lining overpasses and other health structures.
- (5) Final detailed design of works in the reservoir
 - (a) Shoreline modification and improvement.
 - (b) Clearance and disposal of trees and brush, of man-made structures and fences.
 - Relocation of roads, villages, cemeteries, shrines, etc. (c)
 - Discharge structures sized for water-level regulation and (4) downstream flushing.

(6) Final detailed design of works in irrigation schemes

- (a) Equalizing reservoirs and night-storage ponds, when necessary
- Canals and drains. (b)
- (c) Regulating structures, gates, sluices, etc., and distributing chambers.
- (d) On-farm water use.
- Groundwater use and control. (2)
- (f) Potential for incorporating domestic water supply.
- (7) Final detailed design of measures and works in communities
 - (a) Selection of sites for new communities distant from water sources.
 - (b) Provision of safe, adequate and convenient water supply and sewage disposal systems.
 - (c) Recreation: provision of safe ponds as alternative to infected water bodies, sports grounds, etc.
 - (d) Other protective measures, such as house-screening. surface-water drainage, general sanitation, and public laundry installations.
- (8) Provisions for maintenance activities and their financing.
- (9) Environmental management
 - (a) Regulating structures for measurement and control of water discharge and velocity.
 - Gates required for rapid drying and flushing of irrigation (b) subsystems.
 - Adjustment of water salinity in coastal breeding-sites through (c) the installation and operation of gates.
 - (d) Water-level regulation in small reservoirs by means of automatic siphon spillways.
 - Safe crossings and bridges over canals and drains. (e)
 - Lining of canals and drains, closed or subsurface (f)conduits.
- (10) Enhancement and simplification of chemical and biological control
 - (a) Design of dispensers for chemical application attached to or incorporated into regulating structures, metal rakes and screens against snails.
 - (b) Access roads and paths for surveillance and spraving, clear water lanes and landings for boats.
- (11) Health education of the public and development of community participation.
- (12) Health facilities: dispensaries and hospitals.

Construction phase

- (1) Health protection of the construction labour force.
- (2) Special facilities for disease control and treatment at the construction site.

24

r;

- (3) Adequate housing and sanitary facilities for construction workers and their families.
- (4) Surveillance of infections in imported manpower and local population.
- (5) Monitoring, vaccination, treatment of local population and elimination and control of endemic diseases, especially those with potential for intensification with project operation.
- (6) Environmental protection, erosion, spillage, air and water pollution, disposal of wastes, aesthetic alterations, etc.
- (7) Inspection to ensure that construction is carried out according to health designs.
- (8) Health education of the public and development of community participation.

Operations phase

- (1) Allocation of funds, assignment of staff and implementation of disease control programmes.
- (2) Surveillance, screening and treatment of infected persons.
- Establishment of rule curves and schedules for the control of mosquitos, snails, flies, weeds, etc.
- (4) Establishment of practices and schedules for water-level regulation,
- (5) Maintenance and modernization of structures and other works.
- (6) Application of chemical and biological methods for vector and weed control.
- (7) Drainage of all water collections around the reservoir.
- (8) Prevention and correction of excessive scepage.
- (9) On-farm water management.
- (10) Operation, maintenance, improvement and development of water supply and sewage disposal systems, general sunitation.
- (11) Health education of the public and development of community participation.
- (12) Evaluation of vector and disease pattern changes, efficacy of control programmes, study and implementation of amendments or alterations to improve results.
- (13) Preparation of periodic and special reports for information purposes.
- Source: World Health Organisation. Environmental Management for Vector Control: 3rd Report of the WHO Expert Committee. Geneva: WHO, 1980. WHO Technical Report Series No. 649.

ATTACHMENT 2 AND 3: SCREENING TEST AND BASELINE SUMMARY TABLES FOR ENVIRONMENTAL IMPACTS OF INDUSTRIAL DEVELOPMENTS

SCREENING TEST TABLES

A4.1.1	Climate and Air Quality
A4.1.2	Wates
A4.1.3	Geology
A4.1.4	Soils
A4.1.5	Ecology
A4.1.6	Environmentally Sensitive Areas
A4.1.7	Land Use and Land Capability
A4.1.8	Noise and Vibration
A4.1.9	Visual Quality

Each of the 9 accounting test tables gives examples of:

- the SUBELEMENTS of each environmental element.
- the POTENTIAL INFACTIS) for each subelement questions designed to indicate the most important potential environmental problem associated with the subelement.
- REQUIRED INFORMATION types of data and knowledge required to undertake an essessment of the probable severity or importance of the impact(s) for that subelement.
- the SOURCE OF INFORMATION organisations and/or materials (maps, reports, etc.) from which relevant data or information may be sought.

BASELINE SUMMARY TABLES

÷

A4.2.1	Climate and Air Quality
A4.2.2	Water
A4.2.3	Geology
A4.2.4	50110
A4,2.5	Ecology
A4.7.6	Environmentally Sensitive Areas
A4.2.7	Land Use and Land Capability
A4.2.8	Noise and Vibration
A4.2.9	Visual Quality

Each of the 9 baseline summary tables gives examples of:

- the SUBELEMENTS of each environmental element.
- the OBJECTIVES basic reasons for including the aubelement in an environmental assessment.
- the REQUIRED INFORMATION/SPECIALIST(5) types of data required to undertake an environmental assessment and the type(s) of specialist(s) or expert(s) recummended for more in-depth analyses.
- the METHODOLOGY process or technique by which input information is translated into environmental assessment information.
- the FINDINGS/HEASUREMENTS information providing a basis upon which to address the problems raised by the screening tests.

SCREENING TEST TABLE

A4.3.1 CLIMATE AND AIR QUALITY

Subelament	Potential Impact(a)	Bequired Information	Sources of Information
Mindi directions and speed	Will the project (structure and stea) modify the local wind behaviour, e.g. channailing of wind, obstructus, scol Mill the project be placed in a "high tink" steap	Wind opende and direc- tione, including unuswil conditions - tornedee, stc. Neight of structures.	Meteorological recorde; estating regidents in area. Developer.
Precipitation/ humidity	Will the project have an impact upon the local precipitation/ humidity pattern? Will the project be sited in a "high risk" area?	Presipitation/humidity data including unusual conditions - flach flaods, stc.	Meteorological Tecords; existing Tesidents in area.
Temperature	Will the project have an impact upon the local temperature pattern?	Temperature data, Including entremes.	Meteorological recorde.
Air quality	Will the project generate bod disperso atmospheric pollutante? Will the project generate any intenes odours?	Estimate of atmospheric pollutent ariselone from point sources (stacks, etc. area ources (packing Songs) and line sources (transportation), estimate of total eniselone burden; fugi- tive emissione from bulk loading and headling facilities, estimate of uniseline or pereistent odours.	Air pollution expert

r

\$

BASELINE SIMMAY TABLE

A4.2.3 CLINATE AND AIR QUALITY

Subelement	Objectives	Required Information/ Specialist(s)	Hethodo) ugy	Findings/ Neasuraments
Windi directions and speeds	Protection of life and · structures/ materials	Mind rose; historical wind direction and epecd; unusual con- ditions - hurricanes, termados, high winds; ea hrosse conditions. Mateorologiat	Location of eiter estimate risk potential; messurement of micro-climate.	Risk of occurrence, frequency and magnitude, nature and character of micro-climate.
Precipitation/ humidity	Protection of life/humen health	Precipitation/ humidity data/ unuswal conditions - flash floods, very high rainfall, hall. fog, spow, Mateorologiat	Location of site; estimate fisk potential; massurement of micro-climate.	Risk of unvsual conditions; nature and character of micro-climate,
Teapo raturo	Protection of life/human health	Temperature date; unusual conditions - extreme in temperature; beat domeial; frequency and extent of temperature inversions; valley doumwash conditione; vastilation potential; Meteorologist	Location of Alter adlimate fiek potential; medurement of micro-climate.	Rish of unusual Conditions: nature and character of micro-climate.
Air Quality	Protection of human health protection of wildlife, amonity and materials,	Ambient air quality. including existing air politeint joading - inc gates - from present and predicted sources in the area. Air poliution espert.	location of site: sonitoring and resourcement of amount air quality: trends in air quality: acentometer and c.dormeter.	Concentration of air follutents lin ppm or tq/x ¹] on aits and in atea: type and intensity of odour,

3

 \mathcal{D}

BACELINE CUMARY TABLE

.

ŧ

A4.2.2 WATER

SCREENING TEST TABLE

÷

.

*

44.1.2 WATER

Subelement	Potential Impact(s)	Required Information	Sources of Information
Hydrological balance	Will the project alter the hydrological balance?	Extent of project; source of water - ground or other. Importance of groundwater in maintain- ing area rivers, etcama, lakes, ponds. wells, flora and fauna.	Developer Hydrologist/ hydrogeologist
Groundwster regime	Will the project affect the groundwater regime, e.g. in terms of quality, quantity, depth/gradient of water table and direc- tion of flow? will alterations to water table depth alter structural qualities of soil? Will dewatering methods be necessary to undertake excession?	Extent of project; source of water supply wate diaposal practices; grouposed surface cover. Ground conditions - perme- ability, percolation. water table, location of recharge area, slope proximity to streams or other waterbodies.	Developer Geological maps/ aurvey: local weil-drillars; #oile engineer. -
Drainagé/channal - pattern	Will the project impede the natural drainage pattern and/or induce alteration of channel form?	Existence, nature and pattern of drainages soil characteristics.	Site visit; geological maps.
Sedimentation	Will the project induce a major sediment influx into area water bodies?	Location of construction and cleaning activities. Erasion potential of site soils. Direction of runoff flow, & slope on site. Trosion and mediment control plan for site.	Developer Soile surveyor Site visit; topographical map Developer
Flooding	Will there be risk to life and Materials due to flooding?	Extent of project; 100-year flood plaim.	Developer Geological survey
Water quality	Does potable water supply meet established atandards - MMO, etc? Will receiving waters meet established standards? Will waters be adequately accom- modated and treated? Will groundwater suffer	Mhether existing water quality meets standards for intended usage capacity of wates treat- ment plant/severas system to accommodate project wates. Water disposal plan; source of wates.	Health/waste disposal authorities Developer
	contamination by surface sampage, intru- sion of saline or polluted water?	Location of groundwater recharge.	Hydrologist/ hydrogeologist
Surface Waters	Will the project impair existing sur- face waters through	Location of project; location of construction and clearing activities.	Developer
	filling, dredging, water extraction or discharge; waste dis- charge or other detri-	Source of water supply and site of waste disposal: dams/obstruc- tions; flow character- istics over an extended	Civil angineer/ hydrologiet
	mental practices? Will recreation or addithetic values be endangered? Will the project affect dry weather flow characteristics?	period. Ecological characteris-	Aquatic bio- logist - Area survey

Subelement	Objectives	Required information/ Specialist(s)	Methodology	Findings/ Measurements
Hydrological balance	Protection of plant and animal life; protection of water supply for domestic and industrial heeds.	Inflow of groundwater - infiltration from precipitation and surface water bodies; underilow; lakkage through confining layers, etc. Outflow of groundwater - Geepage inic surface water bodies: underflow; water withdrawal, etc. Construction and surface Gowering; groundwater estraction. Hydrogelogias.	Determination of hydrological balance	Alteration of hydrological balance
Groundwater regime	Protection of groundwater supply for industrial needs: human haalth and aafety: protection of plant and animal life,	Nature of waterbearing strata: gquifar presence and source - type of recharge and flow: water table; eveporation loss. Project activities - water demand, foundations, waste disposal practices. Hydrologist/ hydrologist/ hydrologist/ geotecnnical enginest/engineering geologist/chemist	field and laboratory testing; aquifer pump tests; analysis of alteration of flow direction by pumping or construction; pistometric mapping or radioactive/ Chemical tracing.	Water quality; permedbility; percolation; details of aquifer; impact on groundwater quality, recharge flow direction, etc.
Dreinage/ channel pättern	Protection of plant and animal life; human safety; Protection of land.	Project activities in headwater and/or Catchment areas; construction on or near channal; soil erosion potential; map of drainage pattern. Hydrologist,	Estimate increase in inpervious covaring; predict effects on channel patterns and profile via estimated acdiment yield in the channel.	Modification of runoff pattern: Changem in channel pattern, profilm and gradient.
Sedimentation	Protection of human health and plant and animal life; drainage basin protection.	Soil erosion potential: drainayn basin maps: & slope and distance to waterway: precipitat- ion intensity: durat- ion of construction; soil protection.	Minimum buffer strip ciuation; universal soil loss equation.	Width of buffur strip: sediment yield (tonnes/ hectare/year),
Flooding	Human safety: protection of plant and animal life and structures /materials.	Location of site and flood plain(s): nature and catent of construction activities - bridges, water front development, flood- way excavation and control measures: leeves, flood walls; increase in impervious surfaces; obstruction of drainageway, etc. Hydrologues/civil engineer.	Locate development 916 in crojonal flood plain map. pilot study of construction effect on flood characteristics: hydrawilc and hydrologic analysis: ecological survey.	Floud Fisk: increased runoff end resulting flood levels.

.

.

ATTACHMENT 2 AND 3 Continued

44.2.2 Cont'd

•

٠

٠

.

•

.

₹:

5

Subelement	übjectives	Required Intornation/ Specialist(s)	Nethodology	Findings/ Neasurgments
Weter quality	Protection of human health and equatic life	Existing votof quality: possible sources of pollution: tunoff. leakage from veste trausant sugges of pollutants. intrusion of pollutants. intrusion of pollutants. coppolluted vester: Coppolities vestig aquatic biologist; vester pollution control engineer; isnitary and civil angineer.		Potential for degredation of weter quality; asfety of potable water.
Surface Watere	Protection of: plant and animal life: water supply for domestic and industrial needs: natural water purification systema: groundwater recharge and discharge; and casthetic values.	Location of surface waters - streams. rivers, ponds. lakes. etc; surface water yolums. [low rates. frequency and duration of sessonal variations: 7-day. 10-year Low flow; reclogical characteristics; recreation and assibutic "umes", Hydrologist/scologiat	Messure prominity of site to surface waters field messurement of volume. Tate and direction of water movement; categories of water usage, ecological assessment - see ECOLOGY.	Potential modification of volume, rate and direction of water movement: impact on acological charactari degree and type of water yange.

जे 🕴

BASHLIDE PLANKEY TABLE

٠

•

۰,

A4.2.3 GEOLOGY

Required inturnation/ Specialist(s) l'indings/ Subelement Cujectives Methodology Measurements Unique/special Preservation Stratigraphy. Geological survey/ fusignation of of educational. landtorms. scientific Geologist/engineering unique/special features features mapping. and aesthetic geologist interest Tectonic/ Seismicity study/ statistical Human Safety; Location of site Seismic risk in 8013810 avoidance of in relation to terms of fisk activity and structural/ seismic features/ analysis of zone index or seismic date and volcanic meterial known seismic events frequency and volcanic eruption ACLIVILY and volcanic damage. Intensity eruptions potential Engineering/ geologist/ seismologist Location of type and quantity of deposits. Geologist/ mineralogist Numeral survey/ Mineral Protection of Type, quantity and economics of mapping: proximity to infrastructure resources resources in potential future removal of mineral resource. conflict with project construction and operation. Qualify/quentify degree of increas-Physical Protection of Rock/soil Degradation/ chemical weathering human bealth classification: decomposition rate: changes in soil/ and safety degree of weathering; ed weathering; analysis (field and laboratory) and the exposure due to natural or constrrock macro- and natural micro-structure: uctional processes. Geologist/ of ground conditreceiving water pH value, teavy enviconment: LODS and prevention of geotechnical engineer structuel/ receiving water metal content. quality: climatic factors. material swelling/ damage : shrinkage potential. protection of water quality. Ground conditons: Lands) i de Human safety. Site investigation: Factor of safety: long- and short-term stability analysis: accial engineering properties of soil protection of rockfall risk; the natural suitable slope environment: or rock; groundwater configurations. regima: slope gradient and length; loads: landslide history: ground avoidance of photography: seismicity study. material/ structural damage. acceleration spectra. Geotechnical engineer engineering geologist Ground conditions: Geophysical survey. Human safety. Subsidence Subsidence potential protection of existing subsidence: proposed mining study of existing subsidence: Jefial and magnitude the natural depth and extent. Geotechnical/mining enviconment: photography. avoidance of engineer: engineering material/ structural quologist damage.

SCREENING TEST TABLE

3

*

A4.1.3 GEOLOGY

Subelement	Potential Impact(a)	Required Information	Source of Information
Unique/speciai features	Will features be affected by project accivities?	Geological features of educational, ecientific, aesthetic and human interest at or adjacent to site; landmarke.	Covernment geological survey; aerial survey; remote sensing; educational/ scientific institution.
Tectonic/seismic activity and volcanic activity	<pre>Is there risk of damage or loss resulting from tectonic/seismic activity and/or volcanic activity?</pre>	Location of project in relation to tactonic/ seismic features (a.g. faults), rock masses (a.g. valleys) and voicanic eruption.	Seismicity studies; geological maps.
Mineral resources	Are there mineral re- sources of potential value close to the project?	Location of mineral sources and current aconomic significances presence of mine, querry or other extractive activity.	Geological maps/ survey. Mining records; minsral resource map.
Physical/ chemical weathering	Will there be an in- crease in rock decomposition/degra- dation as a result of the project?	Existing or exposed rock susceptible to phenomenon at or adjacent to site; water pollution risk.	Geological maps/ survey: environmen- tal scientist; Bining records; developer.
Lands) de	Are there potential dangers related to alope failures or falling rock?	Site location; existing geological/seismic data; existing and proposed alopes on site; existing instability; faulted, jointed or fractured rock.	Developer (site plan); Geological and topographical maps; site visit; seismicity study.
Subșidence	le there risk of major ground subsidence associated with the project?	History of subsidence in vicinity of project; subsurface mining activities - past and present; natural sub- sidence features.	Geological survey; mining recorde/ companies; insurance companies;

918

A4.2.4 SOLE

Required information/ Findings/ Subelessor Objectives Methodology Specialist (a) Heasuramenta Site investiga-tice (full scope); climatic survey; Scosion. Protection of Soil/rock classifi-cation; degree of Soll Loss of surface water unit sediment weathering; topog-Taphy; strength of erotion agencies. quality: pro-tection of the estimate of poten-tial soli lotees. satural es-vironment; avoidance of structural/ material danage. Slope stability NUMAR SACALVI Ground conditional Site investigation, Factor of protection of sadiasering, proper-ties of soll or rock; atabilisty analysis safacy. Ilong and short suitable slope cermi. Configurations Groundwater regina; soil or rock macro-atructure; slope gradient and length; loading. environments avoidance of material/ Setsnicity study. atsuctural damage. Geotechnical engineers angineering geologist Ground conditions: Site investigation: Liquefaction engineering proper-time of soll: relative energy is. Liquefaction Numan safetys protection of the patural environments avoidance of density: cone pene-tration resistance: groundwatef regime. Seismic data. Geotechnical engineer; engineering geologist , material/ atructural damage. Ground conditions: strangih properties of desk study: field stangih properties of desk study: field station cock ground- and laboratory water regime; deismic design data. Generchicit angines; Design. Bearing Human safety: avoidance of CAPACILY structural damage. angineering geologist Site investigation: desk study; field and laboratory work. Design. Ground conditions: Sattlement/ Haturial and Tural and diffconsolidatice AI 4 heave structural atantial. consoliatic. All swelling properties and 'elastic' para-meters for soll or rock; ground water feques; clumatic factors; foadings. damages pro-tection of th sectionents BALUFAL anviconment. Geotechnical engineer Ground conditions: Site investigation: invironmental Earthworks Human safety: angineering procer-ties of soil; ground-water rugine; field and laboratory work; Avoidance of INDACE OF material and Astial photography; binkments, and investigation of Durrow pits. structural andings; slope gradient and length; location of suitable fill caterial. damage. burrow pits. borrow pils. Geotachnical engineer Soll Protection of Physical and chamical Site investigation: Potential for chatacteristics of field and Labora-tory scudies. structure plant and mulification ut animal lifes suil, soil profile 4-114 protection of land and properties VALOE quality.

SCREENING TEET TABLE

84.1.4 501L

Subelahest	Potential Import (s)	Required Information	Source of Information
Erosion (wind and water)	Will there be a sub- stantial loss of soil due to construction or operational gractices?	Entent of dite propara- tion - rosdways or other linear festures, diops engles, receiving waters. Ground conditions, wind	Davelopes - alte plan
€lope stablilty	Will there be a risk of losse due to inscobility?	patterna. Bite location; esisting geological data; estimate of ground conditions; existing instability.	isvestigstion Site isvesti- gation; developer (site plan); geolog- lcal mape
Liquefaction	Will project cause or be exposed to lique- faction of soils in slopes or foundations?	Project locations general eeismic datas evidence of liquefactions machinery producing vibrations.	Developer; site isvestigation
Bearing Capacity	Will there be risk to life or structures because of gudden failure?	Loading: dead or live load satio: ground conditions; strength properties of soil/rock; groundwater	Developer Proliminary site Investigation
Sattlement/ heave	Is there risk of damage to structure or services?	As bearing capacity plus nottloment/heave parameters,	Developer - Preliminary site Investigation Architect/engineer
Easthworks	will there be an alter- ation to existing conditions, e.g. water regime or topography, or the meed for land- graping?	Extent of serthworks, location and transport of fill/secouted mat- erial, disposal of un- suitable materials.	Developer; proliminary site investigation; land survey; haul routes.
Sall structure	Will the project modify the properties of impacted soils?	Bite location, soile characteristics date.	Developer: soll survey.

×

1

*

۴.

ú

ATTACHMENT 2 AND 3 Continued

BASELINE SUMMARY TABLE

A4.2.5 ECOLOGY

.

•

۰.

٠

٠.

SCREENING TEST TABLE

A4.1.5 ECOLOGY

*

3

Subelement	Potential Impectie)	Required Information	Source of Information
Spacias chack]ists	Are there care/endangered apecies which require protection? Are there species which are particularly succeptible to husan activities? Would the loss of certain plant species deny food or habitat to wildlife species?	Species checklists - undeus), rare or endan- gered species species providing food and cover for wildlife.	Covernment departments: conservation, vildlife, forestry; university departments: conservation, vildlife, forestry, botany, soology; natural history groups.
Plant Communities	Are there any unusual populations/communities that may be of scientific value? Are there natural populations/communities that are particularly sus- captible to human activities?	Identification of popu- lations/communities; distribution and character; inter-relation- shipe and interactions.	As above
Diversity (species 6 spatial)	Does the diversity (species & spatial) of any community render it susceptible to human activities?	Extent of project Number and relative frequency of species in area spatial inventory.	Developer . Ecologist
Productivity	Will project activities impair natural productivity?	Extent of project Productivity of land on site and surrounding area	Developer Ecologist/ agronomist
Biogeochemical/ nutrient cycling	Will project activities disrupt nutrient materials flow, e.g. malective concentra- tion/dilution of sub- stances?	Extent of project; Disturbance of natura; communities, solls type and erodability, slope and topography; drainage patterns; annua; precipitation.	Daveloper Bolls surveyor/ ecologist/ hydrologist

Subelement	Objuctives	Required Information/ Specialist(s)	Methodology	Findinus/ Measurements
Species Checklists	Preservation of education- e], scien- tific, aethetic value	Project location; regional character- istics of plants and antmals. Botanist/zoologist; wildlifs/conserva- tion ecologist.	Field inventory of species	Species com- polition; unusual, rare or endangered species; pet/ nuisance species; key species.
Plant Communities	Preservation of natural communities/ netural resources and recreation and assthetic value.	Project location; Tegional character- latics of popula- tions and communities. Ecologist	Field inventory of populations/ communities; boundary delinea- tions - Aeriai photography.	Faunai/floral Paps; unusual rafe or endangered communities.
Diversity (species and spatial)	Preservation of acological System functioning	Project location; plant growth - and life-forms; wertical structure and horizontal patterns of plants; species diversity. Ecologist	Species diversity indices; importance-value distributions; spatiai diversity inventory.	Species diversity indices of communities: importance value curves to plot the relat:ve importance of species.
Productivity	Preservation of ecological system functioning	Project location; productivity of area natural communities; ecological carrying capacity. Ecologist	Primary and secondary product- ivity measurement; carrying capacity measurements	Productivity levels and Carrying capa- cities of different Communities
Biogeochemical/ nutfient cycling	Preservation of acological system functioning	Project location; amount of disturbed surface; soils type and erodibility; precipitation; slope and topography; surface distants pattern; nutrient pattern; nutrient foologist/soil surveyor/hydtologist	Monitoring of nutriente in acile and drainage channele, iskeg, etc: soli loss fates	Potential impact on nutrient lavels and nutrient bulgets

B17

B18

SCREENING TEST TABLE

A4.1.6 ENVIRONMENTALLY SENSITIVE ADEAS

Subelement	ment Potential Impact(s) Beguired Information		Source of Information	
Prime agricul- tural land	Will the project be located on or near prime agricultrual land?	Location of project Land use 8 land capabil- ity classification on and near eite Future agricultural needs	Developer Solla autvay; site visit.	
Porentry land	Will the project be located on or meer forestry land?	Location of project Location of forests on and near site Future forestry needs	Developer Topographical map: site visit	
Wetlands/ setuarine and cosetal longe	Will the project impeir anisting weilende/ coastal rones/bhorelines through filling, dredging, wasta discharges or other detrinental practices? Impact on retreation?		Developer Topographical appi atte visit Civil engineer Developer Sedimentologiat/ hydrologiat	
Landfilla, solid/toxic wate disposal sites	Will the project percurb abandoned, emisting or planned lendtills, solid/ toxic vaste disposel sites?	Location of sbandoned, active or planned land- fill, sulid/toxic waste disposal sites	Topographical maps; site visit; developer.	

Subelement	OPIECTIVES	Pequired Information/ Specialist(s)	Nechodalogy	81ndinus/ Measurements
Prime agricultural land	Haintenance of food produc- tion crops and livestock.	Location of agricul- tural lands, land use classification; productivity levels. Agronomist	Location of site in relation to land capabilities	Productivity levels of prime agriculturel land
Forestry land (Silviculture)	Naintenance of Lumber production	Location of forasts; productivity levels. Forester	Location of site in relation to forests	Productivity levels of forestry land
Metlands/ eguatine and coastel somes	Frotection of: plant and animal life; natural water purification systems; groundwater facharge and discharge; and, ractea- tion and aesthetio values.	Location of wetlands/ coastal some/shore- lines: characteristics of each. Ecologist/hydrologist	Neasure proximity to wellabds/ constal sones/ shorelines/ shorelines/ shorelines/ shore direc- tion of ground and surface vater flow and shelf quality and quality.	Nature and Charácter of uetlands/ Coastal sones/ shorelines
Landfills, solld/ toxiC wasts disposal sites	Protection of plant and animal life and water quality	Location of landfill; geology and hydrology of area encompassing landtilla. Hydrologiat/ hydrologiat/	Hessure distance from sate to land- fill, stc. determine chamical composition of wattes: soli permeability, ground and surface water flow, quality and quantity.	Risk of gases, particulates, water and soll pollution; odour.

BASELLINE SUMMARY TERLE A4.3.6 ENVERONMENTALLY SEMETTIVE AREAS

A4.3.3 LAND USE AND LAND CAPABILITY

Subelement	Objectives	Pequired Information/ Specialist(s)	Nethodology	Findings/ Messurements
Land uso	Assess polential con- filcts) with project con- struction and operation	Land use classifica- tion - existing and projected, residen- tial, commercial, industrial, entr- development, transportation, utilities, fectea- tion, conservation, agricultural and undeveloped land, historical.	Locate proposed development in relation to axisting and/or projected land uses	Impact of site on existing and/or projected land use
Lad Capability	Assess ralationship of project construction and operation to Land capability types	Land capability classification. Agronomist/4011 sutveyor	Locate proposed development in relation to land capability types	Potencial for Adverse Impact on Land Capability Cypee

A4.1.7 SAND USE AND SAND CAPABILITY

Subalement	Potentiel Impactie)	Required Information	Source of Information
Land use	Will the project conflict with existing or pro- posed land use?	Location of project Land use classification on and near eite	Developer Topographical maps; site survey.
Land Capability	Will the project degrade land capability types?	Location of project Land capability classi- fication on and near site.	Daveloper Site visit; Agronomist/ Boll surveyor

.

×.

ē .

BASELINE SUMMARY TABLE

2

A4.2.8 NOISE & VIBRATION

SCREENING TEST TABLE

\$

A4.1.8 NOISE & VIDRATION

Subelement	Potential Impact(a)	Required Information	Source of Information
Internal noise	Will the internal noise levels present a potential risk to the hearing of workers? Will the safe operation of the project be affected?		Plant suppliers, developer, noise expert,
External noise	Will the project create noise levels which will cause annoyance, dis~ comfort to nearby properties?	Estimates of the external noise layels due to transportation, construc- tion, and operation at properties in the vicin- ity. Existence of noise sensitive land-users within one mile of the development (aducational buildings, haspitals, recreational ates etc.)	Existing land maps, planning authority, site inspection. Plant suppliers. Developer, noise supert.
Vibration	Will the project cause damage to structures (netural and man-made) due to vibration?	Details of all permanent and temporary plant likely to cause vibration - pile drivers, life generators, reciprocating machines, blating etc.	Developer, plant supplier, vibration expert.
	Will the vibration levels within the plant be such that there is a risk to exployee safety.	Estimates of internal vibration levels and employee exposure.	Plant suppliers, developer, noise expert.

A4.1.9 VISUAL QUALITY

Subelement	Potential Impact(#)	Required Information	Source of Information
Visual Content and Coherence	Will the content of the scene perceived by the residents of the sur- rounding area be adversely affected by the project? Will the coherence of the surrounding area impaired by the project?	Proposed development plans Description of views hefore and after project Extent to which the site has coherence	Developer Site visit Site visit Landscape architect

Subelement	Objectives	Required Information/ Specialist(s)	Methodology	Etndin457 Heasurements
Internal Noise	To protect the hearing of employees and to ensure safe operation of the project.	Plant details and layout, structural details, noise levels produced by each item. Pattern of employee movement in working day. Hoise expert.	Determine nuise map within devel- optiont/communi- cation pattern, determine indivi- dual exposure.	deployue exposure to levels in excess of criterion in dB(A) Leq. Risk of hearing damage, risk of lack of communication,
External noise	Protection of human health/ lack of inter- ference with conflicting land-users.	All existing and proposed development within one mile of site. Topographical details. Wind rose. Base noise levels in area. Transportation details. Plant and building details. Construction plant details. Hoise expert	Nonitor existing background noise. Calculate future noise levels from construction, operation and transportation.	Estimated noise levels at each noise sensitive area/property. Estimated excess over criteria. Accessibility for construction and operation.
Vibration	Protection of structures, human life.	Plant details and layout, structural details, vibration levels produced by each time. Pattern of employee move- ment in working day. Vibration separt/structural dynamicist.	Estimate vibration levels in Attucture and frequency content. Calculate natural frequenc- les of structure. Detarning employee exposure.	

A4.2.9 VISUAL QUALITY

Subelement	Objectives	Required Information/ Specialist(s)	Methodology	Findings/ Measurements	
Visual content and cohesence	Sense of time and places sense of harmony.	Project plans; building design; pictoriai images; visual observations. Landscape architect	Photographic analysis of intrusion; descriptive evaluation.	Defined scales of visual intrusion; judgment of coherence.	

Source: United Nations Environmental Programme. Guidelines for Assessing Industrial Impact and Environmental Criteria for the Siting of Industry, UNEP Industry and Environment Guidelines Series, Volume 1; Paris, 1980. .

m

20

I. AGRICULTURE

ENVIRONMENTAL CONSIDERATIONS

1. AGRICULTURAL DEVELOPMENT

A. Environment/Resource Linkages

Is this a climax ecosystem is g, undisturbed tropical forest), or has it undergone earlier man-induced changes?

If new water sources are to be tapped, what is known of their extent and replenishment?

Will changes in population density and/or lite style brought about by the project be likely to create environmental/fiealth/social problems?

8. Project Design and Construction

Will the necessary measures to protect environment and health be incorporated in the design and construction of the project?

I how will sheet erosion or gully erosion resulting from the removal of trees and other vegetational cover be controlled?

It ponds, canals or other surface water bodies are involved, can a fishery be established?

How will downstream water users be affected by the project, e.g., supply, pollution, pesticides, etc.?

Will stored agricultural products be the target of insect and rodent pests? If so, what control measures will be taken?

Will widdlife or fish populations and/or their migrations be affected? How will this be handled?

Will pesticides and terrilizers be employed? If so, what steps will be taken to minimize their undesirable effects?

C. Operations

How will the project be monitored to gauge its effects on the environment, human health and social weltare?

Will extension sources be provided? Can they be used to detect and counteract any adverse effects, should they arise?

Will those responsible for continuing management and supervision of the project of applicable) be on the alert for environmental problems? Do they know where to seek advice and assistance?

D. Sociocultural Factors

If the project involves settlement or relocation of peoples, has a plan for their removal and settlement been prepared and/or approved by, or benefited from review by, qualified social scientists?

Will the peoples to be resettled be fully briefed and oriented to their new environmental setting and the changes to be expected, if any, in their life styles, living arrangements and occupation?

Will the affected peoples need to acquire new skills and techniques for successful adaptation? Does the project plan provide for the necessary education and training?

Will the project also provide for training in the techniques of erosion control, water management, torest and range management, etc.1

Will indigenous, primitive peoples be affected? While provisions will be made to assure their future?

E. Health Impacts

O Will agricultural disease problems'result from this project? If so, how will they be handled?

D If the project involves colonizing new areas, will the settlers receive medi-

cal examination and treatment to control the introduction of new diseases?

Will the settlers be intormed of the health hazards to be expected, and of methods of control?

O Will a system of health care delivery be included in the project?

F. Long-Term Considerations

ATTACHMENT 4: CHECKLIST OF ENVIRONMENTAL CONSIDERATIONS FOR AGRICULTURE AND UTILITIES

Does the project preempt any luture resource options either by its presence or operation?

Will the project so alter the environment as to preclude its luture use for other activities, including other agricultural uses?

Will waterlogging and/or soil salinity become a problem? Can the process of soil laterization be expected and. if so, what will be its consequences?

 $D_{\rm c}$ is large areas of indigenous vegetational cover are to be removed in g., tropical torests), can mesuscale climatic changes be expected?

2. IRRIGATION SYSTEMS .

A. Environmental/Resource Linkages

What will be the ecological consequences of changes in land-use patterns and population distribution? Will future resource uses be preempted?

Will undesirable population crowding occur as villages expand either to make way for or take advantage of the inigated areas?

What type of environmental planning is being dune?

Are major components of the ecosystem known? How will the project affect them?

- Will changes in population density upset ecological balances?
- What will be the impact of the project on the biota in the water system?
- D Will the diversion of water to cultivated areas seriously degrade the
- capabilities of the original water system to support valuable biological species?

D Will important wildlife migration routes be permanently disrupted?

B. Design and Construction

Has a consolidated construction plan for the development been prepared that takes into account ecological factors?

Are road patterns, land excavations, fill sites, refuse disposal activities, etc., planned to minimize damage to the natural environment?

What provisions have been made, if needed, for restoring borrow pits and other scatted sections of the construction area by filling, grading and reseeding to prevent erosion?

Will precautions be taken to protect management and construction crews from introducing new diseases and/or redistributing endemic diseases?

- C. Operations
- Will water diversions be screened to prevent the destruction or tish?
- What steps are being taken to preserve fish and wildlife resources in the read.

 \mathbb{G} . Will runoit water contain residues, such as pesicides and tertilizers, that containinate downstream waters?

2. What are the sedimentation, salinity and erosion problems?

3 How will waterlogging and salt accumulation be controlled? Withsenous aquatic weed problems arise?

3 How does the impation network interact with sources of drinking water?

3 Will impation permit the cultivation of new crops to which exogenous pests might be attracted?

What provision has been made for monitoring the effects of the development on the environment and on affected peoplest.

D. Sociocultural Factors

Will the introduction of water, new crops or population increases be detrimental to important social or cultural practices?

3. Will the construction or operation of the system adversely affect other agricultural, economic or commercial practices in the area?

Will construction of the system or new cultivation cause the relocation of people seeking new opportunities? It so, what steps will be taken to ensure orderly and productive resettlement?

E. Health Impacts

 \Box To what extent will the project introduce new public health problems? Will health care services be included in the project?

□ Will food, wastes or water cycles aggravate sanitation and disease problemst Has provision been made for adequate environmental sanitation.

Q. Will changes in water velocities, temperatures and depth result in a more tavorable environment for insect pests and disease-bearing organisms?

C Will changes in water patterns introduce disease-bearing organisms into previously unaffected areas?

F. Long-Term Considerations

 What undesirable long-range changes in population or the environment may accompany the ungation system development/

 Will further related development projects planned for the future introduce new possibilities for adverse environmental effects?

A.

ō

IV. UTILITIES

۰æ

ENVIRONMENTAL CONSIDERATIONS

1. DAMS

A. Environmental/Resource Linkages

Have alternatives to the dam been fully considered? Is the dam's presence and operation, including the impoundment, compatible with present or planned development of the region?

is it a multipurpose dam? If not, could it be made multipurpose through modification?

Will important resources be lost or their use precluded because of the dam's presence or operation? Does the dam offer opportunities for enhancing the environment through planned modifications in design or operating regimes?

Will new settlements and or cultivation of reservoir slopes cause erosion and premature silting-up of the impoundment?

Will alteration of the water regime (e.g., seasonal flooding, etc.) have important environmental or human ecological implications?

Will'aquatic weeds, and the introduction or exascerbation of diseases constitute formidable and costly problems?

What is the nature and magnitude or the human resettlement problems? Are there adequate resources to carry it out in a manner minimally disruptive of the well-being of the affected peoples?

Will new public health problems arise as a result of the project?

Will important historic, religious, archaeological, or geological sites be inundated?

D Will the operation of the dam affect the interests of any nation(s) downstream, and has it thave they been consulted?

8. Design and Construction

Will the design allow for the movement of important migratory fish populations?

Will the dam construction activities be carried out in a manner that will minimize erosion and other damage to the environment?

Are road patterns, land excavations, fill sites, and refuse disposal activities consistent with good environmental protection practices?

Will land in construction areas be restored by filling, grading, reseeding, and reforesting to prevent erosion and erase scars?

Will trees and vegetation be removed from the impoundment area to minimize the introduction of aquatic weeds and to improve the habitat for an exploitable fishery?

 Will control of disease vectors be carried out during the construction period?

C. Operations

Can the operating regime be made to benefit tish and wildlife resources wherever possible?

D How fast will siltation occur, and how can it best be handled?

O How will aquatic weeds be controlled?

Will there be undestable interactions between the altered surface water patterns and underground aquities and their recharget.

 What physical and biological alterations can be expected to take place in downstream, estuarine and ultimate discharge areas?

Can changes in water salimity be expected, and how will this be handled!
 Will new settlements and cultivated areas contribute sediment and pollo-

tails to the impoundment, including tertilizer and posticide runoir/ How will this be controlled?

C Will land-use planning, zoning and other measures be employed to protect

the watershed area from practices and activities detrimental to the project?

D Will important wildlife forms be salvaged and relocated?

D. Sociocultural Factors

What will be the human ecological consequences of changes in land use and economic activities, population redistribution, influx of migrants, and changes in life styles and traditional living patterns?

Have resettlement plans had the benefit of advice from social scientists and anthropologists? Are such plans in keeping with the sociocultural needs of the affected peoples? Will the new settlements have adequate provisions for sanitation, disease control and health care services?

Will measures be taken to control squatting on riparian lands and undesirable crowding around the periphery?

Will religious and historical sites and artifacts important to local peoples be salvaged and preserved?

E. Health Impacts

What types of health problems will arise, and how will they be controlled?
Will the work force, including tamilies, be given a preemployment medical screening to prevent the introduction of new diseases? Will they receive periodic examinations to detect diseases and parasitism, and to receive clinical treatment? Will arrangements be made with local health authorities to control venereal disease and enforce environmental sanitation standards?

F. Long-Term Considerations

Will contingency resources be available to cope with untoreseen or unexpected environmental and health problems?

Will any provision be made for follow-up studies of the environmental and human ecological consequences of the project?

2. POWER PLANTS

(FOSSIL-FUELED, NUCLEAR-FUELED AND HYDROELECTRIC)

A. Environmental/Resource Linkages

What site selection criteria will be used?

Will they include environmental considerations, such as effects on air and water quality, and the resulting impact on residents of the area, tish, wildlife, and vegetation?

 Will alternative sites and alternative orientation of the plant be considered in order to minimize adverse environmental impacts? υ_{2} . Does the site correspond to other local or regional development and language plans(

Have the environmental consequences or power transmission and tuel storage been considered in site selection?

B. Project Design and Construction

Will the power-plant construction activities be carried out in a manner that will minimize damage to the natural environment?

 \Box is there a consolidated construction plan that takes into account spatial planning and ecological factors?

Are road patterns, land excavations, till sites, and refuse disposal activities
 consistent with good environmental protection practices?

Will land in construction areas be restored by filling, grading and reseeding to prevent erosion?

Will air pollution be a problem and, it so, how will it be controlled?

How vulnerable is the power plant to surrace subsidence, earthquakes, tornadoes, and other catastrophys?

What is the extent and impact of the environmental degradation which could be expected in the event of such catastrophies?

What steps are planned to avoid soil erosion and the silting of streams, as transmission facilities and access roads are constructed?

C. Operations

 \square . What disposition will be made of solid and liquid residues (e.g., asities, nuclear wastes)?

- How will ruel be stored?
- Are low-sulphur tuels available for tossil plants?
- D Have alternative fuel schedules been developed?

Does the disposal or storage method include adequate cassetting or neutralization to minimize the danger of soil or water pollution?

What steps are planned to contain and reclaim ash dumps to avoid pollution or surface and groundwater by acid-faden runoin?

It waste disposal into water bodies is planned, what will be the effects on aquatic life?

D To what degree will tidal action and currents dilute plant enluents?

What provision will be made for controlling the release of radioactive waster material into water bodies?

 \square . If additional units are constructed, what will the total load or radioactive waste materials be?

Is the makeup of the plant's gaseous emissions known in terms of chemistry and volume?

What downwind environmental effects can be anticipated with respect to humans, crops, torests, and wildlife?

How can such effects be minimized?

 Will emission control equipment be installed? It so, is the level or control adequate?

II What impact will thermal enformts have on the receiving waters?

What temperature increase can be anticipated, and how will this affect indigenous biotat.

D

้

Ň

Is there sufficient water motion in the receiving bodies to dissipate heat effectively?

O Has the use of cooling towers or ponds been summently explored?

 Ω . What is the probability of producing undescable tog conditions through the dissipation of waste treat?

O What impact will the impoundment for a hydroelectric plant have in terms of the destruction or agricultural and forest lands, and habitats for fish and wildlife?

What measures are planned to mingate the loss of natural habitats for fish and wildlife?

D. Tu what degree will archaeological and scenic values be affected?

How will the reservoir and downstream flow affect water quality parameters, such as temperature, dissolved oxygen, nutrients, nitrogen concentration, hydrogen sulfide, and colort (See also Environmental Considerations for dam construction, pages 37-78).

D. Sociocultural Factors

Will construction or operation of the plant adversely affect agricultural, economic or commercial practices in the area, such as farming or access ways in a reservoir impoundment area?

Will plant construction cause displacement or peoples because or ilooding, required rights-ot-way or because or new opportunities?

Will plant enfluent adversely affect agriculture, aquaculture or related practices?

E. Health Impacts

O What new public health problems may arise from the project?

 \square . Will changes in water velocities, temperatures and depth result in a more favorable environment for disease-bearing organisms f

 Ω . Will the changes in water patterns introduce disease-bearing organisms into previously unaffected areas (

 Ω . Will long-term exposure to gaseous emissions prove a significant health problem?

Are contingency resources available to deal with unexpected problems of health maintenance or disease control? In the case of nuclear power plants, is there a contingency plan for dealing with emergency health problems and accidents in the event of an emergency?

F. Long-Term Considerations

 $\boldsymbol{\Omega}$. What provision has been made for industrial development associated with the power plant \boldsymbol{t}

O What impact due to increased immigration will that activity have on the environment?

3. SEWERAGE AND SEWAGE TREATMENT

A. Environment/Resource Linkages

O Will site selection and choice of available technology include environmental considerations, such as effects on water quality and regulting impact on residents of the area, fish, wildlife, and vegetation? $\ensuremath{\square}$. Will alternative sites and alternative orientations on the selected site be considered?

D Have potential recycling schemes to use water for impation or industrial cooling purposes, or sludge for remiker been considered in the project?

1 Has the plant been designed to serve as a regional resource with thought given to expansion?

8. Project Design and Construction

D. Will the project provide a system for dimestic and industrial wastes separate from that for storm water? It separate systems are provided, what provision has been made for storm water drainage? If combined, what effects can be anticipated if the system overloads?

Can the system be economically designed to accommodate or eliminate overloading problems, perhaps with storage or pumping, or by separating the sewage and storm water components?

Will the sewer system create new health problems by transporting and concentrating wastes at new locations?

O What effects will the sewage system have on water supply sources?

Is there a consolidated construction plan for the plant that takes into account urban plans as well as ecological factors?

Are road patterns, land excavations, fill sites, refuse disposal, etc., planned to minimize damage to the natural environment?

 What provisions have been made for restoring scarred sections of the construction area by filling, grading and reseeding to prevent erosion?

C. Operations

D Will gases, odors, insects, and disease vectors be a problem?

U What types of waste treatment equipment (e.g., incinerators or digesters)

are proposed that might cause air pollution problems?

C Are adequate air pollution controls provided?

What type of sewage will the plant process — domestic, industrial, mixed? What percentage of the waste in each category will be processed, and how effective will the treatment be for each type?

D What type of toxic materials can be expected in raw sewage inputs, e.g., heavy metals, oils, hydrocarbons, other chemical compounds?

Q Will the plant be designed to remove toxic materials?

 What sewage ordinances are provided to protect the system and personnel from explosives and other dangerous material?

What provisions have been made for the effective monitoring of plant effluents?

What are the present and projected uses of the waterways into which the project effluent will be discharged?

Will the level of treatment provided be compatible with the present and projected uses of the receiving waters?

Q Will sewage outfalls create additive or synergistic effects?

What effect will the effluent have on the dissolved oxygen regimen of the receiving waters?

Q What effects will the effluent have on the aquatic biola in the vicinity of the plant and downstream? Have seasonal variations in water flow and temperature and water levels been considered?

is thermal pollution of the waterway an associated problem?
 What provisions have been made for training professional technical and

operating manpower in the environmental aspects of the system operation? What types of maintenance will be required? Will funds be available?

Is jurisdictional responsibility clearly established to ensure the operation of the system in a manner that will protect or enhance the environment?

D. Sociocultural Factors

Has the site for the sewage treatment plant been selected to minimize impact on important cultural assets or on land use and economic activities of local residents?

E. Health Impacts

D How will waterborne diseases and vectors be controlled?

What effect will the location of outfalls have on domestic and agricultural uses of the water courses?

Will the entirent be satisfactorily disintected?

O What provision has been made for the disposal of sludge in a manner that

will not adversely affect public health and webare, or the environment

F. Long-Term Considerations

Is the project designed so that future plant expansion can be accomplished in a manner consistent with the protection of the environment?

Source: World Bank. Environmental Health and Human Ecologic Considerations in Economic Development Projects. World Bank: Washington, 1974, updated 1983.

ŵ

ъŝ,

S

V. PUBLIC HEALTH'

"He who has health has hope, and he who has liope has everything."2

PART I - POTENTIAL ADVERSE EFFECTS UPON HUMAN HEALTH

A. Direct Health Impact upon People in the Project Area

Communicable disease. The coming or a major development project to an economically deprived area may have protound effects upon the health of the inhabitants. If there is an established community, however small, it is destined for explosive growth. The existing level or sanitation, while primitive, may have been reasonably adequate to meet the needs or a small population. But with the arrival of many people from other areas and a rapid increase in population density, two problems are virtually certain to arise.

First, the new arrivals introduce new diseases or new strains of the causative organisms of locally endemic diseases, to which both residents and newcomets may be susceptible. The highly mobile workmen who tend to tollow new construction projects constitute a serious source of disease transmission. They arrive in large numbers, accompanied or soon tollowed by dependents. Camp accommodations are sendom ready to receive all or them, indeed, the first arrivals are needed to construct the early shelters and sanitary tachities, while they live under highly adverse field conditions.

Second, existing housing and sanitary tacilities in the area quickly become overburdened due to the simultaneous arrival of nonproject people, including more job applicants than can be employed, and many others who hope to profit from the work in some manner. This influx is likely to result in conditions that are particularly conducive to the spread of communicable disease.

As certain diseases spread rapidly among a susceptible group of individuals, the causative organism tends to become more virulent, and the illnesses more severe. Of particular importance are those gastrointestinal diseases spread by contaminated tood and water, such as the common diarrheas, but also amoebic dysentery, typhoid and cholera. Viral hepatitis is spread in the same manner, and is a common hazard or the construction site and its tringe habitations.

The respiratory diseases, such as influenza and pneumonia, are generally less or a problem, although tuberculosis, transmitted by close contact, is a particular threat where crowding, inadequate sanitation and scarcity of rood occur.

Other parasitic diseases are often introduced into project areas, especially in the tropics. These may spread rapidly, either due to the inadequate disposal of human excreta and gamage, or to the intervention of insect carriers of disease.

A special problem is an almost cettain sharp increase in venereal disease, first among the migrant workmen and then the local population.

Housing and sanitary facilities. Change from an accustomed environment as a result of a new development project may adversely affect two different groups of people. The effects upon those moving into a construction area are the more obvious. In addition to the increased risk of communicable disease, marked psychological strains are readily observed. People who move to a construction site from the traditional life of a village for the first time may feel lost and contused when controlled with the strange life of the "fabor block." with its new social patterns, its community showers, and its untamiliar sanitary

.

- ALADIAN PUWTIN

facilities. Unless they are carefully instructed in the use of such amenities and then closely monitored, difficulties arise Foreign objects are discarded into toilets and drains, and sewer lines are so an clogged. These crises tend to discourage the rurther use of sanitary facilities, causing the camp environment to detenorate rapidly to a septir state Such strisses contribute to the psychological breakdown of certain individuals, adding to the aberrant hebavior often observed on new projects. The problem is further aggravated by the almost certain overcrowding of whatever housing is provided.

Another group more seriously affected over the longer term are those local people who are displaced from their ancestral homes by the land requirements of the development project. In the case of a water resources project sourt as a major dam or a new lake or broad extent, many thousands or homes including entire villages may be relocated. The adverse psychological impact of these migrations, involving the loss of tirs to the land and the destruction or long established traditions, are not compensated for simply by building new towns for the displaced. The adverse health experience or these groups cannot be attributed solely to their increased exposure at the new village sites to those communicable diseases that are peculiar to a lakeside environment in the tropics (1). Change alone may have a harmul effect.

Where populations are relocated in new areas, there is a risk of exposure to diseases to which the people may have little immunity or for which no cure as yet exists. Certain insect vectors of disease are distributed according to rather sharp geographical patterns. For example, the black ity community vector on onchocerciasis or "river blindness" breeds only in rapidly flowing streams. Wide areas traversed by such streams in sub-Sahara Africa have been depopulated in the past for fear of this insect. Sometimes this occurrence has been forgotten or is overlooked, and vacant areas are resetted. The new population will thus be exposed to a disease of which it is unawate, used as it is to living along major rivers of placid flow where the fly does not thrive.

A similar risk exists it people are moved into an area where the isetse tly is present or may become established, since it transmits sleeping sickness it it becomes injected with the parasite by biting sick persons.

Newcomers to an area are often highly susceptible to locally endemic diseases. If displaced persons become exposed to leishmaniasis or kala-azar, transmitted by the bite of the sandily iPhlebotomusi, the disease is likely to spread in epidemic proportions. This is a problem in countries, such as Sudan, Ethiopia and Somalia, where both the parasite and the insect vector ilourish. (For a detailed description of these and other diseases, see page 4811.)

Dietary change. It is tempting to assume that the immediate economic benefits to workmen and to the community at the site or a development project will result in an improvement in the general nutritional status of the local population. This is not always the case. The introduction of Western-style convenience foods, such as prepared baby toods, may result in child malnutrition unless milk is available as well (2).

Even the introduction of high-protein food mixtures, such as a com-sovamilk preparation, is not an unnived blessing, since its use may aggravate the nausea and diarihea that accompany sume cases of malnutrition.

The distribution of untortified dried skim milk, unless accompanied by the administration of vitamin A capsules, has been observed in northeast Brazil to aggravate the symptoms, such as evel detects, of vitamin A deficiency (3).

Finally, the introduction of whole milk or milk products into the diet of populations in Atrica and in southeast. Asia has been shown to cause distressing gastrointestinal symptoms, such as abdominal pain and diarrhea, in a significant number of persons. This condition, termed tactose intolerance, has an unusualracial distribution and tends to affect aduits more than children. It is probablydue to inherited enzyme deficiency. (4)

Where rural peoples are removed from the area of using impounded waters to new locations, there is a risk of their substituting certain unitamilar but toxic plants for rood items to which they have been accustomed. This hazing is commented upon by Waldy (5) in a review of experience with farmers who were displaced by the using Zambesi river behind the Kanba dam. Where the staple diet is changed completely as a result of population movement, other difficulties may arise in Thuiland, for example, where people displaced by a rising lake were resettled in a new area, their staple day was changed to milled rice. A reduced growth rate was subsequently reported in children aged one to three, and was attributed to relative malnutration (6).

Effects upon groundwater. The most obvious adverse effects upon groundwater in the project area result from the contamination of streams of lakes with sewage. Existing communities near the project site, and especially those downstream, are at risk of having their traditional water source seriously affected by the discharge of project wastes. Besides the burden or excreta from an enlarged human and animal population, other sources or contamination are encountered — the runoff from laundries, maintenance shops, laboratories and bealth care tacklities, for example. The risk or communicable disease such as viral hepatitis from contaminated water is a serious one.

The essential need for sewage collection and treatment is obvious and these facilities should be scheduled for installation at the earliest stage or preconstruction. Sewage treatment equipment should be or a type and capacity to insure against the discharge or chemically hazardous or aesthetically repugnant effluents into streams from which water is orawn by downstream neighbors who do not have water purification facilities.

Another hazard may result from the containination of an underlying water table due to leaching out of even trace amounts of chemicals held in setting ponds or lagoons for stabilization or evaporation. This is a particular task of chemical plants operating on some types of terrain. A disturbance in the pH reaction of an underground water table may affect all those who draw water from wells or springs over a large area near the project.

Changes in ecological balance. The human health effects or a disturbance in the ecological balance of a project area may be manifested by an adverse change in the nutritional state or the local population through the introduction of an actual toxic hazard.

This situation can occur on a water resources project it changes that affect aquatic lite are produced in a stream, a lake or an inlet or the sea. Fish kill due to reduced oxygen content in impounded water is an obvious problem (7). A less dramatic but more serious consequence is a long-term decline in tish spawning when deoxygenation persists. People who have depended upon fish as a major source of protein then come under risk of significant malnutrition. A similar threat may occur from the thermal pollution or waste waters from power-plant operations, a condition that also adversely affects aquatic balance and reduces fish population (8).

Certain industrial processes give rise to toxic erilluents released into the air in gaseous or particulate torm. As a result, longer term health effects from air pollution may be encountered near industrial plants that emit fluoride into the atmosphere. Unless fluoride emissions are completely controlled, the operation of some phosphate tertilizer plants, street mill open hearth shops and alumingm.

³ Sumpars in the first refer to the numbered references as the section corresponding to this chapter under VII — References

82

6

smelters may produce adverse effects on plan line. Where vegetation is utlized as livestock torage, the malificial die annuls is impaired, resulting in diminished muk vield, decreased weight gam and cachesia et th. Where such cattle are relied upon as a major source or protein, human nutrition is after ted. Changes in agriculture. An indirect effect upon the health of people living in

Changes in advicement where surface writer angation projects with pinor a project area may occur where surface writer angation projects with pinor drainage cause a tree in the level or the writer table of allowal plans. The resultion writerlogging or agricultural areas and increase in the salinity or groundwriter require changes in agricultural mentiods and in crops. This condition has been reported from the lindus Basin development in West Pakistan. The response of farmers in the angated districts or the Panjab has been to convert from wheat to nee cultivation (12). Where situations such as this occur in the tropics taimers may become newly exposed to the risk of contracting schestosomasis diffurences, and the parasite is often sinteduced by camer in dividuals. Other parasitic diseases, such as guiner warm, may also be introduced and specad under these orcumstances, unless strict supervision of sources of draking water is maintained.

Increased risk or road accidents. A sharp rise in the rate of sensors injury from road accidents is such a constant factor related to development projects that a should be placed high on the list or risks to human brailin. Medical services on and near such projects regulativ report that the care of transic injures is among their most critical publicins (1, 3, 1). An alarming increase in mortality rates due to the motor vehicle as a regular concontant or economic development has been documented (14). It is often the neighbors of a development area, unaccustomed to paved mods and high-speed transport, who are struck down as they go about their own business on toot. Adequate provisions should be made to care for accident withms and special consideration should be given to preventive measures, such as driver training, adequate most markings and transc controls on access mods.

Risks to community health from certain industrial processes. Certain development projects invitiving industrial processes have the potential of adversely articular the health of neighbors in other ways. There is a risk of accidential release of toxic gases from some chemical plants, petroleum refineries and shipping centers which may be the result of explosion, life, mallunctioning equipment, or human error. A conspications example of the cute effects of this type of hazard occurred in the small town or Poza Rica. Mexico, where the accidental release of hydrogen solide from a sultur recovery plant resulted in the death of 22 persons of some 120 who were afficted (10).

Experience with bervilium indicates that, as a result of exposure to anborne contaminants (16), illness may occur anning residents in the neighborhood or some industrial plants that process highly toxic substances. The potential hazards to community health arising out of the operation of nuclear power plants are well documented its.

Special mention should be marke of the probable role of emissions from indistrial plants in contributing to the lethal effects of the major air pollution disasters that occurred in the Neuse-Valley in 1930, at Donora. Pennsylvana, in 1948, and in tondon in 1952. Each of these episodes was characterized by the occurrence of a period of log of several days, duration settling over an industrialized area, with a marked buildup in driv air, caused by a combination of adverse weather conditions and severe air pollution. A significant increase in deaths due to respiratory disease occurred in both ones. Subsequent studies have continued that an abigit rise in the concentrations of snoke and sultar dosude in amount air is positively associated with every monality (15)

It seems clear that these desisters came about the at least in part to the siting of multiple addistrial sources of subur dosvale enussion in populated areas that are subject to significant scentber abnormables of the thermal inversion type.

The discharge or toxic wastes from autostrial projects into takes or streams poses another type or potential threat to human health. A dramatic example of the consequence or the entry of a toxic chemical, nectury, into the products or a food chain has been documented in Japan. Over 200 cases or mercury poisioning ("Minamata disease") resulted from the consumption or lish taken from an infect containmated by effluent from a chemical plant that processed vinylichboride (9).

Minesses of a specific nature have been attributed to cadmium in Toyama Catv in tapan, where residents have been exposed to cadmium released from a mining complex into the water supply (17).

The adverse effects of noise upon a community have led to increasing pressures for ordinances controlling noise at the source, with particular emphasis upon construction projects, industrial processes, commercial trucking and auport operations. The neighbors or development schemes around the world are becoming intokrant or noise sources that result in loss of sleep, initability, and decreased personal efficiency (18).

B. Direct Health Impact upon Workmen

Work accidents. The risk of work accidents is of major concern to the project planner. Aside from the monetary cost — arising out of the medical care of accidental injuries, disability payments, damage to tacilities, and disruption of work schedules, there is the important human cost, and its impact on relations with fabor and with the community. Construction work is among the most hazardous or occupations at best. Where farge numbers of the work force have had no prior construction or industrial experience, the problem of polisately is even greater, especially during the early stages of the project. Safety measures and the provision of facilities and start for the care of inputes are a necessity. When the construction of facilities has been completed, the operational

stage or the project may domand an even higher level of safety awareness and competence on the part or workmen. An adequately statled safety unit, with provision for framing and supervision of workmen in pib safety, is essential.

Exposure to chemical and physical hazards. In addition to the risk or traumatic injury arising out of work accidents, the operational stage or many development projects is characterized by pritential exposure or worknen to chemical hazards, such as tosic liquids, gases, dusts, runnes, mists and vapors as an contaminants and as skin arritants. Construction jubs may also be accompaned by physical hazards including those caused by vibration, extremes or temperature and pressure electromagnetic and ionozing radiation, noise, and such special tisks as causian disease in the case of divers, for instance.

A detailed analysis of each type or industrial, mining or power project for inberent hygenic hazards to be anticipated will indicate the steps that should be taken for their measurement and control. An inventory of the industrial hygene tazards encountered in one industrial process, alumoum sincling the reduction or alumnour owde to metallic alumnour is outlined in Tables V.1 and V.2 (pages 54-59). A similar inventory may be prepared for each of the other steps in aluminum production from mining, through alumina retining, to reduction, to the final stages or rolling or roming the metal and to product distribution. The same methodology of assessment of health hazards may be applied to other types of development projects. A useful source origin which a list or health considerations on a given project may be initiated is the Encyclopedia of Occupational Health and Safery published by the International Labour Office (19). The more distated treatment or localth factors that will be required for most industrial processes dictates reference to a larger library of sources on industrial methods and on industrial hygiene practices (20, 21).

Exposure to local diseases. The introduction of a work torce and its tollowers into a project area, especially in a previously undeveloped region, may result in the exposure of many nonimmune individuals to endemic diseases.

Malaria — The classic example was the catastrophic impact of malaria upon early erioris to construct a Panama canal Atalaria remains probably the most senious single threat to health through the tropics and subtropics. The Anopheles mosqueto is the carrier insect of this disease.

The newcomer to an area where malaria is highly endemic may be misled by the apparent robust health or most or the kical people. The adults, however, are simply the relatively resistant survivors or a disease that regularly kills a large percentage of infants. The previously unexposed munigrant into such an area, which includes virtually all of Atirea, most or Southeast Asia, and much of tatin America, is at grave risk of incurring malaria, some forms or which have a mortality rate of 10 percent in untreated cases. Atilitaiv increas and construction crews throughout history, up to the present, have been inactivated by this disease. Recent experiences in Viet-Nam, and-on construction projects in Atrica (1), continue to demonstrate that even the availability of antimalarial drugs is not completely protective. Malaria is almost always underestimated as a cause of disability in the tropics — as to its very wide geographical distribution, the high risk of intection, and as to the sevenity or the disease in nonimmune subjects (23).

Onchocerciasis — Of next importance as a risk to the health of workness imported into many tropical areas where a water resource project is planned, is onchocerciasis or river blindness. While not as trequent a cause of disability as makina, it is often more teared because of its early manufestation of an intensely incluing skin eruption, and later on, the development of nonucles seen or feld beneath the skin. Involvement of the evel leading to less of visual is a dramatic and tragic complication that occurs chiefly among litelong residents of a hyperendemic area.

Onchocercasis is spread by the late of several species of the black fly, especially Simulum damnosum in Atrica, an apity named bloodsucking pest that swarms in enormous numbers, with ting paintil and bleeding bites. Projects may be seriously interrupted by this biting scourge, and senior staff have threatened mass resignation when the rate of intection with onchocercasis is observed to use among the workmen. The black fly is writially worklivide in distribution, but thing species which are notable as vectors of onchocercasis are encountered chefty in fast and West Atrica, and in Guatemala

Where the disease has been prevalent for a long time, intertion rates of 99 percent in adult residents have been recorded. Under these currunstances, the number of intertive thes in the similarity population is high. Technically speaking, a single bite by an intertive dv is some entit to transmit the disease. Settlements in areas with rapidly thowing streams, as mentioned previously, have

vî.

ŝ.

ы Б

¢

been abandoned all across sub-sahara Arrica due to the depredations of Simulium and the alarming disease it carries.

The large new dams of Africa have resulted in some new exposures to onchocerciasis. Simultum control may add appreciably to the overall cost of a dam in a fly breeding area, notably the kaing on the Niger. Some other development projects — coffee plantations in Guatemala and timbering in Uganda — also have been atflicted by onchocerciasis (24). During the actual construction of a dam in a black fly area, as the velocity of the water flow in a river is temporarily increased by narrowing the channel or by a diversion around the main dam site, thy breeding may actually increase. On completion of the dam, breeding is usually arrested in the placid waters behind the barrier, but may continue in the downstream functif.

Schistosomasis — A third hazard to the workmen on some development projects in the tropics and in some temperate zone areas is schistosomiasis (bilharziasis, shail tever). The disease is contracted by wading or bathing in water in which the parasite has been released by certain species of shail. The parasite penetrates the intact skin of man, resulting in a chronic and progressive disease of either the unnary tract or the intestinal tract depending upon the particular schistosome. The resulting disease is markedly debilitating and exceedingly dinicult to treat

It is estimated that some 150 million people are victims of the three major forms of schotosomasis. The distribution (see map on page 53) is concentrated mainly in sub-Sahara Arrica, the Nile Valley, Iran and portions of the Middle East, Brazil, Venezuela, the Lesser Antilles and Puerto Rico, China, Japan, and the Philippines.

The culprit snails propagate chiefly in shallow, sluggish waters, such as ponds, borrow pits, irrigation canals, and along the banks of lakes. The risk of infection is not so great during the actual damming of major rivers as it is when the lake behind the dam has lifled. But workmen engaged in surveying, clearing, excavating, and preparing a site may be exposed by wading or bathing in contaminated groundwater. A single exposure may be sufficient to contract the disease. Among people who have long been exposed, with intection rates often exceeding 90 percent of the population, a sign such as bloody unne occurs so commonly that it is regarded locally as a normal phenomenon. The principal risk or increased spread of the disease to inhabitants or an endemic area where a new lake is rising, or where irrigation has been introduced, is discussed more fully in the next section.

Some of the other vector-borne diseases to which workmen may be exposed on development projects:

Dengue (breakbone rever.) — a viral disease transmitted by the Aedes aegypti mosquito — occurs in any varm, most climate. It is characterized by fever and excruciating pain in the joints and behind the eyeballs. A more serious form causes internal bleeding.

Viral encephalitis — the most serious form of a disease caused by several different viruses, transmitted by mosquitoes — is worldwide in distribution. The relative risk of intection is determined by the presence of the disease locally in man or animal, and the extent of mosquito intestation. Sandily tever is a related disorder caused by a virus which is transmitted by the sandily.

African skeping sickness (Cambian trypanosomiasis) — caused by the hite of the tsetse fly transmitting the parasite — is greatly teared throughout sub-

Sahara Atika, A single teetse inside a moving vehicle is a common cause of road accidents due to panic among the passengers and distraction or the driver.

Chagas disease (South American (Expanosomasis) — a parasitic disease contined to Latin America: chiefly in Brazil and Peru — is transmitted by the bite of the reduviid bug, found mainly in fural areas. The disease affects the internal organs, including the neart in some cases.

Leishmaniasis (espundia or kala-azari — also a parasitic disease — is transmitted by several species of sandify or phiebotomus. A faith American form, primarily affecting the skin, occurs in epidemic proportions when work parties, including some infected persons, enter a forest to cut lumber. A visceral form of the disease occurs especially in fast Africa, India and China.

Bancrottian filariasis (elephantiasis) — caused by a miscroscopic worm transmitted by a mosquito, principally Culex — occurs throughout the tropics.

In addition to the above-listed diseases which are mainly transmitted by insects, all development projects in the tropics carry a high risk of spreading a variety of intestinal parasites among newcorners. Meticulous attention to rood sanitation is imperative. Viral hepatitis is also transmitted by contaminated food or water.

Completing the catalogue of risks to human health on development projects, especially construction jobs in the tropics, is exposure to venomous snakes, scorpions, large reptiles such as crocodiles, and dangerous lish.

Nutritional status of workmen. A widespread problem or human health in pointer areas is malnutrition, most commonly a lack of sufficient protein in the diet. The result is diminished physical stamina and increased susceptibility to infection. On some development projects the health and productivity or workmen have been improved by providing low-cost meals or supplementary toods on the job. The best results have been attained when supplementary toods on the job. The best results have been attained when supplementary treding is accompanied by instruction and persuasion on the value of a balanced diet. This also provides an opportunity to emphasize tood sanitation, and to discourage the patronizing of itinerant tood vendors who often are a source of food-borne intestinal disease.

C. Indirect Health Impact due to Effects upon Disease Vectors

Changes in the ecology or an area induced by a new development project may have a protound, if indirect, impact upon human health as a result or effects upon biologic vectors of disease, i.e., the introduction or new disease vectors, or the spread or intensified breeding of certain insects and aquatic species that provide a vehicle for the completion of the lite cycle of some important parasites and viruses that attlict man. These vectors of disease, more common in the tropics, have been related most often to the construction of dams and other water resource developments (Table V.3, page 60). But any field project that brings man into an area where both the parasite and the vector thrive constitutes a risk.

Introduction of new disease vectors. The movement of populations induced by the establishment of a development project may introduce, or reintroduce, dangerous insects into an area previously free of them. The most conspictious example is the spread of the tsetse fill in sub-Sahara Atrica, from heavy breading areas to less affected areas along roadways (20) Interfive files may travel great distances as "passengers" in conveyances, establishing new foccor sleeping sickness along the way. This accounts for the "sleeve" distribution of the disease in settlements along roads tracks and communicating streams of Africa. Where the fly finds new breeding grounds and human reservoirs of imfection are available, outbreaks of the disease occur. This is most likely to happen on agricultural or livestock development projects, since cattle also africal the tsetse. However, transmission of the disease is from man to man by the bite of an infected fly.

New disease vectors, such as certain mosquitoes, may also be introduced into a project area by aircraft, where insects may luck in a passenger compartment or a baggage hold.

Finally, the possibility exists of bringing into a new area a shall vector or schistosomiasis on the underside of vehicles or on amphibian aircraft. Some aquatic shalls, remarkably resistant to desiccation, have been shown to have been transported for considerable distances in mud adhering to the bills and feet of wading birds, to the bodies of water butfaloes, and to the roots of transplanted shrubs and trees. A single individual shall scapable of producing young, and can quickly colonize a new habitat (29).

New intection or reinfection of existing vectors. Vector-borne diseases of man become established in a population when three conditions prevail: (1) the vector is present; (2) human or animal cases are introduced, serving as a reservoir of the parasite; and (3) opportunities exist for exposure of previously uninfected individuals.

Control programs usually aim at all three factors: eradication of the vector; treatment of active cases in man for destruction of an animal reservoir, such as rodents infected with the plaguer; and education in prevention, such as avoidance of waters intested with parasites. Major emphasis is usually on vector control and treatment. The effectiveness of this dual approach has been well demonstrated, notably in the eradication of malaria from southern Halv, from much of the Canibbean, from most of Venezuela, and from the southern United States.

Even when eradication of malaria has been achieved, strict vigilance is required to avoid reintroduction of the disease through reintection of surviving mosquitoes by feeding upon humans who bring in new intections from controlled areas. This is a risk on development projects it labor is imported from malarious areas. In fact, the high level of mobility of labor forces is a highly sigmificant factor in the difficulty of controlling malaria throughout Africa (30)

Increased propagation and spread or existing vectors. The most serious impact upon human health arising from a development project, especially a water resources plan, comes from changes wrought on the environment that affect the habitat of disease vectors, such as mosquitoes, black fly and those aquatic snails that harbor schistosomiasis.

An increase in the mosquito population often occurs in the early stages of cleaning and constructing a project site, as breeding occurs in many water too, however small. These include ground puddles, vehicle truts, and trash heaps containing discarded metal containers. Fortunately, mosquito abatement is relatively easy to achieve by strictly controlling water accumulations and by in-secticidal spraying, so that mosquito-borne diseases, such as malaria, can be held in check.

Breeding of the black fly vector or onchoceccasis, Simulium damnosum, is generally arrested in the still waters or a lake rising behind a new dam, but very active breeding may occur around spillways or in the runoit stream below the dam where water velocity and turbulence provide a tayorable habitat for the

N

σ.

growth of larvae (31). It usually is desirable to treat the stream with insecticides to discourage black fly breeding near dams in interfed areas (32).

The greatest risk is that or spreading schistosoniasis as a consequence of a water resource development in a previously endemic area, or in any area that may support the growth of an aquatic snall vector of the disease.

The snails that serve as intermediate hosts or schistosomiasis in Arica are of the genera Biompholaria and Bulinus. In Asia, host snails are mainly ut the Oncometinia genus which are amphibious. The principal host snail in the Americas is Australized (29).

The characteristics of snail habitats are described by Malek as follows:

The shall intermediate hosts of schistosomiasis are adapted to a wride range or environmental conditions. How breed in many different sites, the essential conditions being the preserve or water, relatively work analyses for egg deposition and some source or word. These conditions are net by a large variety or habitats: streams, impation canals, pands, burtow-pits, flooded areas, takes, water-cress tields and rice tields. Thus in general they inhabit shallow waters with ingank content, moderate light penetration, little turbidity, a multide substation and abundant micro-ties. The snalls may be found in isolated habitats quite independent or meigen araitor datanage systems because snalls or their eggs are sometimes carried passively to such habitats systematic search for the snalls must be conducted over a period of several search or the snalls must be conducted over a period of several search (13).

The resource developments most likely to favor increased propagation and spread of these snails are those which impound water behind dams to serve hydroelectric plants, ungation systems in a fishing industry (3). The most conspicuous examples are those on the Nile, artiecting £gypt and Sudan. The spread of schistosomiasis there has been quite marked, with rates or intection rising to 75 percent or more in exposed populations.

In Chana, West Atrica, as take Volta rose behind a major dam completed in 1964, an infective species of Bulinus snal was identified in the inundated area by 1966. The explosive growth of aquatic weeds tavored massive reproduction of the snall. The parasite of schistosiomasis was present among people which had arrived from intested areas in the Volta delta, and intected the local snal population. Outbreaks of the disease were soon observed in new townships along the lake. The rate of intection increased steadily, and within two years nearly all the children in these settlements were affected 1341.

The snalls also thrive in irrigation canals and ditches supplied with water pumped from underground, and along the shores of natural lakes, such as those of fast Atrica and the crater lakes of Camerion.

D. Impact upon Existing Health Services

2

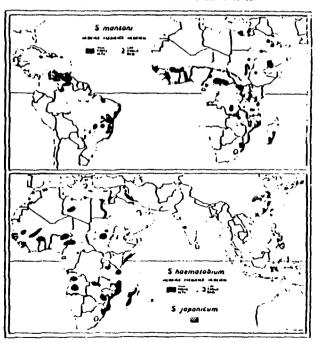
The introduction of a major new project into a developing area is likely to create heavy demands for a variety of social services, including medical care for project personnel, their dependents, and the many additional penale ordinarily attracted to a development site. In addition, public health measures such as monitoring the satety of water and tood supplies, enforcement of sanitary regulations and the control of disease vectors must be considered.

All or these requirements are likely to overwhelm existing local resources, and governments may not be able to provide out-ot-ordinary units for the additional facilities and staff required to serve the expanded community. The following sequence of events may be expected:

- annual of project personnel and dependents;
- establishment of new communities;
- expectations of health services;
- arrival or nonproject people;
- increase in disease and injuries;
- increase in health awareness among original residents;
- demand tor medical care of international standard.

Increasingly, the project authority is expected to turnish health services, either directly or by arangement with contractors (35). In fact, planning and innancing of, health care by the project authority is now required by many developing counties, a trend that is on the increase.

FIGURE V.1 World Distribution of Bilharziasis latter who-251



.....

şī

Table V.3 — Some Parasites of Man related to an Aquatic Environment Adapted from Flighes & Hunter (26); after Thomas (27)

.1

	Intermediate	Method of	Diseases Most
Parasites	Host	latection	Commonly Transmitted
Nematoda:			
Onchocerca volvulus	Black fly (Simulium)	fly bite	River blindness (onchocerciasis)
Wuchereira bancrofti	Several mosquitoes	Mosquito bite	Elephantiasis (filariasis)
Protozoa:			
Plasmodium spp.	Anopheles mosquito	Mosquito bite	Malaria
Trypanusoma gambiense	Tsetse fly {Glossina p.}	Tsetse bite	African sleeping sickness
Trematoda:			
Schistosoma haematobium	Aquatic snail (Bulinus)	Bathing or wading in infested water	Urinary schistosomiasis (bilharzussis)
Schistosoma mansoni	Aquatic snails (Biompholaria; Australorbis)	Infested water	Intestinal schistosomiasis
Schistosoma japonicum	Amphibious snail (Oncometania)	Infested water	Visceral schistosomiasis
Viruses:		•	
Over 30 mosquito-borne viruses are associated with human intections	Several mosquitoes	Mosquito bite	Encephalitis; dengue

PART II - GUIDE TO PLANNING THE CONTROL OF ADVLRSE HEALTH EFFECTS

3

The effectiveness of prevention and control of adverse effects on human health arising out or a development project depends largely upon sound advance planning. Specific authority and responsibility must be assigned among the official agencies and other organizations that are to be involved in the project and will have to deal with its impact upon the community. Perhaps most importantly — adequate funding of control measures to be taken must be made available.

.

A classic example of making a complete assessment of the health risks to be anticipated on a major project, with a detailed plan for prevention and control, is contained in the Report of the Preparatory Commission for the Volta River Project in West Africa (36). These observations and recommendations, prepared by the late Drs. Andrew Topping and George MacDonald of the London School of Hvgene and Tropical Medicine, constitute a model for the guidance of the planner who is responsible for considering human health factors on a development project.

This planning guide is presented here in outline form, with a check list of preventive measures to be considered in forestalling the occurrence of unnecessary risks to health on major projects.

A. Community Aspects: Human Factors Housing Sanitary racilities Communicable disease control

Responsibility Central Planning Ministry of Health Project Authority

Implementing entitles Local Government Housing Agency Health and Sanitation Agency Project Authority Contractors

Preventive measures

Adequate housing space Control or number of occupants Adequate sanitary provisions Education in use of facilities Sanitary inspections and enforcement Early completion of sate water system Atonitoring water and tood supplies Tuberculosis control Immunizations Instruction in nutrition В

27

8. Community Aspects; Environmental Factors

Effects on groundwater Effects on autoent ar Effects on ecological balance Changes in agriculture Road accidents

Responsibility

Central Plannink Ministry of Health Ministry of Resources Environmental Profection Agency Ministry of Agriculture

Implementing entities

Local Covernment Water Authonity Fishenes Department Highways Department Project Authonity Contractors

Preventive measures

Preliminary assessment of area ecology Effective sewage collection and treatment Treatment or impounding or collucins in impervious basins Engineering control of all collucins into air or water Adequate drainage of project area Monitoring or air, water, fish, and vegetation Vector control in project area Sale design of roadways Driver education and keense control Demonstration of sale agricultural methods

C. Work Force Factors

Work accidents Chemical and physical bazards Exposure to local diseases Nutritional status

Responsibility

Central Planning Ministry of Health Ministry of Labor

Implementing entities

Project Authinity Health and Sanitation Agency Industrial Hygiene Agency Contractors' Medical Units

Preventive measures

Medical, industrial hygiene and salety inganization lixfustrial hygiene assessment or risks

Engineering design to prevent job bazards In-plant ventilation control Medical examination or work rectints Strict medical selection and preparation or overseas statt and dependents Bulagic monitoring of workmen exposed to chemical bazards Work satety training Treatment of communicable diseases Inniumzations Vector control at work site Supplementary feeding as indicated

D. Areawide Factors

Introduction of disease vectors Infection of existing vectors Increased propagation of vectors

Responsibility

Central Planning Ministry of Flealth Ministry of Agriculture

Implementing entities

Project Authority Health and Sanitation Agency

Preventive measures

Organization of biologic control services fentomologists, malacologists, field control units, operational manuals, etc.)

Preliminary survey of project area for existing vectors of disease

Preliminary clinical survey of population in project area for vector-borne diseases

Continuous biologic surveillance of project area for introduction or vectors. Treatment of active and carrier cases of vector-borne diseases. Spraying of aircraft and vehicles arriving from areas where vector-borne disease.

is endemic Specific preventive measures for the most important vector-burne diseases:

Malaria (37)

- identify, map and number all human habitations in project area
- · periodically spray habitation walls with residual insecticide
- eliminate or spray mosquito breeding areas
- design irrigation systems and reservoirs for fluctuating water levels to discourage mosquito breeding
- prepare banks of reservoir by removing vegetation
- · utilize predatory fish against mosquito larvae where reasible
- avoid open dumps; incinerate or bury solid wastes.
- utilize antimalarial drugs as indicated.

Onchocerciasis (18)

- identity Simulium breeding foci
- treat breeding streams with larvicide it leasible
- · aerial spraying with insects ide where indeated
- screen local residents and new arrivals for infection.
- treat active cases (with caution).

Schistosomasis (12:39:40-41)

- reputtive existing streng species provide project seems because
- design canals to discourage snail breaching (sharply sloping sides, high svater velocity, etc.)
- utilize piping for impation where trasible
- · alternate ingation and diving or fields where teasible
- provide adequate dramage from angated areas.
- prepare reservent sites berore filling.
- control vegetation growth along accessible shorehoes.
- control access to ponds and reservoirs where trasible.
- · provide piped water to reduce visits to the lake
- · provide sanitary facilities in lakeside villages
- · maintain Constant surveillance for evidence of souls
- periodically introduce molkistic ides into intested systems.
- screen kical residents and new anivals for intection
- treat detected cases

E. Health Care Services

Need for base line health data Services on project site Community services

Responsibility

Central Planning Ministry of Health

Implementing entities

Local Government Project Authority Contractors

Preventive and other Measures

The task of the health planner begins with the earliest conception of the development project. In order to determine the health needs of the project, a systematic assessment of the existing health situation in the project area is essential, with special emphasis on the acquisition of base line data on communicable diseases and the potential for contanunation. A standard method for conducting such a health survey has been outlined by the World Health Organization 142.

Health services on the project site are designed primarily to insure the prevention and control of communicable disease, and to provide medical care tor those injuries and illnesses that may arise out of work on the project. These requirements should be met without burdening whatever existing health services there may be in the area.

Project health services may be organized as tollows. Therapeutic services

Comprehensive health care Hospitalization Ambulatory care

Preventive services

1

Occupational health and safety finnumizations Maternal and child health

5

3

Ĵ.

B28

÷

Environmental services Vector control Sanitation Safe water

A modest ten bed hospital of 6,000 square feet is shown in the sketch (Figure V 2) on page 66. This unit was planned to serve the needs of a development project in West Africa (43). It is of modular design and was prefabricated to allow for rapid erection at the work site at the very beginning of the project. Complete medical care was available for the treatment of work injuries and acute illnesses during the critical early days of project construction. An air-conditioned structure of this type can be provided for approximately \$25 per square toot. It may serve as the intensive medical care unit. One or more simole satellite units at the work site may be required for first aid treatment of jub injuries. Other satellite facilities for the care of ambulatory patients may be established nearer the housing areas. The cost of operation depends largely upon factors such as the number of persons to be cared for, the availability of local versus expatriate professional staff, the local availability of drugs and supplies, and the accessibility of referral centers.

The provision of community health services may become the responsibility of the Project Authority, at least temporarily, if government or private services are not established, it is highly desirable that what is done in this respect is consonant with the aims of national health planning in the country. There is a pronounced tendency to "spin off" the responsibility for nonindustrial health services from development projects to community organizations or to government as the project matures (44).

F. Proposed Administrative Structure for Implementation

Responsibility

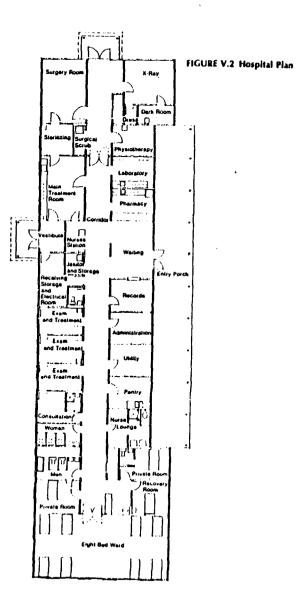
Regulations

Funding

The responsibility for attention to health factors on a development project is often shared by the Project Authority and the Ministry of Health. Under these circumstances, the Project Authority may assign a portion of its task to construction contractors under the terms of a master agreement. The Authority may also operate a separate health unit, perhaps with personnel posted to it from the Ministry of Health, which is likely to serve as the main technical resource on health matters. Depending upon project requirements, control teams may be organized for health survey work, environmental sanitation, vector control, and for other special measures deemed necessary. Provisions should also be made for the staffing and operation of hospitals, clinics or dispensaries that may be established.

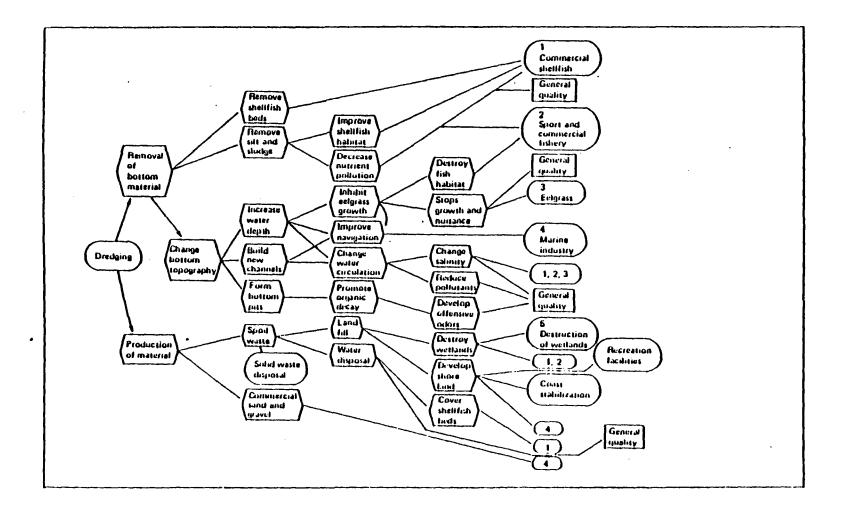
Various sanitary regulations are desirable for many development projects. These spell out specific responsibilities for each of the several entities that may be engaged in the project, such as government agencies, contractors and the Project Authority.

Adequate lunding of provisions to carry out health measures is an essential part of project planning, since even the most basic and indispensable health conservation activities cannot be carried out in the absence of fiscal provisions.



Source: World Bank.

Environmental Health and Human Ecologic Considerations in Economic Development Projects. World Bank: Washington, 1974, updated 1983.



(N.B. For Coastal Zone EIA, USA application)

Source: Sorensen, J.C.; A Framework for Identification and Control of Resource Degradation and Conflict in the Multiple Use of the Coastal Zone; Department of Landscape Architecture, College of Environmental Design, University of California, Berkeley, USA, 1971.

.

ŧ,

5

ATTACHMENT 7: EXAMPLE OF VERBAL RATING SYSTEM

Rati	ng Assignment System for Evaluation Matrix:
+5	Major long term, extensive benefit (highest possible rating).
+4	Major benefit, but characterized as either short term or of limited extent.
+3	Significant benefit; either long term covering a limited area, or short term covering an extensive area.
+2	Minor benefit, but of a long term or extensive nature.
+1	Minor benefit over a limited area.
0	No impact.
-1	Minor adverse effects over a limited area.
-2	Minor adverse effects, but of a long term or extensive nature.
-3	Significant adverse effects; either long term covering a limited area, or short term covering an extensive area.
-4	Major adverse effects but characterized as either short term or of limited extent.
-5	Major long term, extensive adverse effects (lowest possible rating).

Source: Environmental Impact Statement for the Construction of a Waste Water Treatment Plant for Jackson, USA.

в31

В

6.3

ATTACHMENT 8: CHECKLIST OF ENVIRONMENTAL COMPONENTS

PHYSICAL CONPONENT

Water Quality Category

Water Quality Standards Non-Point Source Problems Constraints by Water Quality Problems

Air Quality Category

Conformence with Air Quality Standards Extent of Environmental Degradation Adverse Impacts on Flora Air Quality Problems Attributable to Human Activity

Sound Quality Category

Critical Sound Levels Temporal Distribution of Sound Problems Institutional Mitigation Measures

Visual Quality Category

Scale Variety Naturalness Human Usaga

Land Quality Category

Land Use Land Degradation Land Use Regulations

Geological Resources Category

Processes and Formations Fossil Beds Uniqueness Educational and Scientific Value Legal and Administrative Protection

ECOLOGICAL COMPONENT

Biological Resources Category

Aquatic Flora Trees Grasses and Shrubs Aquatic Animals Terrestrial Animals Endangered and Threatened Species Unique Biota Educational and Scientific Value Legal and Administrative Protection

Ecological Systems Category

Ecosystem Type Ecosystem Quality Uniqueness Educational and Scientific Value Legal and Administrative Protection

Wetland Areas Category

Wetland Areas Water Quality Productivity Uniqueness Educational and Scientific Value Lugal and Administrative Protection

Wilderness, Primitive and Natural Areas Category

Size Significant Topographic Features Significant Water Features Educational and Scientific Value

CULTURAL COMPONENT

Historical and Archaeological Resources Category

Sights Level of Investigation Educational Value Symbolic Land Features Extent Used by Public Protection of Significant Alabam

RECREATIONAL COMPONENT

Streams and Stream Systems Category

Amount of Significant Land/Water Features Degree of Flow Regularity Type of Flow Stream Usa for Recreation

Shores Category

Availability for Recreation Susceptibility to Adverse Impacts Physical Acceptability Projected Shoreline Use Development Controls

Lakes and Reservoirs Category

Number of Lakes Area of Lakes Water Quality Productivity Uniqueness Recreation Legal and Administrative Protection

Open Snace and Greenbelts Category

Sufficiency of Open Space Diversity of Land Uses Classified as Open Space Extent to which Open Space Can be and Is being Used Diversity of Public Use Facilities Available Extent of Development Controls in Area

Source: Duke, K.M. et al., Battelle Columbus Laboratories.

1

3

CHECKLIST OF ENVIRONMENTAL FACTORS ATTACHMENT 9:

ð

G6 : COMPONENTS AND SUBCOMPONENTS OF THE ENVIRONMENT PHYSICAL SOCIAL 1 Ceology 8. Services

- 1.1 Unique Features 1.2 Mineral Resources
- 1.1 Slope Stability/Rockfall 1 4
- Depth to Impermeable Lavers Subsidence 15
- 1.6 Consolidation
- Weathering/Chemical Release 17
- 1.8 Tectonic Activity/Vulcanism

2. Soils

- 2.1 Slope Stability
- 2.2 Foundation Support
- 2.1 Shrink-Swell
- 2.4 Frost Susceptibility
- 2.5 Liquelaction
- 2.6 Erodibility
- 2.7 Permeability

- 3. Special Land Features
- 3.1 Senitary Landfill
- 3.2 Weilands 3.3 Coastal Zones/Shorelines
- 3.4 Mine Dumps/Spoil Areas
- 3.5 Prime Agricultural Land

4. Water

- 4 E. Hydrologic Balance Ground Water 4.2
- a 3 Ground Water Flow Direction
- Depth to Water Table 4.4
- 4 5 Drainage/Channel Form
- Sedimentation 4.6
- Impoundment Leakage and . 7
- Slope Failure
- 4.8 Flooding 4.9 Water Quality

S. Biota

- 5.1 Plant and Animal Species
- 5.2 Vegetative Community
- 5.3 Diversity
- 5.4 Productivity
- 5.5 Nutrient Cycling

6. Climate and Air

- 6.1 Macro-Climate Hazards
- 6.2 Forest and Range Fires
- 6.3 Heat Balance
- 6.4 Wind Alteration 6.5 Humidity and Precipitation
- 6.6 Generation and Dispersion
- of Contaminants
- 6.7 Shadow Effects

7. Energy

- 11 there Kenningmaning
- 3.2 Conservation Measures
- 7.3 Environmental Significance

8.1 Education Facilities 1.2 Employment 1.3 Commercial Facilities 8.4 Health Care/Social Services . S. Liquid Waste Disposal 8.6 Solid Waste Disposal 8.7 Water Supply 8.8 Storm Water Drainage 8.9 Palice 0.10 Fire 8.11 Recreation 8.12 Transportation 8.13 Cultural Facilities

9. Safety

- 9.1 Structures
- 9.2 Materials
- 9.3 Sile Hezerds
- **Circulation Conflicts** . .
- 9.5 Road Safety and Design
- 9.4 Junizing Radiation

10 Physiological Well-Being

- 10.1 Noise
- 10.2 Vibration
- 10) Odor
- 10 . Light
- 10.5 Temperature
- 10 6 Disease

11. Sense of Community

- 11.1 Community and Organization
- 11.2 Homogeneity and Diversity
- 11.3 Community Stability and **Physical Characteristics**

12. Psychological Well-Being

- 12.1 Physical Threat
- 12.2 Crowding 12.3 Nuisance

13. Visual Quality

- 13.1 Visual Content 13.2 Area and Structure Coherence
- 13.3 Apparent Access

14. Historic and Cultural Resources

- 14.1 Historic Structures
- 14.2 Archaeological Sites and Structures

æ.

INPACT SCALE Desirable

٨

.....

Effects which are clearly beneficial are generated, (For some subcomponents, this level of impact is generally unlikely to occur.)

Acceptable

Based upon all available information, there is a low likelihood that an environmental problem will occur if the project is implemented as planned.

Questionable or Uncertain

Based upon available information, there is a small likelihood that an environmental problem may occur. but its severity is such that discretion is permitted. Mitigative action can reduce or alleviate the potential problem if implemented. (Implementation of mitigative action, if verified, would suggest that an A rating may be given.)

С Undesirable

Baned upon available information, there is a high likelihood that an environmental problem will occur if the project is implemented as proposed. (That is, no mitigative action is proposed, or none is possible.)

C-Information indicates that the project will violate a SUD standard or that of another Federal, state, or local agency. (For some subcomponents, no generally accepted standards have been developed.)

SUBCOMPONENT - WETLANDS

- ** The project will not encroach upon existing wetland in any way.
- . The project may encroach upon an existing wetland but measures can be taken to reduce or eliminate any potential adverse impacts.
- 8 The project will encroach upon an existing wetland. Mitigative techniques may reduce adverse impacts.
- С The project will encroach upon an existing wetland.
- c-The project does not comply with state or local regulations governing wat Landa.

USE OF VERBAL SCALES OF IMPACT SIGNIFICANCE

ω

ίu

- · ..

.

Normal Clearance									
EIS									
Subcomponent	Impact	A+	Scale	e of im	pact	c-	?	Additional Information Required	Higher Le Tests Performed
be listed here	Material would be listed here						•	through information and procedures from Initial Screening Test	of Impact a result of Higher Leve Tests

(N.B. for USA application)

Source: Planning Environment International. Interim Guide for Environmental Assessment. Department of Housing and Urban Development. USA, 1975.

œr.

2

ATTACHMENT 10: CRITERIA FOR ASSESSING SIGNIFICANCE

	LIST OF CONSIDERATIONS FOR EVALUATING SIGNIFICANCE
1.	Impacts that may be both beneficial and adverse. A significant effect exists even if the Federal agency believes that on balance the effect will be beneficial.
2.	The degree to which the proposed action affects public health or safety.
3.	Unique characteristics of the geographic area, such as proximity to historic or cultural resources, park lands, prime farmlands, wetlands, wild and scenic rivers, or ecologically critical areas.
4.	The degree to which the effects on the quality of the human environment are likely to be highly controversial.
5.	The degree to which the possible effects on the human environment are highly uncertain or involve unique or unknown risks.
6.	The degree to which the action may establish a precedent for future actions with significant effects or represents a decision in principle about a future consideration.
7.	Whether the action is related to other actions with individually insignificant, but cumulatively significant impacts. Significance exists if it is reasonable to anticipate a cumulatively significant impact on the environ- ment. Significance cannot be avoided by terming an action temporary or by breaking it down into small component parts.
8.	The degree to which the action may adversely affect districts, sites, highways, structures, or objects listed in or eligible for listing in the National Register of Historic Places or may cause loss or destruction of significant scientific, cultural, or historical resources.
9.	The degree to which the action may adversely affect an endangered or threatened species or its habitat that has been endangered or threatened species or its habitat that has been determined to be critical under the Endangered Species Act of 1973.
10.	Whether the action threatens a violation of Federal, State or local law or requirements imposed for the protection of the environment (40 CFR 1508.27)

(N.B. for USA application)

4)

4

Source: Department of Agriculture, Forest Service. The NEPA Process Handbook Draft. FSH 1909.15. USA, 1980.

ATTACHMENT 11: ORGANISATION OF INFORMATION SHOWING IMPACTS OF DIFFERENT USERS

Group 3: Users of facilities

Sub group users of: -	Fifect	Units	Muditled Illus	Mudified Green	District Council Monte	De Aliainum	Comments
8. Town/Contre Shappers Digt/Sc/Market St. (118/000 164)(00) shappers per week)	Reduction of vehicle/pedestrian conflict	Verbal description of effect	Reduces and diverts traffic sufficient to allow pedestriantsation	As mudified blue	As mudified Blue	Existing pedentrian/sehicle conflict with Increase with traffic growth	Hased on updated County Council 1967 Shopping Study aniended in 1975 Structure Mar
Community Centre (1) Civic Theatre, (Used by average of 4ht people cach week in 1977)	Change in Iraffic noise in nucleorium	ав (A) г ^{IO}	Sull(A)L ₁₆ reduction	JdB(A)L _{is} reduction	Jdll(A)L., reduction	To maintain current noise level will require extensive sound providing and air conditioning	Northe tions are mainly in peak traffic periods and significant mainly at weekends
(ii) Public Litwary, (Used by average of 1,200 people each week in 1978)	Change in traffic noise in reading room	dB (A) L10	3dB(A)L ₁₀ reduction	JdH(A)L ₁₀ reductions	3dB(A)L , reduction	Existing poise will increase with traffic growth	
(iii) Day Care Centre (Used by accraye of (40) (dd age penviniers and heljiers each week in 1978)	Effect on access for the elderly	Change in traffic flow	35-40°, reduction la traffic	35-40% reduction in Itallic	35-40% reductions la traffic	lucrease in traffic	Average age of mendicus 74 years
c. Warren Street shops	Convenience of customers	Verbal description	No facilities on new route	As modified Hug	As associated Diac	No cliect	
d. Histon Cirlf Club (383 members in 1977)	Reductions of amenity due to land take	Verbal description	No elícit	Reduced to 17 bases. Substantial reducing and construction could restave is to 18 bases but would require closure for 2 growing seasons	Remains at 18 builes but edge of course adjacent to 12th hole is taken	No elleci	
s. Sading Club (106 menitiers in 1977)	Reduction in amenity (visual intrusion, sailing conditions, etc.)	Verbal description	7-6m embackment and river bridge effectively prevents sailing on fast 20thn of course	8-Sin cinbankaicht and river bridge effectively prevents sailing on fast 100m of course	7m embankment and river bridge out salling course approx. in half	No effect	Few sailing clubs in the area. Recently built club house supported by Sports Council
f. Hornin Hand (216 menders in 1978)	Severance	Verbal description	2 for juns south of town severed	As moduliest blue	As mudified like	No effect	
 North Waston Granbological Society (\$7 astrobus in 1977) 	Loss of abandoned gravel pits	Verbal description	Gravel pirv parily filled. Provinity of new road will distorb birds	As modified Dise	Eastern part of gravel pits filled. Proximity of new road will disturb birds	No cliect	
A. Barchester Fishing Chib (#5 members in 1976)	Eriss of fishing rights in gravel pits	Verbal description	Gravel pus partly filled preventing fishing	As modified Blue	Eastern part of gravel pits filled leaving entry a quarter of original area for fishing	Nu cilicui	
– Low Road Alcihodist Chajet (Average congregation 33)	a Nune increase	dB(A)L10	SIRA)I.,, increase	JJB(A)L to increase	9JB(A)I. 18 increase	No effect	These increases are less apparent on Sundays
	b. Visual obstruction	Verbal description	fan eachaskisent Day fean chuich	As modified Blue	Bur embankment 25m from church		
	c Severance from main part of town	Verbal scale	Slight severance .	Slight severance	Alisticiate severance	No effect	I and take effects appear in Group 2: Compensation in Group 6

(N.B. For Highway EIA, UK application)

Source: Department of Transport; Trunk Road Proposals - A Comprehensive Framework for Appsaisal@ The Standing Committee on Trunk Road Assessment (the Leitch Committee), UK, HMSO 1979

REFERENCES

3)

C)

- World Health Organisation; Environmental Management for Vector Control: 3rd Report of the WHO Expert Committee. Geneva: WHO, 1980. WHO Technical Report Series No. 649.
- 2. United Nations Environmental Programme; Guidelines for Assessing Industrial Impact and Environmental Criteria for the Siting of Industry. UNEP - Industry and Environment Guidelines Series, Volume 1, Paris, UNEP, 1980.
- 3. World Bank; Environmental Health and Human Ecological Considerations in Economic Development Projects. World Bank: Washington, 1974, updated 1983.
 - 4. Leopold, L.B., Clarke, F.E., Hanshaw, B.B. and Balsley, J.R.; A Procedure for Evaluating Environmental Impact. Geological Survey Circular 645, Washington, 1971.
 - 5. Sorensen, J.C.; A Framework for Identification and Control of Resource Degradation and Conflict in the Multiple Use of the Coastal Zone. University of California, Berkeley, Dept. of Landscape Architecture, M.S. Thesis, University of California Press, 1971.
 - 6. Environmental Impact Statement: Construction of a Wastewater Treatment Plant. Jackson, Ohio, USA.
 - 7. Dee, N., Baker, J.K., Drobny, N.L., Duke, K.M., Whitman, I. and Fahringer, D.C.; An Environmental Evaluation System for Water Resources Planning, <u>Water Resources Research</u>, 9(3), pp. 523-35; USA, 1973.
 - 8. Duke, K.M., Dee, N., Fahringer, D.C., Maiden, B.G., Moody, C.W., Pomeroy, S.E. and Watkins, G.A.; Environmental Quality Assessment in Multi-Objective Planning. Battelle- Columbus Laboratories, Ohio, PB 279 219; USA, 1977.
 - 9. Institute of Ecology; Optimum Pathway Matrix Analysis Approach to the Environmental Decision Making Process. Athens, Georgia: University of Georgia Institute of Ecology; USA, 1971.

and

Odum, E.P., Zieman, J.C., Shugart, H.H., Ike, A. and Champlin, J.R.; Totality Indices for Evaluating Environmental Impact: A Test Case-Relative Impact of Highway Alternatives. <u>In</u> Blissett, M. (ed.), Environmental Impact Assessment, Austin, Texas; Lyndon B. Johnson School of Public Affairs, University of Texas at Austin, pp. 153-8; USA, 1975.

- 10. Solomon, R.C., Colbert, B.K., Hansen, W.J., Richardson, S.E., Canter, L. and Vlachos, E.C.; Water Resources Assessment Methodology (WRAM) - Impact Assessment and Alternative Evaluation, Technical Report No. Y-77-1. US Army Corps of Engineers; USA, 1977.
- 11. Sondheim, M.W.; A Comprehensive Methodology for Assessing Environmental Impact. Journal of Environmental Management (6), 27-42; USA, 1978.
- 12. Ross, H.R.; The Numeric Weighting of Environmental Interactions, Lands Directorate, Environment Canada. <u>Occasional Paper No. 10;</u> Canada, 1976.

Q:

ď,

÷.

- 13. Hyde, L.W.; Environmental Impact Assessments by Use of Matrix Diagram. Alabama Development Office, PB 235-221; USA, 1974.
- Department of the Interior, Bureau of Land Management; Proposed Guidance for National Environmental Policy Act (NEPA): Implementing Procedures. Federal Register <u>45</u>(55) 17782-17830, 1980. USA, 1980.
- 15. Planning Environment International; Interim Guide for Environmental Assessment. Department of Housing and Urban Development. USA, 1975.
- 16. Federal Assessment Review Office; Revised Guide to the Federal Environmental Assessment and Review Process. Environment Canada, 1979.
- 17. Ministere de l'Environnement et du Cadre de Vie; L'Impact sur l'Environnement d'Une Decharge Controlee - Guide Methodologique. Direction de la Prevention des Pollutions et Nuisances Service des Problems de Dechets, France, 1979.
- 18. Department of Agriculture, Forest Service; The NEPA Process Handbook Draft. FSH 1909.15. USA, 1980.
- 19. Clark, B.D. et al; A Manual for the Assessment of Major Development Proposals. UK Department of Environment; UK 1976. (Draft revised report, 1980).
- 20. Department of Transport, Trunk Road Proposals; A Comprehensive Framework for Appraisal. The Standing Committee on Trunk Road Assessment (The Leitch Committee); UK, 1979.
- 21. Environmental Resources Ltd.; Studies on Methodologies, Scoping and Guidelines, Volume 4, Methodologies. Prepared for the Ministerie van Volksgezondheid en Milieuhygiene and the Ministerie van Cultuur, Recreatie en Maatschappelijk Werk, Netherlands, 1981.
- 22. Clark, G., Bissett, R., Wathern, P.; Environmental Impact Assessment: A Bibliography with Abstracts. New York, Bowher, USA, 1980.

- 23. Susskind, Prof. L.; A Preliminary Review of Techniques for Implementing the Multi-Objective Planning Process of the Corps. of Engineers, for the Environmental Resources Division of the Corps. of Engineers' Waterways Experiment Station, Mississippi, Massachusetts Institute of Technology. USA, 1979.
- 24. Siu Kee Jo.; A Critical Analysis of Environmental Impact Assessment Methodologies, (MSc. Thesis). CE. 1975.
- 25. Dickert, T. and Dominy K.; Environmental Impact Assessment: Guidelines and Commentary. UC Berkeley, USA, 1974.

R)

Č)

- 26. Canter, L.; Environmental Impact Assessment. McGraw Hill, USA, 1977.
- 27. Warner, M.L. and Preston, E.H.; A Review of Environmental Impact Assessment Methodologies. Report prepared by Battelle-Columbus (EPA), USA, 1973.
- 28. Bissett, R.; (Project Appraisal for Development Control, University of Aberdeen) A Critical Survey of Methods for Environmental Impact Assessment. UK, 1980.
- 29. US Army Corps. of Engineers; Environmental Considerations Technique Review. Circular No. 1105-2-102, USA, 1980.
- 30. Hobbs, B.F., Voelker, A.H., Oak Ridge National Laboratory; Analytical Multi-Objective Decision Making Techniques and Power Plant Siting: A Survey and Critique. Department of Urban Studies and Planning, USA, 1977.
- 31. Smith, M.A.; Field Test of an Environmental Impact Assessment Methodology. Environmental Resources Centre, Georgia Institute of Technology, USA, 1974.
- 32. Lee, N. and Wood, C.; Methods of Environmental Impact Assessment for Use in Project Appraisal and Physical Planning, Occasional Paper No. 7. Department of Town and Country Planning, University of Manchester, UK, 1980.
- 33. Jain, R.K., Urban L.V. and Stacey, G.S.; Environmental Impact Analysis. Van Nostrand Reinhold Company, New York, 1977.